

#### MEETING NOTICE AND AGENDA BELOIT LANDMARKS COMMISSION Tuesday, June 16, 2015, 7:00 PM The Forum, 100 State Street

- 1. <u>Roll Call</u>
- 2. Minutes of the April 21, 2015 Meeting
- 3. <u>Public Comments</u>
- <u>St. Paul's Church Certificate of Appropriateness</u> COA-2015-16 Review and consideration of a Certificate of Appropriateness to add storage shed behind church structure at 212 W. Grand Avenue.
- 5. <u>Robert LaFleur and Patricia Zody Certificate of Appropriateness</u> COA-2015-17 Review and consideration of a Certificate of Appropriateness to replace decorative scallops above front porch of residential structure located at 709 Harrison Avenue.
- <u>Patrick Gathof Certificate of Appropriateness</u> COA-2015-21 Review and consideration of a Certificate of Appropriateness to demolish a garage at a residential property located at 633 Church Street.
- 7. Report on Staff-Approved Certificates of Appropriateness & Activities Since Last Meeting
- 8. <u>Committee Reports</u>
  - A. Education & Outreach Committee
  - B. Grant Writing Committee
  - C. Site Visit Committee
- 9. Adjournment

If you are unable to attend this meeting, notify the Planning Office at 364-6700 <u>no later than 4:00 PM</u> the day before the meeting.

Approved: Alex Morganroth, Planner June 3, 2015

\*\* Please note that upon reasonable notice, at least 24 hours in advance, efforts will be made to accommodate the needs of disabled individuals through appropriate aids and services. For additional information or to request this service, please contact the City Clerk's Office at 364-6680, 100 State Street, Beloit, WI 53511.



#### MEETING MINUTES BELOIT LANDMARKS COMMISSION Tuesday, April 21, 2015, 7:00 PM The Forum, 100 State Street

#### 1. <u>Roll Call</u>

Chairperson Blazer called the meeting to order at 7:04pm. Commissioners Blazer, Johnson, Joyce, Truesdale, and Kaye were present. Commissioners Vollmer, Haynes, and Vater were absent.

#### 2. Minutes of the February 17, 2015 Meeting

Commissioner Johnson moved to approve the Minutes. Commissioner Joyce seconded the motion. The motion passed unanimously (5-0).

#### 3. <u>Public Comments:</u>

Rick McGrath (1747 Sherwood Drive SW) commented on the Certificate of Appropriateness for the proposed demolition of 422 Bluff and 310 Euclid. He stated that he believes the house at 422 Bluff is too far gone. However, he believes that there might be a way to save the house on Euclid. He understands that it is not currently habitable, but suggested perhaps finding a way to turn the house so that it faces Bluff, which he knows can be quite pricey. Mr. McGrath stated that he did not understand the rush to demolish the house as once it is gone, there are no options. He suggested that it be boarded up and mothballed until more research has been done on how to save the house. Mr. McGrath referenced the April 16<sup>th</sup> edition of the Janesville Gazette, stating that the City of Janesville was able to move a historic home across the street so, it is a possible, although expensive, task. He asked the commission to wait and consider different options for the house at 310 Euclid, mentioning that once it is torn down, there will be an empty, vacant lot. Mr. McGrath also noted that if someone does purchase the land in the future, the house that would be built on that lot would not be keeping with the times.

#### 4. <u>Dennis Keeney – Certificate of Appropriateness</u>

COA-2015-04 Review and consideration of a Certificate of Appropriateness to replace windows in the residential structure located at 817 Bluff Street.

Director of Planning & Building Services Drew Pennington read the staff report and recommendations. He also provided pictures of the windows to be replaced.

Mr. Keeney was present at the meeting. He stated that removing the aluminum storm windows should be more appropriate. He also continued to explain the issues he had experienced in the past with squirrels chewing the wood windows.

Commissioner Johnson inquired as to whether or not the applicant had researched repairing the windows instead of replacing them. Mr. Keeney explained that the windows had sustained too

much damage and were not repairable. He also explained that the house originally had stucco wood siding which provided bees with a place to live. Mr. Keeney stated that the wood windows would be more expensive than the vinyl.

Commissioner Johnson asked if the applicant has considered how the house will look with the new windows. Mr. Keeney stated that the windows will look the same, that the only difference would be that the aluminum would not be there. The vinyl that would be replacing the aluminum is also designed to look like wood and to match the surrounding wood.

Commissioner Kaye asked whether there are other windows that will also need to be replaced. Mr. Keeney explained that due to lack of funds, he can only afford to do a few at a time. He also mentioned that the contractor had mentioned the possibility of being able to save a few of the windows upstairs.

Chairperson Blazer asked for clarification on the "like-style" condition in the staff report. He asked if the condition required the upper sash to have the four pane pattern.

Mr. Pennington stated that it would be ideal to have the four pane pattern; however, the applicant is not proposing that same style. Mr. Keeney added that the four pane pattern appeared to have been added after the fact to give the windows an older appearance.

Commissioner Joyce made a motion to approve the COA as recommended in the staff report. Commissioner Kaye seconded the motion. The motion passed unanimously (5-0).

#### 5. <u>Richard LaGrant – Certificate of Appropriateness</u>

COA-2015-07 Review and consideration of a Certificate of Appropriateness to close two window openings and to replace windows in the residential structure located at 249 Roosevelt Avenue.

Mr. Pennington read the staff report and recommendation. He also provided additional pictures of the property.

Commissioner Joyce asked for clarification on which windows the applicant wanted to replace in his home. Mr. Pennington and other Commission members explained to Commissioner Joyce which windows were being replaced.

Commissioner Johnson stated that she was glad to see the house being returned to a single family home and that it will be a real asset to the neighborhood.

Commissioner Truesdale inquired into the cost of the house. It was unknown at the time.

Commissioner Blazer mentioned that during his site visit, he noticed a window in the front of the house with an arch over it in the gables. He stated that from the inside, it really is not an arched window. However, the applicant assured Mr. Blazer that the window would look the same.

Commissioner Joyce made a motion to approve the COA as recommended in the staff report. Commissioner Kaye seconded the motion. The motion passed unanimously (5-0).

#### 6. <u>Julie Christensen, Community Development Director – Certificate of Appropriateness</u>

COA-2015-09 Review and consideration of a Certificate of Appropriateness to demolish the structures located at 422 Bluff Street.

Mr. Pennington read the staff report and recommendation.

Ms. Christensen explained the bidding process. She stated that it was necessary to open the bid process twice as the first time there were no bids. The second time, they only obtained two bids. She also explained how the move would be paid for, partially out of HOME funds and CDBG funds, as well.

Ms. Christensen also explained that there was not anything that could be changed to scale back the price of remodeling the home at 310 Euclid. She agreed with Mr. McGrath, stating that the house at 422 Bluff is no longer structurally sound due to neglect from the homeowner. The limestone structure is compromised at 422 Bluff, however; that is not the case for 310 Euclid. The issue with 310 Euclid is funding.

Ms. Christensen expounded on the approval process for this Certificate of Appropriateness. She stated that this motion will still be going to City Council for a final decision as the lot is City property but the City Manager wanted the Landmarks Commission to be in agreement with the decision. She also addressed a past inquiry as to why excess HOME funds could not be used in future years. According to the regulations, there is a limit on the amount of loans they will allot for each individual property.

Commissioner Joyce asked why 310 Euclid could not stay where it is presently located if the house at 422 Bluff were torn down. Ms. Christensen explained that there would still be a hole in the Bluff Street District and that the house is very close to the neighbor's property.

Commissioner Kaye inquired into the cost of repairing 310 Euclid. Ms. Christensen explained that if the house were to remain in place, it would need to be rebid. She also mentioned that the bid that was submitted included the price of a garage. Ms. Christensen suggested that, if the house were to remain on site, the City look into installing a picket fence so that it would be more fitting with the area. In this way, a future homeowner would be less likely to install an inappropriate fence.

Commissioner Kaye asked Ms. Christensen about a brick house located across the street from the house at 310 Euclid. Mrs. Christensen stated that that particular house was owned by a private citizen and not the City. Although, she did add that the City was working with the homeowner to donate it to the City. The house itself is in very good structural condition and should be able to be rehabilitated.

Commissioner Kaye followed up asking if there were a different house that might be less expensive to replace 422 Bluff and 310 Euclid (if it were torn down). Ms. Christensen stated that anything is possible but both the houses would need to be demolished in order for that to be in compliance with zoning.

Commissioner Johnson wanted to clarify that, according to the Historical Society in Madison, once a historical house is moved from its original location, it is no longer considered an historical home.

Commissioner Johnson asked Ms. Christensen if selling the property to a private citizen had been considered. Ms. Christensen explained that previous attempts at selling to a citizen have not been encouraging. She referenced 326 St. Lawrence (a house in considerably better condition than 310 Euclid) as an example. She stated that there were no offers for 326 St. Lawrence, and given the condition of 310 Euclid, it is unlikely anyone would want to do the work. Commissioner

Johnson explained that a private citizen would not be required to meet all of the regulations imposed by HOME funds like the City would be.

Commissioner Blazer wondered whether or not it would be possible to offer the house to be moved across the street to a city owned lot. Ms. Christensen explained that the house would have to be advertised through a public process, however; it would be better to leave it on the same lot instead of trying to move to a different lot.

Commissioner Joyce inquired as to how the Commission could save the house located at 310 Euclid and approve the demolition of 422 Bluff. Mr. Pennington explained that it is possible to amend the Certificate of Appropriateness to reflect that condition.

Commissioner Johnson stated she believes that the Commission's first and foremost responsibility is preservation. She stated that she thinks the City should board up both of the houses and not make a hasty decision regarding demolishing them.

Mr. Blazer explained that, per zoning regulations, both houses cannot be on the property. Ms. Christensen confirmed this and also further expounded on the major, multiple issues of 422 Bluff; concluding that it is not salvageable like 310 Euclid.

Commissioner Truesdale suggested that the Commission separate how to deal with each of the houses individually. Ms. Christensen suggested dividing the two houses on the Certificate of Appropriateness to be brought before council.

Commissioner Joyce made a motion to approve the COA, subject to the conditions recommended in the staff report and an explicit modification (condition) stating that only 422 Bluff Street may be demolished, and that 310 Euclid Avenue may not be demolished at this time. Commissioner Johnson seconded the motion. The motion carried unanimously (5-0).

#### 7. <u>Report on Staff-Approved Certificates of Appropriateness & Activities Since Last Meeting</u>

Mr. Pennington announced approval of the following: Roof replacement and storm window repair at 720 Bluff Street; Driveway replacement and gutter repair at 709 Harrison Avenue; Roof replacement at 916 Bluff Street; and A backyard chicken coop at 843 Bluff Street.

Mr. Pennington inquired into whether or not the Commission wanted to review the chicken coop applications for historic properties. The Commissioners agreed that chicken coops are eligible for staff approval.

Mr. Pennington also announced that a new Planner has been hired, and will be starting on April 29, 2015.

#### 8. <u>Committee Reports</u>

A. Education & Outreach Committee

The committee had nothing to report. Commissioner Johnson asked Mr. Pennington if there were any new home owners in the district. Mr. Pennington was not aware of any new home owners at the time of the meeting.

B. Grant Writing Committee

Commissioner Joyce explained that the Landmark Commission had received the grant from the State to do a Historic Survey of the City of Beloit. Beloit College will be providing an intern to assist. Commissioner Joyce explained that the intern would be exceptionally helpful with regards to working with GIS maps and researching history of the sites.

#### C. Site Visit Committee

Commissioner Truesdale informed that the committee had visited the four properties on the agenda.

Commissioner Johnson mentioned that she had been informed the Bartlett house would not be having student field trips due to the lack of funding from school districts.

Commissioner Truesdale asked if the Commission still maintained any authority or oversight over the chapel in the Oakwood cemetery. He explained that there was graffiti on both the brick and the wood. He also inquired into the house on the corner of the Willowbrook and Manchester. He asked whether or not the City would be demolishing it or if the survey would be inclusive of that house. He mentioned that there was a broken window. Mr. Pennington explained that the survey would be inclusive, that the house had been potentially flagged as historic, and that the house is actually in the public right of way.

#### 9. Adjournment

The meeting was adjourned at 8:00 PM.

## CITY OF BELOIT REPORT TO THE BELOIT LANDMARKS COMMISSION



Meeting Date: May 26, 2015	Agenda Item: 4	File Number: COA-2015-16
Applicant: Thieriesa Stott & Shirley Brunton	Owner: St. Paul's Episcopal	Location: 212 W Grand Avenue
Existing Zoning: PLI, Public Land or Institution	Existing Land Use: Church	Parcel Size: 1.606 Acres

#### **Request Overview/Background Information:**

Representatives of St. Paul's Episcopal Church have submitted an application for a Certificate of Appropriateness (COA) to add a new accessory structure to the historic property. The proposed structure is an 8 x 10 foot shed located behind the church and rectory buildings. The shed will be used for storage by Old Rectory Sales and Service, a church-affiliated service that uses the rectory building to resell donated home furnishings.

#### Consistency with the Historic Preservation Ordinance and Strategic Plan:

Consideration of this request is consistent with the intent and purpose of the Historic Preservation Ordinance. Consideration of this request supports City of Beloit Strategic Goal #5.

#### **Key Issues:**

- The applicant, on behalf of St. Paul's Episcopal Church, has proposed the installation of a shed in the rear of the church structure. The shed will be used to store furniture and household furnishings donated to the church to be resold by Old Rectory Sales and Service.
- The proposed 8 x 10 foot standalone shed will sit on the northwest corner of the asphalt parking lot out of sight from the road. The structure is prefabricated and consists of four wood exterior walls and barn-style roof with shingles. A copy of the manufacturer's pamphlet is attached and the entire pamphlet is available for review upon request.
- The proposed shed will adhere to the side yard setback regulation of three feet for accessory structures per Section 6.3.3(b)(1) of the Zoning Code.
- The Duratemp primed siding of the shed will be tan in color, with dark brown trim and red-brown shingles. Black, decorative hinges will be used for the double doors.
- The approximate cost of the structure and installation of the structure is \$1,515. The shed will be installed by Country Barns, a professional company specializing in on-site storage building assembly.
- The attached COA Checklist evaluates this application against the General Review Criteria included in Section 32.06(5) of the Historic Preservation Ordinance.
- Section 32.06(5) of the Historic Preservation Ordinance establishes Specific Review Criteria to be used in evaluating COA applications. The following criteria are relevant to this application.
  - (1) *Height*. The shed will be approximately 9 ½ feet tall and will not be visible from W. Grand Avenue. The height is significantly shorter than the church buildings.
  - (2) *Relationship of Building and Masses*: The small footprint of the shed does not diminish the architectural value of the other structures and is compatible with the historic landmarks on the property.
  - (3) Architectural Details: The proposed colors are similar to the colors of the principal structure and are compatible with the original character of this historic property. The wood siding, roof style, and double doors on the proposed shed are compatible with the original character of this historic property.
- The proposed project meets the standards of Section 32.06(6)(b) of the Historic Preservation Ordinance.

#### Sustainability:

- Reduce dependence upon fossil fuels N/A
- Reduce dependence on chemicals and other manufacturing substances that accumulate in nature N/A
- Reduce dependence on activities that harm life sustaining eco-systems N/A
- Meet the hierarchy of present and future human needs fairly and efficiently N/A

#### Staff Recommendation:

The Planning & Building Services Division recommends *approval* of a Certificate of Appropriateness to add a new

accessory structure at St. Paul's Episcopal Church at 212 W. Grand Avenue, based on the standards and criteria contained in the Historic Preservation Ordinance and subject to the following conditions:

- 1. Approval is only granted for a shed with the colors and physical characteristics detailed in the estimate from Country Barns.
- 2. A Building Permit is required prior to starting work on this project.
- 3. The shed must meet all standards regulating accessory structures set forth in 6.3.3(b)(1) of the Zoning Code, including a minimum interior setback of three feet.
- If any handicap accessible parking spaces in the back parking lot are removed due to placement of the shed, new spaces must be designated to ensure compliance with ADA accessible parking regulations.
- 5. The project must be completed by May 26<sup>th</sup>, 2016.
- Any changes or additions to this Certificate of Appropriateness must be reviewed and approved by staff prior to the start of any work. Work done without prior approval will be subject to the issuance of correction orders or citations.

#### Fiscal Note/Budget Impact: N/A

Attachments: Application, Cost Estimate, Location Map, Intensive Survey Form, Estimates/Examples, COA Checklist

5/19 Landmartes Comm

### **CITY of BELOIT**

PLANNING AND BUILDING SERVICES DIVISION 100 State Street, Beloit, WI 53511 Phone: (608) 364-6700 Fax: (608) 364-6609 CERTIFICATE of APPROPRIATENESS APPL CAT 'ION COA-2015-16 (Please Type or Print) File Number: 1. Address of property: 3530050 2. Parcel #: 3. Owner of record: 8 Phone: [/ n Beloi Wes n 2 212 (Zip) (City) (Address) (State) AIDMOR 4. Applicant's Name: the Ľ 1678 AT1 (City) (Address) (State) - 4283 74 (Office Phone #) (Cell Phone #) (E-mail Address) 5. Present use of property: 6. The following action is requested: Approval of COA by Landmarks Commission (projects not listed below) □ Approval of COA by staff: (Check all that apply)

- ] Roof repair/replacement
  - ] Gutter repair/replacement with historically appropriate materials and in historically appropriate styles
  - ] Private sidewalk and driveway repair/replacement with historically appropriate materials in the same dimensions, placement and orientation
  - Installation of historic plaques (residential properties only)
- Chimney repair and tuckpointing according to the Secretary of the Interior standards and in historically appropriate color and design
- Installation of fences
- Storm window/storm door repair or replacement
- Installation of glass blocks in basement window openings

Please continue to #7 (Over)

en

00.0

#### **CERTIFICATE of APPROPRIATENESS APPLICATION** (continued)

7. Description of Project: Describe each item of the project separately.

Project item: Include existing condition(s) when describing item. Also describe the proposed work, material(s) to be used, and the impact the item would have on existing historic or architectural features of the property. (Attach additional sheets if necessary.)

	Storage building fon Plote Rectory.
8.	Attachments:
	$[\times]$ Site Plan of the lot (Please indicate direction of north, dimensions, structures, etc.)
	[] Sketches, drawings, building and streetscape elevations, and/or annotated photos
	[] Exterior photos
	[] Specifications (materials) for the project
	[] Phased development plan for the project (if proposed in phases)
	[] Inspection report (required for demolition requests only)
	[] Cost estimates for all the proposed work
	Other (please explain):
9.	<b>Source of Funds:</b> Please indicate if funds for the project are being secured from any of the following sources:
	[ ] NHS [ ] City of Beloit [ ] SHSW [ ] Federal

#### NOTE:

The Beloit Landmarks Commission meets at 7:00 PM on the third Tuesday of the month. Meetings are held in The Forum of Beloit City Hall, 100 State Street. Applications must be filed with the Neighborhood Planning Division by the filing deadline date prior to the next Landmarks Commission meeting.

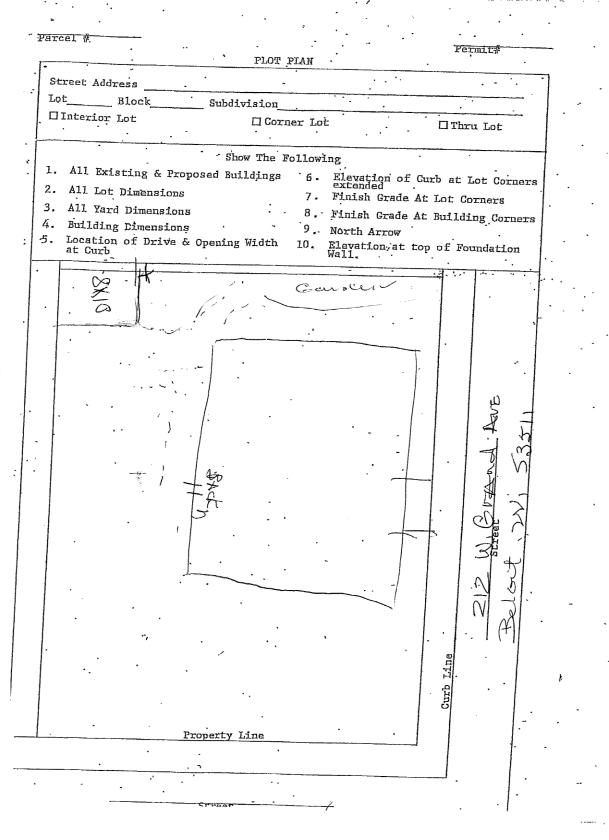
If you have questions or need assistance in completing this form, contact the City of Beloit Neighborhood Planning Division (364-6700).

	/		1	
(Signature of appli	cant) (Print	name)	(Date)	
·	* / \$25.00* if staff approv led to \$100.00 and \$50.00, resp			e of a COA.
Scheduled meeting	No la	.el5	S F	
Application accepte	d by:	monton D	Date:	
		V		
Planning Form No. 32	Established: November 1993	(Revised: Novembe	er, 2012)	Page 2 of 2 Pages

Building # Order Form Pauls Episcopul Church Customer Information Country Barns Name Bld. 3 The Salas 11220 W State Rd 81 Address antes Beloit WI 53511 City Belou State Mi Zip 5351 PH 608-879-3321 Simon Stell? Theresa Sales Person PH (108) 345-4381- 774-4283 Order Date Shed Size Estimated Delivery Date Econiny Style Sand Color Building Layout & Placement Trim Roof Senna **Base Price** 1465 Options Cost 50 Delivery Charge.....\$ Ŝ Ś Front \$ Special Instructions Š Š Sub Total.....\$ 1515 Sales Tax.....\$ Total \$ Deposit \$ Amount Due at Delivery \$\_\_\_\_\_ Shed Mover Needed \$20

I have chosen to purchase the building as described above and agree to pay the "Amount Due at Delivery" at the time the building is delivered to my property. The delivery process has been satisfactorily explained to me and I understand that Country Barns is not responsible for any damage that may result to my lawn or property during the delivery process. I also agree that if I fail to pay the "Amount Due at Delivery" without prior arrangement I am subject to whatever late payment penalties and interest Country Barns imposes upon me. **Storage Shed Location at 212 W Grand Ave** 





	toric Preserva	ation 1	Division Sta	te Histori	cal Soc	ciety of	Visco	nsin
CiCy, Village or Town:	County:		Surveyor:			Date:		
BELOIT	ROCK		Richard P. Hartung July, 198		1981	Grand		
Street Address:			Legal Description	on:		Acreage:		Grand,
212 West Grand Avenue						0.75	5	Wes
Guilent Mane & Use:			Current Owner:					st
St. Paul's Episcopal Ch	lurch		St. Paul's E Current Owner's	piscopal (	hurch			
			Current Owner's	Address:				
RO-94 Negative No.			Same		<u> </u>			
			Special Features	NOT VISLUT	e In Pho	tographs:	/	Nun
11 Facade Orient.		÷						Number 212
Original Name & Use:				nterior vis		Ø <sup>Yes</sup> C	) No	
2		Source	Previous Owners	Dates	Uses		Source	Town
St. Paul's Episcopal Ch Dates of Construction /Alteration	urch	Source		·			ļ	1 1
		bource			<u> </u>			<b>_</b>
1848-1851 Architect and/or Builder:		A						Range
		bource					ļ	nge
<u>C. W. Otis (attributed :</u> Architectural Significance	to)	<u> </u>	🙍 Historical Si	gnifigango				ļ
3 Represents work of a master Possesses high artistic values			Assoc. wit	h lives of	signific	ant person	ns	Sei
<ul> <li>Represents a type, period, or</li> <li>Is a visual landmark in the ar</li> </ul>	method of constr	uction		ch significa ch developme	nt histo nt of a	rıcal even locality	nts	Section
Other:	O Non	e	O Other: None	· · · · · · · · · · · · · · · · · · ·				7
Architectural Statement:			Historical St	atement:				Мар
St. Paul's Episcopal Church is	s significant	as an	St. Paul's Ep					z
outstanding example of early G architecture constructed of na			maintained an first service					<sub>Name</sub> City
limestone and excellently mair	itained. It i	s	ber of 1851.	It is the	e oldes	t church	n in	m.
among the oldest stone Gothic in the state. The main block	churches exta	nt ic	continuous se cornerstone w					ngi
40 feet by 58 feet, 6 inches,	with articula	ted	1848 on land	donated by	/ pione	er settl	er	ne
five-bay sides and a three-bay by a three-story tower. The t			John Hackett, crated, with					er's
by an octagonal spire which so	ars 100 feet	above	1856, by Bish				,	
ground. Tall lancet windows a engaged, stepped buttresses at	re flanked by	vor	St. Paul's was Registered La					
5 Sources of Information (Reference t	co Above)		6 Representation O HABS O NAER			<u>o</u> landma	where the second s	
A National Register of Histo	ric Places		O other:	⊗ wihp 1967 4	⊗ nrhp -4-78		rĸ	
Inventory-Nomination Fo	rm, 1976		7 Condition			$\sim$		
<u><u></u></u>				good Ofa	<u>ir Up</u>	oor Ur	uins	
C			U					<sup>Мар</sup> СЕ
	· · · · · · · · · · · · · · · · · · ·		-	ontributing			ıng	Map Code CE 94
D			initials:	<u> </u>	date			<sup>ode</sup> 94/1
2021 Яла Мара		Í	<b>9</b> Opinion of Nat					Ľ
B222				ot eligible			o.	
			Onational Os	state Olo	cal	initials:		
				-		HP-02-1	.7	

INTENSIVE SURVEY FORM His	storic Preserva	ation 1	Division Sta	te Histori	cal So	ciety of	Wisco	/ nsin
Giçy, Village or Town:	County:		Surveyor:			Date:		
- BELOIT	ROCK		Richard P. H	lartung		July,	1981	Grand,
Street Address:			Legal Descripti	on:		Acreage:		Ind.
212 West Grand Avenue						0.75	5	Wes
Current Name & Use:			Current Owner:			£		T st
St. Paul's Episcopal C	hurch		St. Paul's E		hurch			
Film Roll No.			Current Owner's	Address:				1
RO-94	2		Same					
Negative No.			Special Feature	s Not Visible	in Pho	tographs:	,	3
						s		21
Facade Orient.		:						Der 212
N	L"			Interior visi	ited?	(∭)Yes (	) No	
Original Name & Use:		Source	Previous Owners	Dates	Uses		Source	
<b>2</b> St. Paul's Episcopal Ch	urch	i						Town
Dates of Construction /Alteratio	n	Source				·····	<u> </u>	+ <sup>-</sup>
1848-1851		A			<u> </u>			
Architect and/or Builder:		Source					1	Range
	1 . \		· · · · · · · · · · · · · · · · · · ·					, e
<u>C. W. Otis (attributed</u> Architectural Significance	10)	<u> </u>	A Historical S	ignificance				
Represents work of a master Possesses high artistic value	5		$\begin{array}{c} 4  \underbrace{\text{Assoc. wi}}_{\text{O} \text{Assoc. wi}} \\ \text{O} \text{Assoc. wi} \end{array}$	th lives of	signific	ant person	ns	Sec
🛇 Represents a type, period, or	method of constr	ruction	🛛 🔾 Assoc. wi	th development	nt nisto nt of a	rical even locality	nts	Section
⊗ Is a visual landmark in the a ○ Other:	rea ONOE	е	O Other: None			· · · · · · ·		
Architectural Statement:			Historical S	tatement:				
St. Paul's Episcopal Church i	s significant	as an	St. Paul's Ep	iscopal Cł	nurch h	as been	well	Map Name Ci
outstanding example of early	Gothic Revival		maintained ar	d in activ	/e use	since th	ne	<sup>ame</sup> City
architecture constructed of n limestone and excellently mai	ative wisconsi ntained. It i	n S	first service ber of 1851.					
among the oldest stone Gothic	churches exta	int 🛛	continuous se	rvice in F	lock Co	unty. 1	[ts ]	Engin
in the state. The main block 40 feet by 58 feet, 6 inches,			cornerstone w 1848 on land					ine
five-bay sides and a three-ba	y facade, from	nted	John Hackett,	and the c	hurch	was cons	se-	leer'
by a three-story tower. The by an octagonal spire which se			crated, with				ı 27,	S
ground. Tall lancet windows			1856, by Bish St. Paul's wa				n	
engaged, stepped buttresses a	t the sides (o	ver)	Registered La					
Sources of Information (Reference	to Above)	Ť	6 Representatio	n in Previou	s Survey	75		
A National Podicton of Victor	mic Dlacco		O HABS O NAER		⊗ NRHP -4-78	O landma	rk	
<u>National Register of Histo</u> Inventory-Nomination For			Oother: 7 Condition	1967 4	-4-/8			
B	-		A	) <sub>good</sub> Ofa	ir Or	oor Or	uins	
			8 District:					z
<u> </u>				ontributing	Onon-	contribut	ing	ap ( CE
D			initials:	0	date		Ŭ	Map Code CE 94
Ball		-						ode 94/11
			9 Opinion of Na					-
			Oeligible O	_			n.	
			Onational O	state Vlo	cal	initials:		
				-		HP-02-1	.7	


\_\_\_\_\_


#### ....itectural Statement (Cont'd)

of the building. The buttressed corners are topped with pointed finials, and the corners of the tower are buttressed as well. Pointed arches punctuate the tower front. Above the doorway is a tripartite window of simple tracery at the second level and, above a simply dentiled string course, are two lancet windows on the third level. The rugged texture of random-cut ashlar limestone contrasts with the smoothness of finials and roof. The interior dark pine ceiling is braced with crossbeams which extend between the windows and which support rondels under the ceiling ridge. Although the design cannot be attributed with certainty to any architect, the building is a worthy example of early Gothic Revival architecture in the Upper Midwest, with fine proportions, skilled craftsmanship, and a commanding yet graceful design. The plan, dimensions and elevation are virtually identical to the "original sketch plans" by C. W. Otis for Grace Episcopal Church in Galena, Illinois, as recorded by the Historic American Building Survey. (A)

#### Historical Statement (Cont'd)

1967, and entered in the National Register of Historic Places in April, 1978. (A)





#### **Estimates/Examples**

yr.

Warrant

### **Country Barns**

Roof Style available in Gable or Traditional Barn



**Economy Sheds** 

Price Size Painted 6 x 8 ..... \$1025 ..... \$1075 8 x 8 ..... \$1180 ..... \$1235 8 x 10 ..... \$1415 ..... \$1465 8 x 12 ..... \$1615 ..... \$1675 10 x 12 ..... \$1875 \$1975

10 1	1 4	 <b>\$1075</b>	 φ1277 <b>0</b>
10 x	16	 \$2290	 \$2405
10 x	20	 \$2750	 \$2860

#### **Standard Features**

- 4 x 4 treated skids
- 2 x 4 treated floor joists (16"oc)
- 2 x 4 studs (16" oc)
- 2 x 4 trusses (24" oc)
- 5/8" plywood floors
- Duratemp primed siding & trim
- 20 yr shingles .
- Air vents
- Black Decorative Hardware w/keyed Entry

Affordable Storage Options to Help Stretch Your Dollar

Size	Price	Painted
12 x 12	\$2155	\$2290
12 x 16	\$2660	\$2790
12 x 20	\$3220	\$3360
12 x 24	\$3675	\$3800
12 x 28	\$4190	\$4336
-		
14 x 16	\$2990	\$3255
14 x 20	\$3785	\$3940
14 x 24	\$4515	\$4725
14 x 28	\$5430	\$5640
14 x 32	\$5800	\$6065

#### **Deluxe** Features Available

• Floor Upgrade .....add 5% This changes your floor joists to 12" oc and adds a center skid for a stronger floor plus gives you a sanded deck for easier clean-up

- Diamond Plated Threshold ... \$15
- Deluxe Doors .....\$225

(More Options in Back)

## **Planning and Building Services Division**

100 State Street, Beloit, WI 53511

Phone: (608) 364-6700

Fax: (608) 364-6609

### **CERTIFICATE OF APPROPRIATENESS CHECKLIST**

#### For property located at: <u>212 West Grand Avenue</u>

GENERAL REVIEW CRITERIA	YES	NO	N/A
Has every reasonable effort been made to provide a compatible use for a property that requires alteration for use other than for its originally intended purpose?			X
Will the applicant retain distinguishing original qualities or character of a building, structure or site? The removal or alteration of any historic material or distinctive architectural features should be avoided when possible.	X		
Is the applicant proposing alterations that have a historical basis, rather than trying to create an earlier or later appearance?			X
Has the applicant recognized and respected changes in the development of a building over time that may have acquired significance in their own right?			X
Has the applicant treated with sensitivity distinctive stylistic features, or examples of skilled craftsmanship that characterize a building, structure or site?			X
Has the applicant repaired, rather than replaced, deteriorated architectural features, wherever possible? If replacement is necessary, the new material should match the material being replaced in composition, design color, texture and other visual qualities.			X
Has the applicant avoided sandblasting and other cleaning methods that will damage the surface of the historic building?			X
Has the applicant made every possible effort to protect and preserve archeological resources affected by or adjacent to any project?			X
If a contemporary design for alterations and additions is proposed, does this design retain significant historical, architectural or cultural material and is the design compatible with the size, scale, color, material and character of the property and neighborhood?			X
<ul> <li>Are new additions or alterations to buildings done in such a manner that if such additions or alterations were to be removed in the future, the essential form and integrity of the building would be unimpaired?</li> <li>The shed is on skids (not visible) and can moved or taken off property very easily.</li> </ul>	X		

## CITY OF BELOIT REPORT TO THE BELOIT LANDMARKS COMMISSION



Meeting Date: June 16, 2015	Agenda Item: 5	File Number: COA-2015-15
<b>Applicant:</b> Robert LaFleur and Patricia Zody	<b>Owner:</b> Robert LaFleur and Patricia Zody	Location: 709 Harrison Avenue
<b>Existing Zoning:</b> R-1B, Single-Family Residential	<b>Existing Land Use:</b> Single-Family Residential	Parcel Size: .0752 Acres

#### Request Overview/Background Information:

Robert LaFleur and Patricia Zody have submitted an application for a Certificate of Appropriateness (COA) for the replacement of decorative scallops at 709 Harrison Avenue. The current scallops above the front porch are rotted and have significantly deteriorated.

#### Consistency with the Historic Preservation Ordinance and Strategic Plan:

Consideration of this request is consistent with the intent and purpose of the Historic Preservation Ordinance. Consideration of this request supports City of Beloit Strategic Goal #5.

#### **Key Issues:**

- The applicant has proposed the replacement of 24 decorative scallops on the front porch of the subject property.
- The existing scallops are in very poor condition due to rotting, paint peeling, and age.
- The approximate cost for the materials and installation cost of the scallops is \$3006.00. Scallops will be cut and
  installed by professional contractor.
- The attached COA Checklist evaluates this application against the General Review Criteria included in Section 32.06(5) of the Historic Preservation Ordinance.
- Section 32.06(5) of the Historic Preservation Ordinance establishes Specific Review Criteria to be used in evaluating COA applications. The following criteria are relevant to this application.
  - (1) Architectural Details: The identical replacement scallops are compatible with the original architectural style of the historic property.
- The proposed project meets the standards of Section 32.06(6)(b) of the Historic Preservation Ordinance.

#### Sustainability:

- Reduce dependence upon fossil fuels N/A
- Reduce dependence on chemicals and other manufacturing substances that accumulate in nature N/A
- Reduce dependence on activities that harm life sustaining eco-systems N/A
- Meet the hierarchy of present and future human needs fairly and efficiently N/A

#### Staff Recommendation:

The Planning & Building Services Division recommends <u>approval</u> of a Certificate of Appropriateness to replace the decorative scallops at 709 Harrison Avenue, based on the standards and criteria contained in the Historic Preservation Ordinance and subject to the following conditions:

- 1. Approval is only granted for scallops identical in color and contour of the current scallops to be replaced.
- 2. A Building Permit is required prior to starting work on this project.
- 3. The project must be completed by June 16, 2016.
- 4. Any changes or additions to this Certificate of Appropriateness must be reviewed and approved by staff prior to the start of any work. Work done without prior approval will be subject to the issuance of correction orders or citations.

#### Fiscal Note/Budget Impact: N/A

#### Attachments:

Location Map, Application, Intensive Survey Form, Cost Estimate, Photos, COA Checklist

## **Location & Zoning Map**

709 Harrison Ave

COA-2015-15



e rouent Path: Veo blach te bfiles two recurs the Act of SA reaction Marca Loundate an

CITY of BELOIT
PLANNING AND BUILDING SERVICES DIVISION
100 State Street, Beloit, WI 53511         Phone: (608) 364-6700         Fax: (608) 364-6609         CERTIFICATE of APPROPRIATENESS APPLICATION
CERTIFICATE OF AFFROFRIATENESS AFFEICATION
(Please Type or Print) File Number: <u>COA-2015-15</u>
1. Address of property: <u>709 Harrison Ave</u>
2. Parcel #: $13670350$
3. Owner of record: Robert AlaFleur / Patricia Zody Phone: 608-312-1547
(Address) (City) (State) (Zip)
4. Applicant's Name: Patricia Zody / Robert LaFleur
709 Harrison Ave Belact WI 53511
(Address) (City) (State) (Zip) 1608-312-1547 1 Zody@rocketmail.com
(Office Phone #) (Cell Phone #) (E-mail Address)
5. Present use of property: Home
6. The following action is requested:
V Approval of COA by Landmarks Commission (projects not listed below)
Approval of COA by staff: (Check all that apply)
[] Roof repair/replacement
Gutter repair/replacement with historically appropriate materials and in historically appropriate styles
Private sidewalk and driveway repair/replacement with historically appropriate materials in the same dimensions, placement and orientation
[] Installation of historic plaques (residential properties only)
Chimney repair and tuckpointing according to the Secretary of the Interior standards and in historically appropriate color and design
Installation of fences
Storm window/storm door repair or replacement
[] Installation of glass blocks in basement window openings
Please continue to #7 (Over)

Page 1 of 2 Pages

#### CERTIFICATE of APPROPRIATENESS APPLICATION (continued)

7. Description of Project: Describe each item of the project separately.

**Project item:** Include existing condition(s) when describing item. Also describe the proposed work, material(s) to be used, and the impact the item would have on existing historic or architectural features of the property. (Attach additional sheets if necessary.)

	Paplace roted decorative scallops with new on the
	Front porch. See attached estimate and description
	Replace rotted decorative scallops with new on the Front porch. See attached estimate and description from D.B.R., as well as philographs
8.	Attachments:
	[] Site Plan of the lot (Please indicate direction of north, dimensions, structures, etc.)
	[] Sketches, drawings, building and streetscape elevations, and/or annotated photos
	[X] Exterior photos
	[] Specifications (materials) for the project
	[] Phased development plan for the project (if proposed in phases)
	[] Inspection report (required for demolition requests only)
	[X] Cost estimates for all the proposed work
	[] Other (please explain):
9.	<b>Source of Funds:</b> Please indicate if funds for the project are being secured from any of the following sources:
	NHS     City of Beloit     SHSW     Federal
NIC	

#### NOTE:

The Beloit Landmarks Commission meets at 7:00 PM on the third Tuesday of the month. Meetings are held in The Forum of Beloit City Hall, 100 State Street. Applications must be filed with the Neighborhood Planning Division by the filing deadline date prior to the next Landmarks Commission meeting.

If you have questions or need assistance in completing this form, contact the City of Beloit Neighborhood Planning Division (364-6700).

(Signature of applicant) (Print name) (Date)
Review fee: \$50.00* / \$25.00* if staff approved Amount paid: \$ * Review fees are doubled to \$100.00 and \$50.00, respectively, when work begins prior to issuance of a COA.
Scheduled meeting date: May 19, 2015 Application accepted by: From Dennington Date: 4/07/15
Planning Form No. 32         Established: November 1993         (Revised: January 2011)         Page 2 of 2 Pages

INTENSIVE SURVEY FORM Historic Pr	reservation D	ivision Stat	e Historic	al Soc	iety of	Wiscon	sin
Citý, Village or Town: BELOIT County: ROCK	ł	Surveyor: Richard P. Ha			Date: July, 1		to the second seco
Street Address:		Legal Descriptio	<b>)n:</b>		Acreage:		Harrison
709 Harrison							Lson
Current Name & Use:		Current Owner:					
residence		Current Owner's	A 3 3				
		Current Owner's	Address:				
RO-117 Negative No.		Special Features	Not Visihta	In Phot	ogranhs.		<u> </u>
10 Prints					,	7	Number 7
Facade Orient.							er 709
₩			nterior visi	red?	⊖Yes (X	ð No	
Original Name & Use:	Source		Dates	Uses	<u>U e</u>	Source	
2							Town
Dates of Construction /Alteration	Source	· · · · · · · · · · · · · · · · · · ·				1	•
c. 1925	A					1	
Architect and/or Builder:	Source						Range
· ·							
3 Architectural Significance Represents work of a master Possesses high artistic values Represents a type, period, or method of Is a visual landmark in the area Other:	of construction	O Other: None	th lives of th significa th developme	nt histo nt of a	rical eve	ents	Section
Architectural Statement: Demonstrating Dutch Colonial Reviv fluence, this frame house has a ga shed dormers, and exposed rafters 2nd story. As with many 1920's Du nial Revival houses, the gambrel i	mbrel roof,	Historical S	tatement:				Map Name Near E
simply composed of applied eaves.	itch Colo-					·	me East Side Historic
	itch Colo- is a fake,	6 Representati	on in Previo	us Surve	<u>ys</u>		me East Side Historic
simply composed of applied eaves.	itch Colo- is a fake,	OHABS ONAE		us Surve ONRHP	<u>ys</u> O landm	ark	me East Side H
simply composed of applied eaves.	itch Colo- is a fake,					Iark	me East Side Historic
simply composed of applied eaves.	itch Colo- is a fake,	O HABS O NAE O other: 7 Condition O excellent	R ØWIHP Øgood Of	ONRHP	O landm	ruins	me East Side Historic District
<pre>simply composed of applied eaves. 5 Sources of Information (Reference to Above A Visual estimate of surveyor B</pre>	itch Colo- is a fake,	O HABS O NAE O other: 7 Condition O excellent 8 District: N	R ⊗WIHP ⊗ <sub>good</sub> Of, ear East S	ONRHP	Olanám pcor O storic I	ruins Dist.	me East Side Historic District
simply composed of applied eaves. 5 Sources of Information (Reference to Above A Visual estimate of surveyor B C	itch Colo- is a fake,	O HABS O NAE O other: 7 Condition O excellent 8 District: N O pivotal	R 😡 WIHP Øgood Of. ear East S contributing	ONRHP air O ide Hi Onon	O landm poor O storic I -contribu	ruins Dist.	me Map Coc Fast Side Historic District NES
<pre>simply composed of applied eaves. 5 Sources of Information (Reference to Above A Visual estimate of surveyor B</pre>	itch Colo- is a fake,	OHABS ONAE Oother: 7 Condition Oexcellent 8 District: N Opivotal O initials:	R ØWIHP Øgood Of ear East S contributing	ONRHP air O ide Hi Onon dat	O landm poor O storic I -contribu e: <u>\$ </u>	ruins Dist.	me Map Coc Fast Side Historic District NES
<pre>simply composed of applied eaves. 5 Sources of Information (Reference to Above A Visual estimate of surveyor B C D</pre>	itch Colo- is a fake,	O HABS O NAE Oother: 7 Condition O excellent 8 District: N O pivotal O initials: 9 Opinion of N	R ØWIHP Øgood Of. ear East S contributing Q ational Regi	ONRHP air O ide Hi Onon dat ster Eli	O landm <u>poor</u> O <u>storic</u> I -contribu a: <u><u>\$</u><u>1</u> gibility</u>	ruins Dist.	me East Side Historic District
simply composed of applied eaves. 5 Sources of Information (Reference to Above A Visual estimate of surveyor B C	itch Colo- is a fake,	OHABS ONAE Oother: 7 Condition Oexcellent 8 District: N Opivotal O initials:	R ØWIHP Øgood Of ear East S contributing Ational Regi not eligibi	ONRHP air O ide Hi Onon dat ster Eli e Oun	O landm <u>poor</u> O <u>storic</u> I -contribu a: <u><u>\$</u><u>1</u> gibility</u>	ruins Dist. Iting (P)	me Map Coc Fast Side Historic District NES

	GEN	ERAL CONTRACTO	DR
	FULLY INSURED	<ul><li>▲.</li></ul>	LICENSED
	*ADDITIONS *SIDING *DECKS *BASEMENTS	BLADER" IN	*REMODELING *WINDOWS *GARAGES *GUTTER HELMETS
		2201 AFTON RD BELOIT, WI 53511	PHONE: 608-365-0217 608-754-4641 FAX: 608-365-0610
	RESIDENTIAL		E-MAIL: dbrbld@yahoo.com
Estimate # 20		Date: 04/06/15 ATTN: Pat Zody 709 Harrison Beloit, WI 53511	5
		CH DECORATIVE SCALLOP	s
Heplace rotted ( *G <u>ut with bevel</u>	decorative scallops with new:		-\$1,259.00
*Cut with scallo	os		\$ 1,489.00 V
*To fix and pain	rd) gutter helmet		\$ 460.00 \$ 362.00 \$ 695.00
D.B.R. Builders contacting of Dig This price does HVAC unless sta All materials ar Please keep th	e are quoted subject to accept inc. is not responsible for any ggers Hotline (if needed). not include the following: Prim ated in Estimate. e priced at IN-STOCK & IN-ST is Estimate for your records. In has been made please conta	Permits/Inspections needed, ner, Painting, Staining, Varnish ORE prices and colors.	the moving of any Utilities or the ning, Electrical, Plumbing or
		spectfully Submitted: Tod Quinn B.R. Builders Inc.	



## **Planning and Building Services Division**

100 State Street, Beloit, WI 53511

Phone: (608) 364-6700

Fax: (608) 364-6609

### **CERTIFICATE OF APPROPRIATENESS CHECKLIST**

#### For property located at: 709 Harrison Avenue

GENERAL REVIEW CRITERIA	YES	NO	N/A
Has every reasonable effort been made to provide a compatible use			
for a property that requires alteration for use other than for its			Χ
originally intended purpose?			
Will the applicant retain distinguishing original qualities or character			
of a building, structure or site? The removal or alteration of any	Χ		
historic material or distinctive architectural features should be			
avoided when possible.			
Is the applicant proposing alterations that have a historical basis,			Χ
rather than trying to create an earlier or later appearance?			
Has the applicant recognized and respected changes in the			
development of a building over time that may have acquired			Χ
significance in their own right?			
Has the applicant treated with sensitivity distinctive stylistic			
features, or examples of skilled craftsmanship that characterize a	X		
building, structure or site?			
Has the applicant repaired, rather than replaced, deteriorated			
architectural features, wherever possible? If replacement is	X		
necessary, the new material should match the material being			
replaced in composition, design color, texture and other visual			
qualities.			
New scallops will have look identical to the current scallops.			
Has the applicant avoided sandblasting and other cleaning methods	Χ		
that will damage the surface of the historic building?			
Has the applicant made every possible effort to protect and preserve	Χ		
archeological resources affected by or adjacent to any project?			
If a contemporary design for alterations and additions is proposed,			
does this design retain significant historical, architectural or cultural			X
material and is the design compatible with the size, scale, color,			
material and character of the property and neighborhood?			
Are new additions or alterations to buildings done in such a manner			
that if such additions or alterations were to be removed in the future,			Χ
the essential form and integrity of the building would be			
unimpaired?			

## CITY OF BELOIT REPORT TO THE BELOIT LANDMARKS COMMISSION



Meeting Date: June 16, 2015	Agenda Item: 6	File Number: COA-2015-21
Applicant: Patrick Gathof	Owner: Patrick Gathof	Location: 633 Church Street
Existing Zoning: R-1B Single-family Residential	Existing Land Use: Single-family Residential	Parcel Size: .2136 Acre

#### **Request Overview/Background Information:**

Patrick Gathof has submitted an application for a Certificate of Appropriateness for demolition of a garage located on the property located at 633 Church Street. This property is located in the College Park Historic District. Section 32.07 of the Historic Preservation Ordinance grants the Landmarks Commission the authority to issue a Certificate of Appropriateness prior to demolition of any improvement in a historic district.

#### Consistency with the Historic Preservation Ordinance and Strategic Plan:

Consideration of this request is consistent with the intent and purpose of the Historic Preservation Ordinance. Consideration of this request supports City of Beloit Strategic Goal #5.

#### Key Issues:

- The applicant has proposed the demolition of a detached garage located at 633 Church Street.
- The garage is currently in a state of disrepair. A visual inspection by the Site Visit Committee on June 8, 2015 revealed a heavily worn roof, broken windows, and rotting wood. A large tree near the rear of the property has begun to push against the side of the garage, causing the entire structure to lean perceptibly.
- Section 32.07(2) lists the standards by which to evaluate approval of demolitions. Section (f) states that any hardship
  or difficulty claimed by the owner cannot be self-created. The current dilapidated state of the garage is largely due to
  neglect of routine maintenance and a failure to mitigate the damage caused by the large tree pushing against the
  garage.
- Sections (a) and (d) of the review standards help determine whether or not a historic structure is of architectural or historical significance and whether or not certain unique features would make reproduction of the structure difficult. After evaluation against the standards and a visual inspection, the structure appears to lack any type of historic significance or unique architectural features. The detached garage is an accessory structure and is not mentioned at all in the attached intensive survey. Due to the lack of distinguishing architectural features and common design of the building, future replication of the garage would not be difficult.
- Under normal circumstances, damage due to a self-created hardship would not justify the demolition of a structure in a historic district. However, due to the negligible contribution the garage currently makes to the historic district, demolition of the structure would not have a negative impact on the neighborhood.

#### Sustainability:

- Reduce dependence upon fossil fuels N/A
- Reduce dependence on chemicals and other manufacturing substances that accumulate in nature N/A
- Reduce dependence on activities that harm life sustaining eco-systems N/A
- Meet the hierarchy of present and future human needs fairly and efficiently N/A

#### Staff Recommendation:

The Planning & Building Services Division recommends <u>approval</u> of a Certificate of Appropriateness to demolish the detached garage located on the property at 633 Church Street, based on the standards and criteria contained in the Historic Preservation Ordinance and subject to the following conditions:

- 1. The project must be completed by June 16, 2016.
- 2. The applicant must provide Staff an estimate for both a structure rehabilitation option and structure demolition option before issuance of a demolition permit.
- 3. Any changes or additions to this Certificate of Appropriateness must be reviewed and approved by staff prior to the start of any work. Work done without prior approval will be subject to the issuance of correction orders or citations.

#### Fiscal Note/Budget Impact: N/A

## **Current Condition of Garage at 633 Church St (06/08/15)**





## **Location & Zoning Map**

633 Church Street

COA-2015-21



our of Path: You bit at You bit he Successory the And I SAL oca from Mary Termilate area

## CITY of BELOIT

PLANNING AND BUILDING SERVICES DIVISION100 State Street, Beloit, WI 53511Phone: (608) 364-6700Fax: (608) 364-6609CERTIFICATE of APPROPRIATENESS APPLICATION

(Pl	rease Type or Print) File Number: COA-2015 - 21
1.	Address of property: 633 CHURCH
2.	Parcel #: 36.60480
3.	Owner of record: PARICK GATHOF Phone, H 608.365.9171
	(Address) (City) (State) (Zip)
4.	Applicant's Name:
	"transfilment"
	(Address) (City) (State) (Zip)
	(Office Phone #) (Cell Phone #) (E-mail Address)
5.	Present use of property: RESIDENCE
6.	The following action is requested:
	Approval of COA by Landmarks Commission (projects <u>not</u> listed below) + CC on 6/16/15
2	Approval of COA by staff: (Check all that apply)
1	[] Roof repair/replacement
	[] Gutter repair/replacement with historically appropriate materials and in historically appropriate styles
	Private sidewalk and driveway repair/replacement with historically appropriate materials in the same dimensions, placement and orientation
	Installation of historic plaques (residential properties only)
	Chimney repair and tuckpointing according to the Secretary of the Interior standards and in historically appropriate color and design $c/c/c$
	Installation of fences (Approved by Staff on 5/19/15)
	Storm window/storm door repair or replacement
	Installation of glass blocks in basement window openings

Please continue to #7 (Over)

Planning Form No. 32

Established: November 1993

(Revised: November, 2012)

Page 1 of 2 Pages

#### CERTIFICATE of APPROPRIATENESS APPLICATION (continued)

7. Description of Project: Describe each item of the project separately.

**Project item:** Include existing condition(s) when describing item. Also describe the proposed work, material(s) to be used, and the impact the item would have on existing historic or architectural features of the property. (Attach additional sheets if necessary.)

2)	DEMO	CARAGE
		9 12 10

FENCE

#### 8. Attachments:

- Site Plan of the lot (Please indicate direction of north, dimensions, structures, etc.)
- Sketches, drawings, building and streetscape elevations, and/or annotated photos
- Exterior photos
- ] Specifications (materials) for the project
- Phased development plan for the project (if proposed in phases)
- [ ] Inspection report (required for demolition requests only)
- [\_\_] Cost estimates for all the proposed work

[\_\_] Other (please explain): \_

**9.** Source of Funds: Please indicate if funds for the project are being secured from any of the following sources:

] NHS City of Beloit Γ ] SHSW ] Federal

#### NOTE:

The Beloit Landmarks Commission meets at 7:00 PM on the third Tuesday of the month. Meetings are held in The Forum of Beloit City Hall, 100 State Street. Applications must be filed with the Neighborhood Planning Division by the filing deadline date prior to the next Landmarks Commission meeting.

If you have questions or need assistance in completing this form, contact the City of Beloit Neighborhood Planning Division (364-6700).

In the	PATRICK GTA	THOF1 19-MAY-2015
(Signature of applicant)	(Print name)	(Date)
Review fee \$50.00 / \$25.00*	<b>if staff approved</b> Amount pa 0 and \$50.00, respectively, when work b	id: \$ 50,00 550 rola 1
Scheduled meeting date:	June 16, 2015	c / /
Application accepted by:	Don fermington	Date:
Planning Form No. 32. Established:	November 1993 (Revised: Novem	ber, 2012) Page 2 of 2 Pages

INTESSIVE SURVEY FORM City, Village or Town:	Historic Preservati County:	on D	The second s	e Histori	cal Soc		Wiscon	sin
BELOIT	ROCK		Surveyor: Richard P. 1	Hartung		Date: July,	1981	C St
Street Address:			Legal Descriptio	_		Acreage:		Street Churc
633 Church								ch
Current Name & Use:			Current Owner:				·····	-
residence	<i>1</i> 1							
Film Roll No.			Current Owner's	Address:				4
RO-115 Negative No.		,	Special Features	Not Uinihe	To Dhat			
	Prints	,	opectal reactives	NOL VISLAI	e in rhoi	ographs:		Number 633
23 Facade Orient								umber 633
FIL A 30082	NOD.							
W A State of the s				nterior vis	ited? (	) <sup>Yes</sup> (X	) No	
Original Name & Use: <b>2</b>	Sc	ource	Previous Owners	Dates	Uses		Source	
								Тоwп
Dates of Construction /Alter	ation Sc	ource						Ī
c. 1890		А						R
Architect and/or Builder:	So	ource						Range
O Represents a type, period Is a visual landmark in t Other: Architectural Statement: With a multiplaned roof position, this frame hou plexity of plan favored Beloit builders. Rafter mer windows, oriels, and posts and railings reflect que influence.	he area and asymmetrical conservations of the conservation of the constraints of the constraints of the late process of the l	om- n- ry r- ed	O Other: None Historical S	th developme	ent of a	locality		Section Map Name Near East Side Historic Dis
5 <u>Sources of Information (Refer</u> 4 Visual estimate of s			6 Representation O HABS O NAEL O other: 7 Condition	_	O NRHP	<u>ys</u> Olandm	ark	strict
8				S <sub>good</sub> Of	air O	poor O	<u>cuins</u>	
<b>A</b>			8 District: N	lear East	<u>Side Hi</u>	storic	<u>Dist</u> .	Ma NI
			Opivotal Ød	ontributing	g Onon-	-contribu	ting	Map Code NES 11
D			initials: 1	2_	dat	e: 8/1/	81	ហ
			Opinion of Na	tional Regi	Lster Elí	gibility		/23
<b>E</b>			Øeligible O					
			Onational O			initials	R	
F						HP-02-		

# Planning and Building Services Division100 State Street, Beloit, WI 53511Phone: (608) 364-6700Fax: (608)

Fax: (608) 364-6609

### **CERTIFICATE OF APPROPRIATENESS CHECKLIST**

#### For property located at: <u>633 Church Street</u>

DEMOLITION REVIEW STANDARDS	YES	NO	N/A
Whether the historic building is of such architectural or historic significance that demolition would be detrimental to the public interest and contrary to the general welfare of the people of the City and the State		X	
Whether an historic building which has not been designated as an historic landmark, contributes to the distinctive architectural or historic character of the historic district as a whole and, therefore, should be preserved for the benefit of the people of the City and the State		X	
Whether demolition of the historic building would be contrary to the purpose and intent of this chapter as set forth in Section 32.01 and to the objectives of the historic preservation plan for the applicable district as adopted by the City Council		X	
Whether the historic building is of such old and unusual or uncommon design, texture, and/or material that it could not be reproduced or be reproduced only with great difficulty and/or expense		X	
Whether retention of the historic building would promote the general welfare of the people of the City and the State by encouraging study of American history, architecture, and design or by developing an understanding of American culture and heritage		X	
Whether any hardship or difficulty claimed by the owner is self- created or the result of the owner's failure to maintain the property in good repair	X		
The current disrepair of the detached garage appears to be due to neglect and deferred maintenance by the owner.			
Whether any new structure proposed to be constructed or any change in use proposed to be made is compatible with nearby historic buildings or the historic district in which the subject property is located			X