### **Stateline Area Transportation Study**

February 22, 2016

## 2040 Long Range Transportation Plan Update

Meeting #2



### **Meeting Agenda**

- Review Goals/Objectives
- Survey Summary
- Review Existing Conditions/Issues
- Future Year Projections
- Next Steps

### **SLATS Goals**

### Economic Vitality

 Prioritize transportation investments that foster regional economic development opportunities.

### System Preservation

• Strategically support and strengthen existing local and regional transportation assets.

### Mobility and Accessibility

 Develop a comprehensive, multimodal system that enhances mobility and accessibility for all transportation users.

### **SLATS Goals**

### Safety and Security

 Improve transportation safety and security throughout the region.

### Environmentally Friendly

Promote transportation investments that preserve and protect the environment.

### Healthy Neighborhoods

 Provide well-connected, sustainable neighborhoods that enhance quality of life.

### Land Use Integration

 Strengthen the integration between land use and transportation initiatives to promote transportation system efficiency.

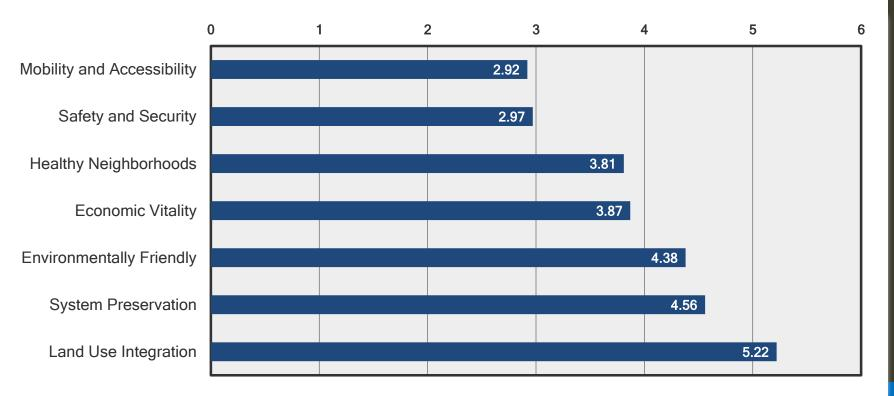
### **SLATS Goals**

	<u>Committee</u> <u>Rank</u>	<u>Public Survey</u> <u>Rank</u>	<u>Trend</u>
Economic Vitality	1	4	-3
System Preservation	2	6	-4
Mobility and Accessibility	3	1	+2
Safety and Security	4	2	+2
Environmentally Friendly	5	5	-
Healthy Neighborhoods	6	3	+3
Land Use Integration	7	7	-

**Note:** 1 is highest rank, 7 is lowest rank

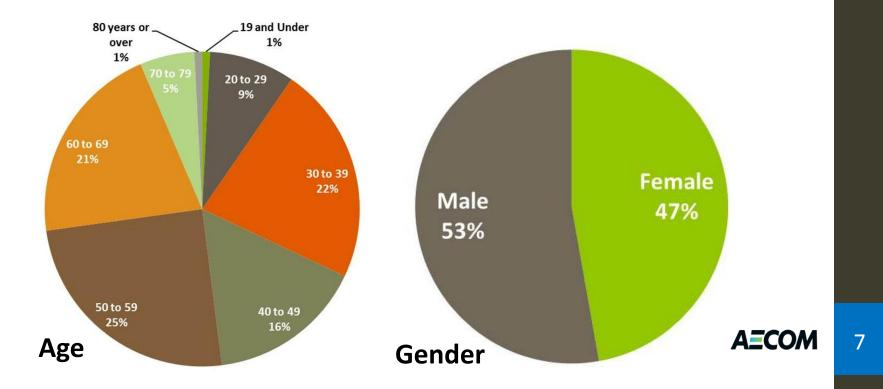
AECOM

### Public Survey Goal Rating Average

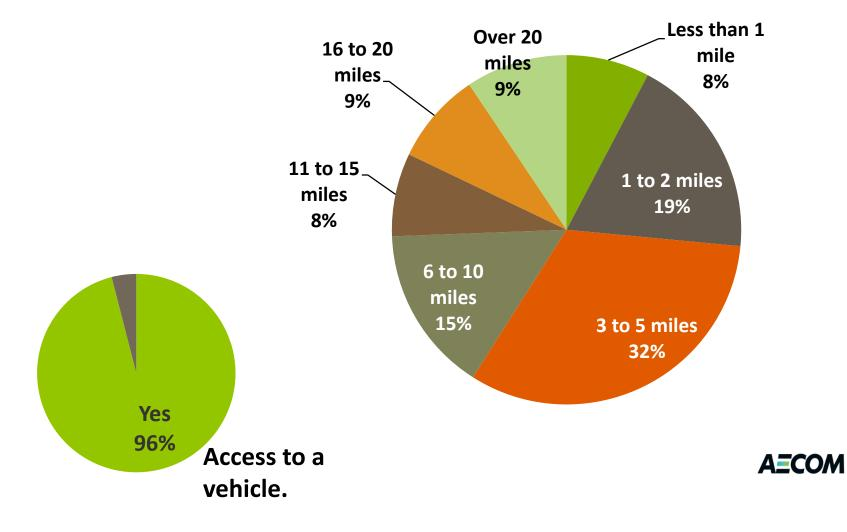


AECOM

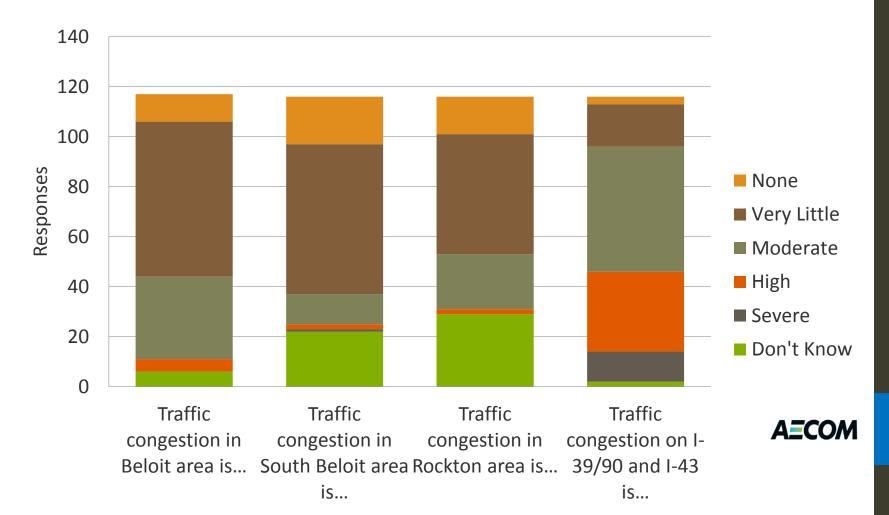
- January 4<sup>th</sup> to February 5<sup>th</sup>
- Survey Responses: 125



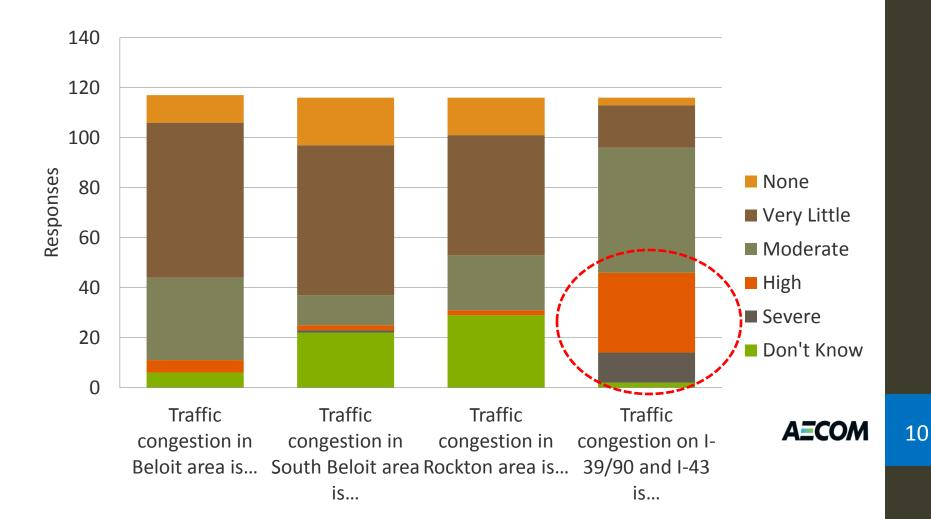
# Commute from home to work.



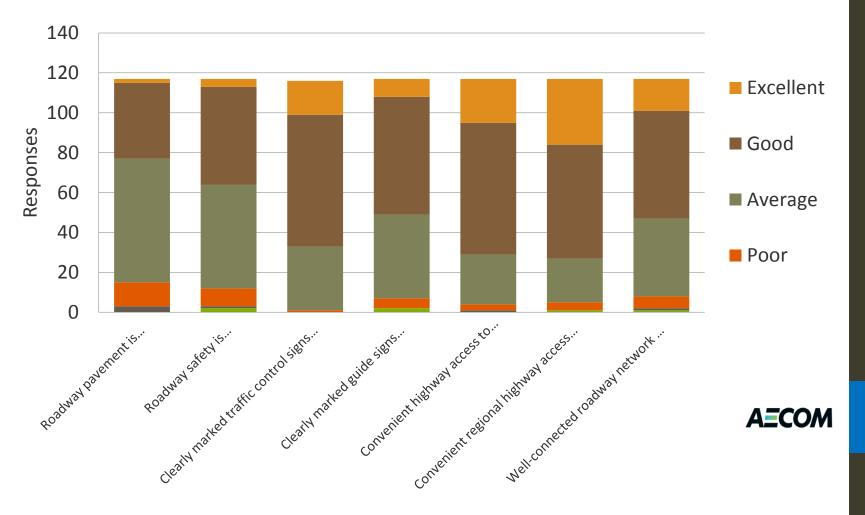
Based on your experience or perception, rate the following congestion issues...



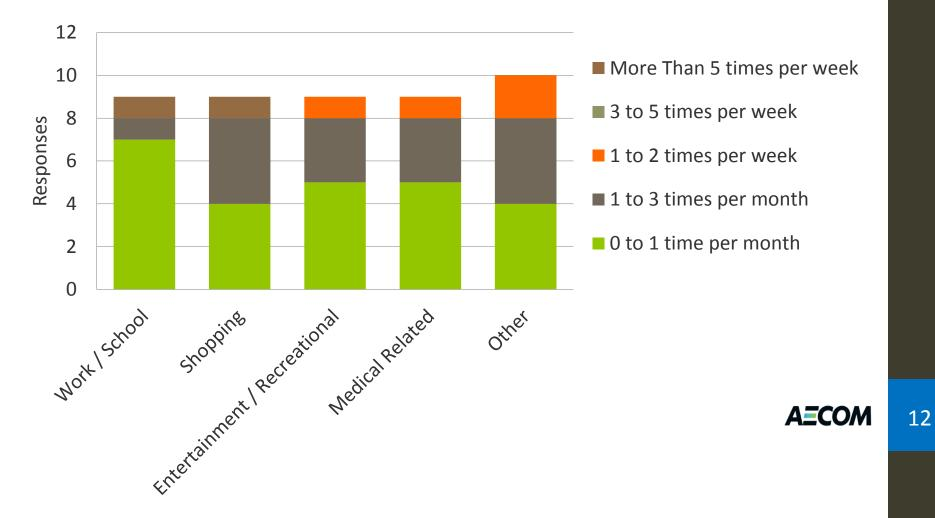
Based on your experience or perception, rate the following congestion issues...



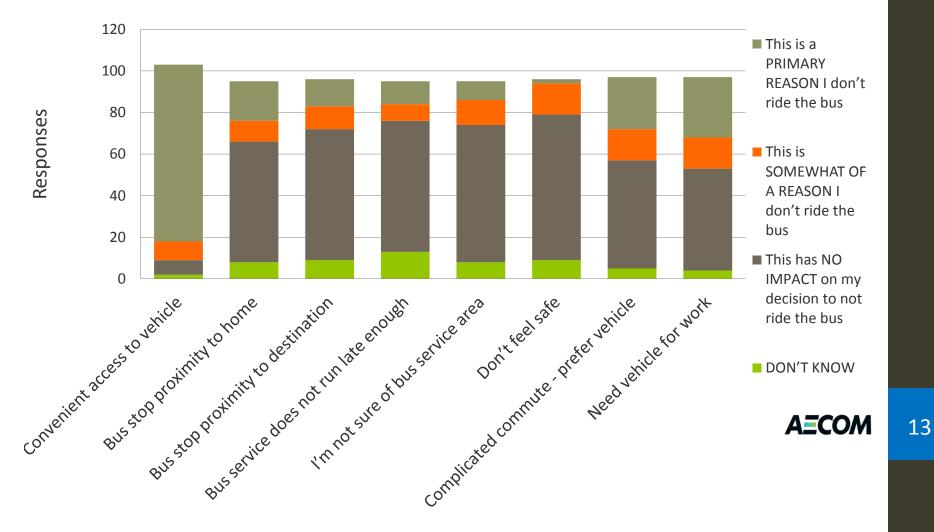
#### Transportation Mobility and Issues Survey...



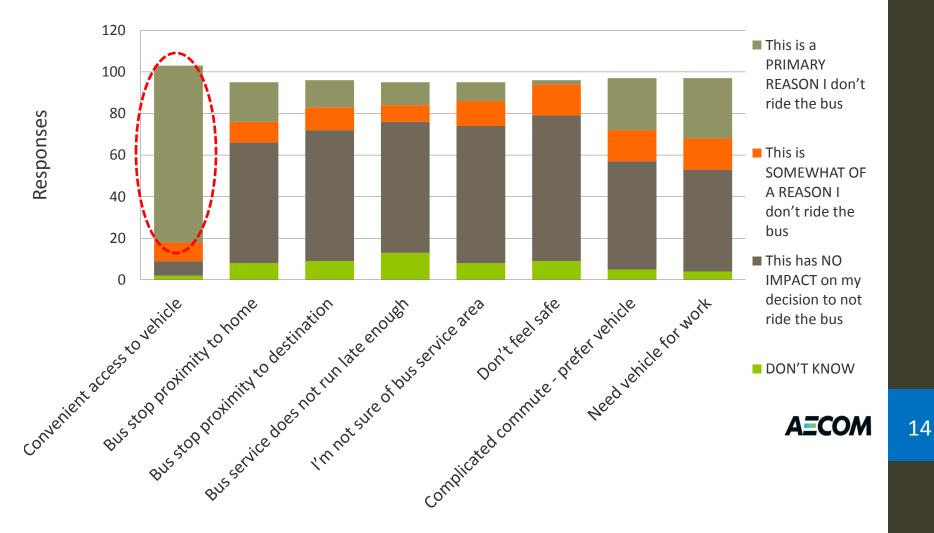
How frequently do you ride the bus for the following trip purposes?



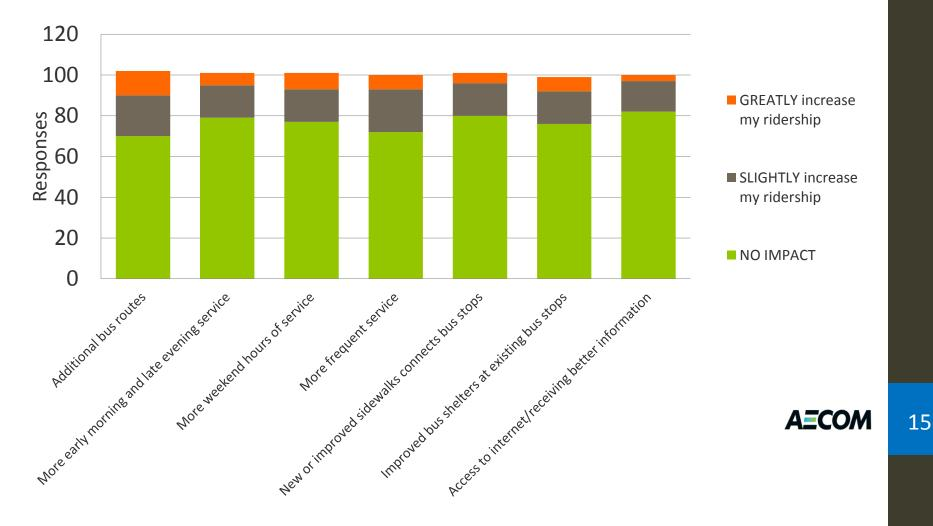
#### What factors impact your decision to not ride the bus?



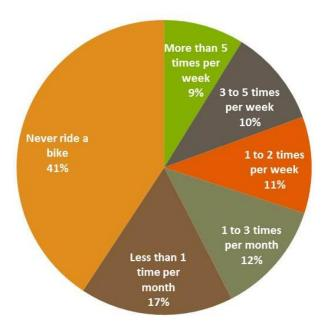
#### What factors impact your decision to not ride the bus?

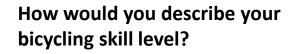


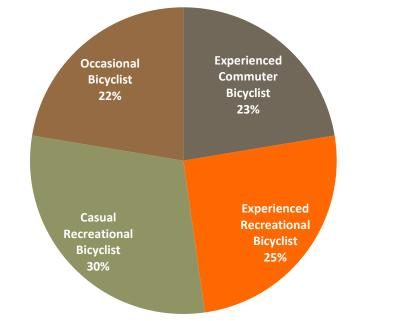
#### How would the following improvements impact your transit ridership?



How often do you ride a bicycle within the Stateline Area?

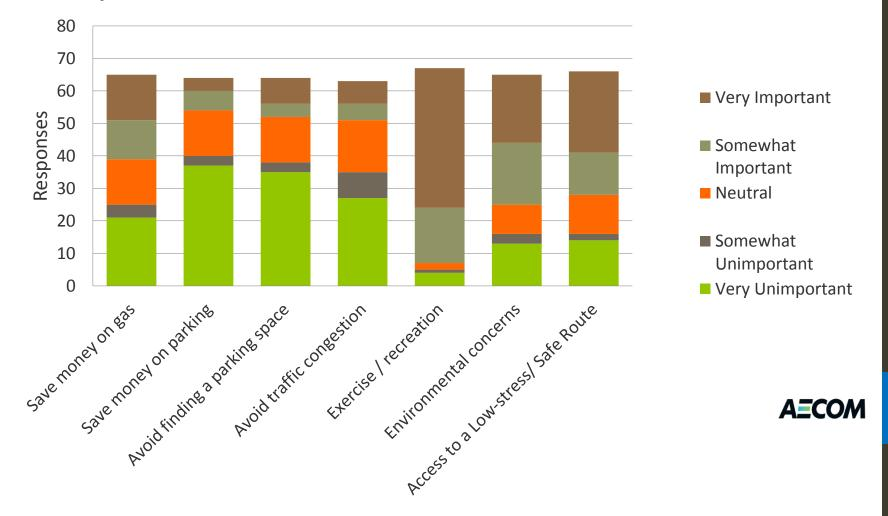




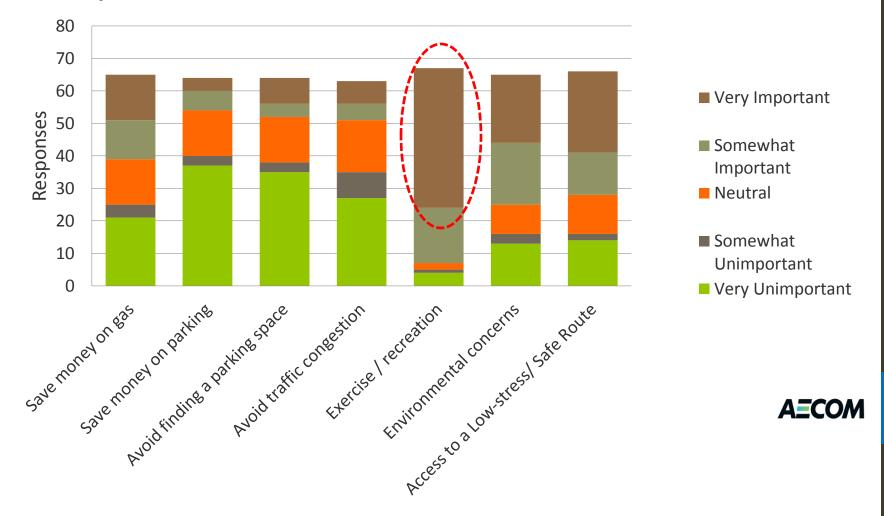


**AECOM** 16

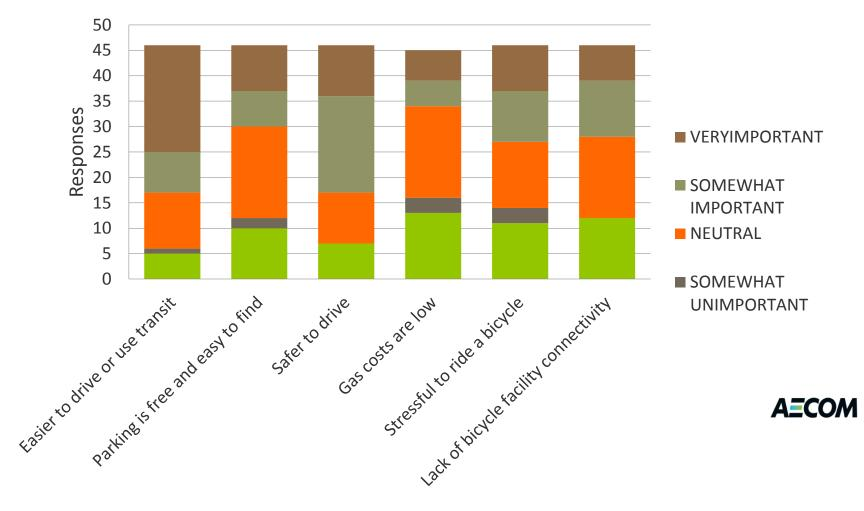
## How important are the following issues impacting your decision to ride a bicycle?



## How important are the following issues impacting your decision to ride a bicycle?



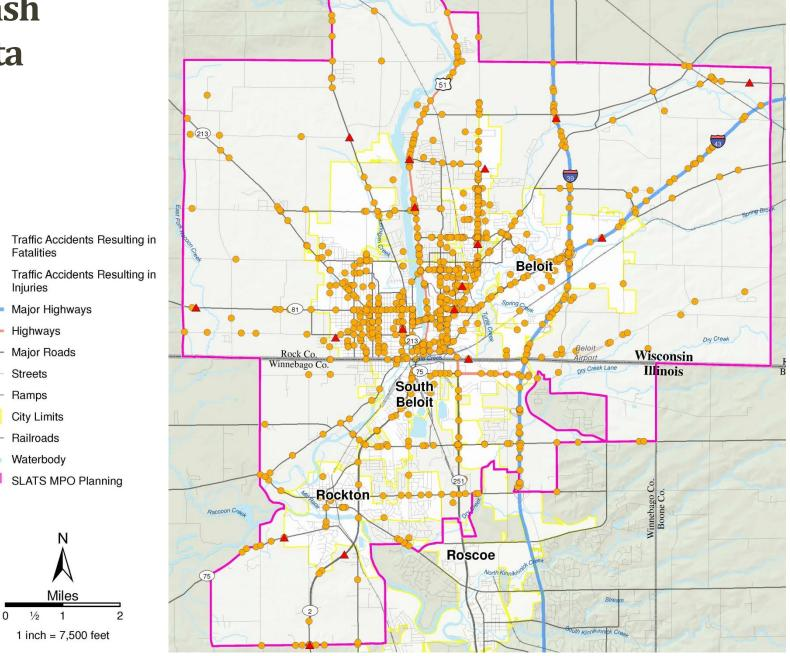
How important are the following issues impacting your decision to NOT ride a bicycle?



### Crash Data

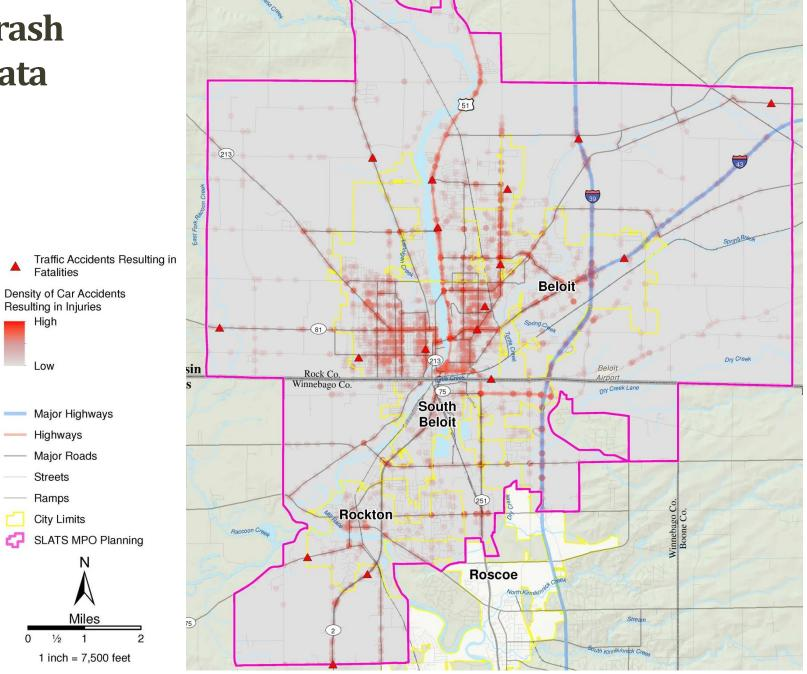
C

7

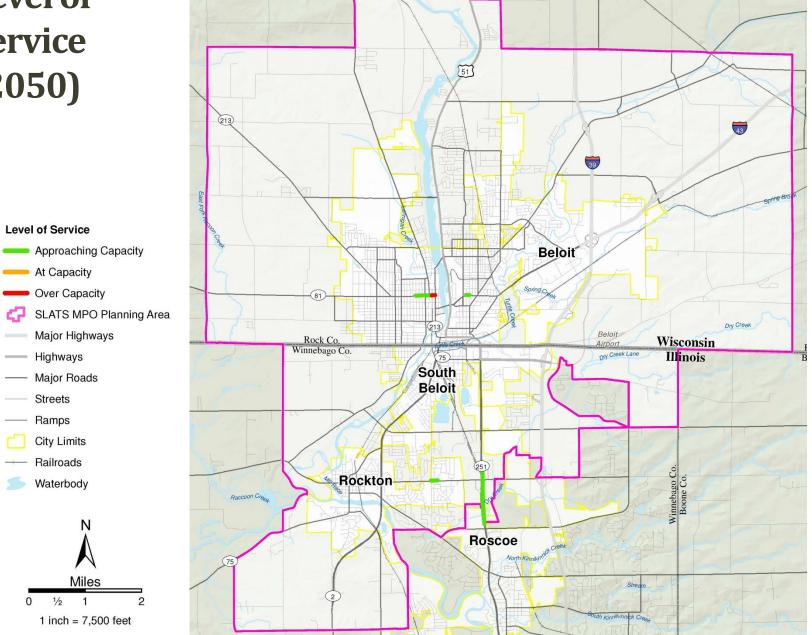


Southern Wisconsin Regional Airport

### Crash Data

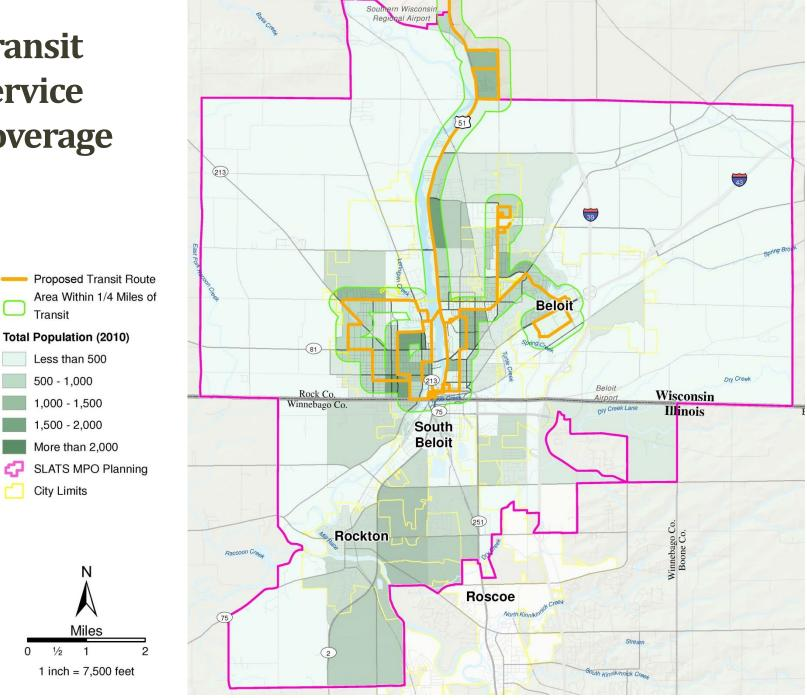


## **Level of Service** (2050)



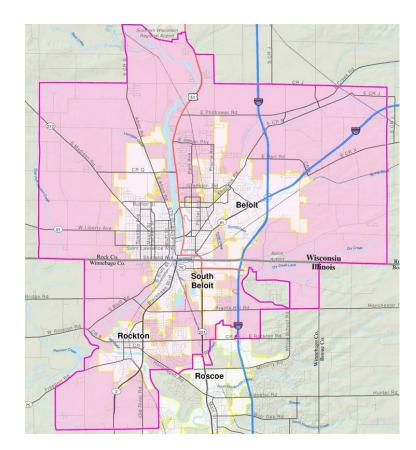
Southern Wisconsin Regional Airport

## **Transit Service** Coverage

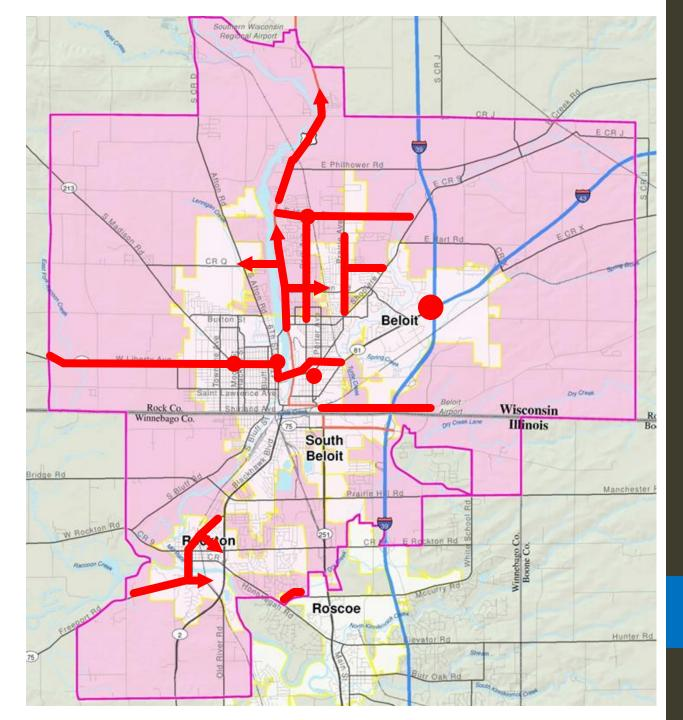


### **Existing Conditions & Issues**

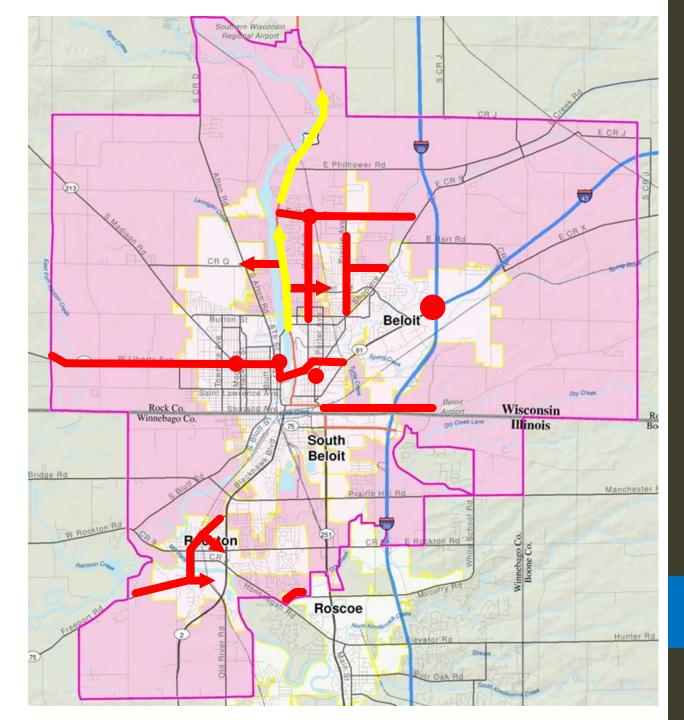
- What specific transportation issues exist in SLATS MPA?
  - Roadway
  - Transit
  - Non-Motorized
  - Freight



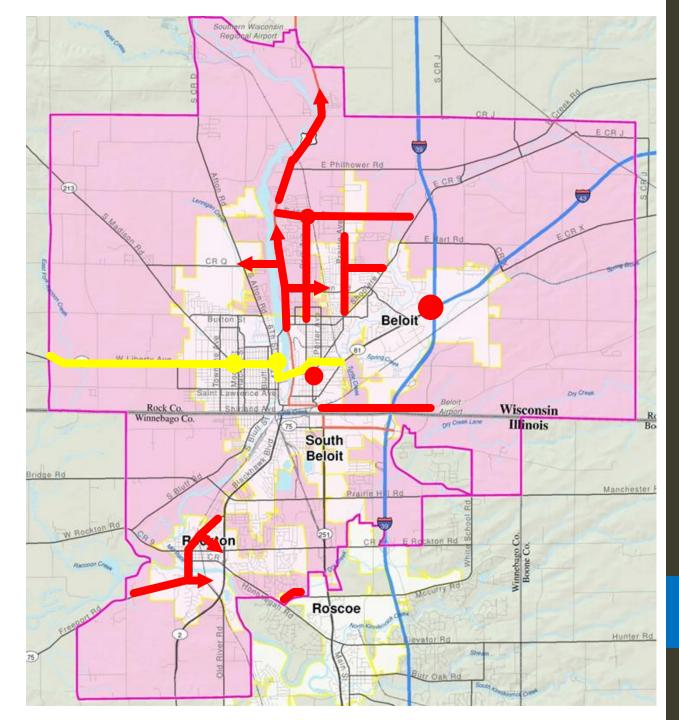
AECOM



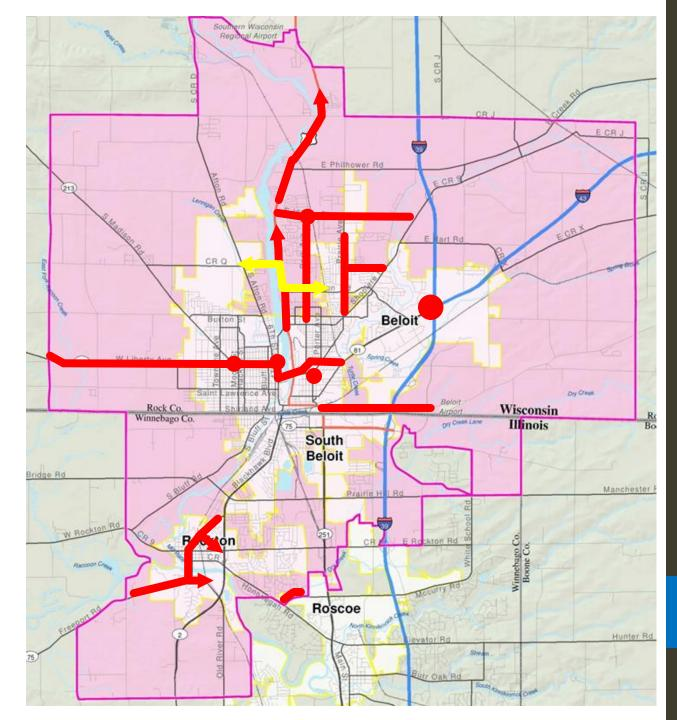
- Highway 51
  Corridor
- Highway 81
  Corridor
- Newark Rd-Highway 51-Cranston Rd
- Blackhawk
  Blvd
- Inman Pkwy



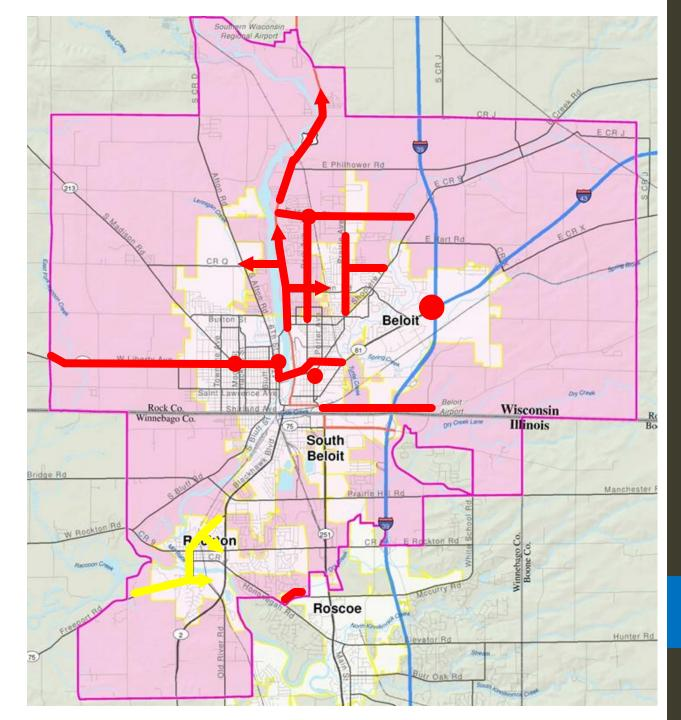
- Highway 51
  Corridor
- Highway 81
  Corridor
- Newark Rd-Highway 51-Cranston Rd
- Blackhawk
  Blvd
- Inman Pkwy



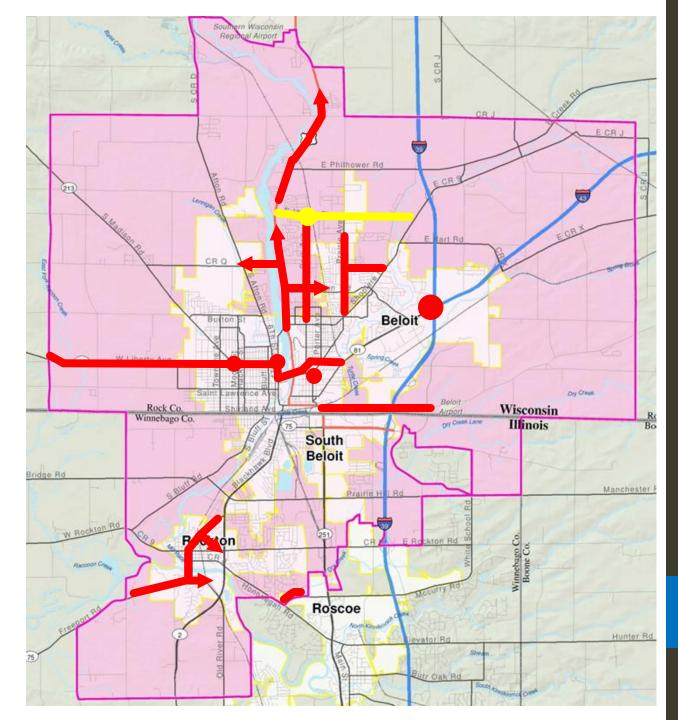
- Highway 51
  Corridor
- Highway 81
  Corridor
- Newark Rd-Highway 51-Cranston Rd
- Blackhawk
  Blvd
- Inman Pkwy



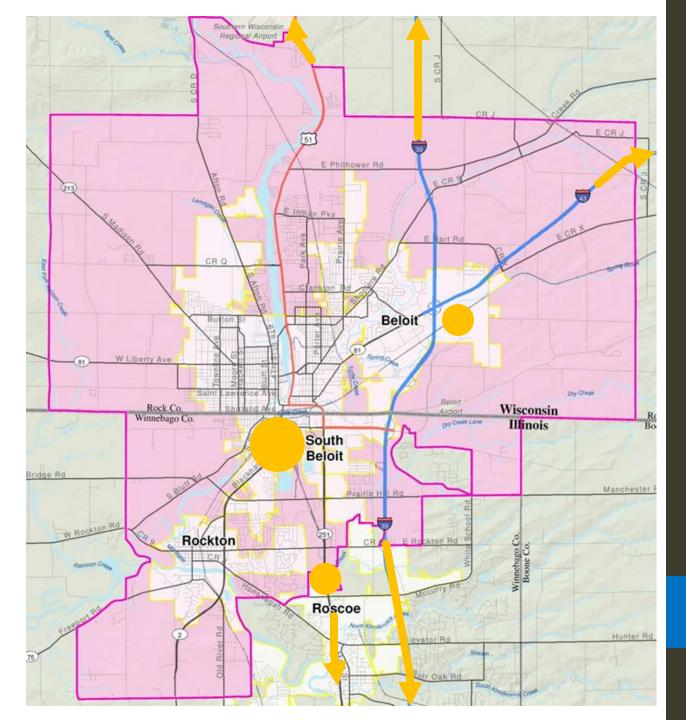
- Highway 51
  Corridor
- Highway 81
  Corridor
- Newark Rd-Highway 51-Cranston Rd
- Blackhawk Blvd
- Inman Pkwy



- Highway 51
  Corridor
- Highway 81
  Corridor
- Newark Rd-Highway 51-Cranston Rd
- Blackhawk
  Blvd
- Inman Pkwy

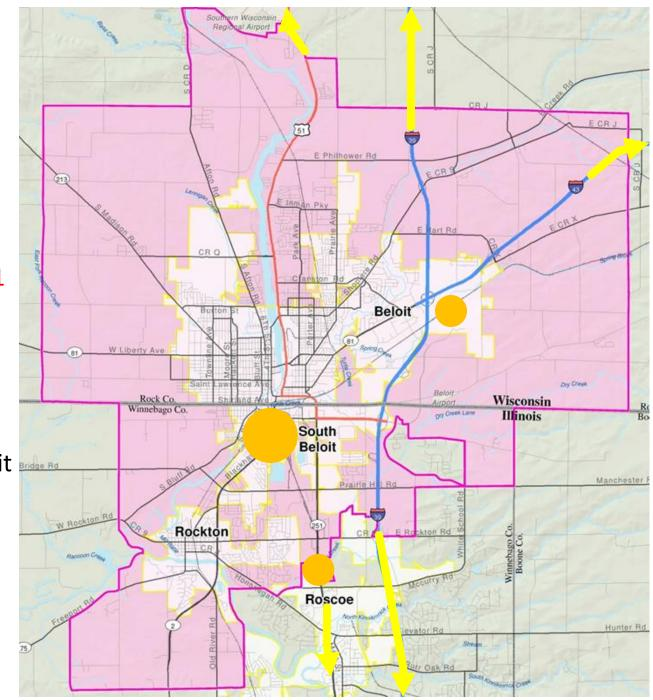


### Transit



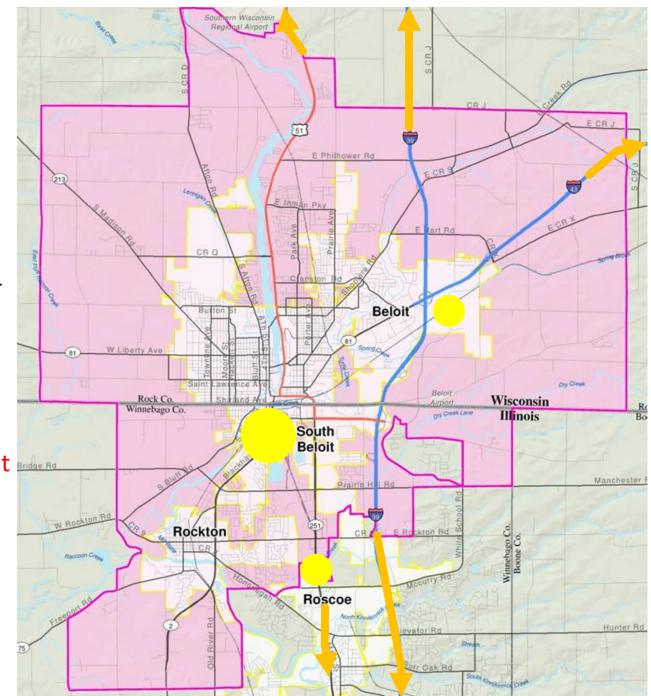
## Transit

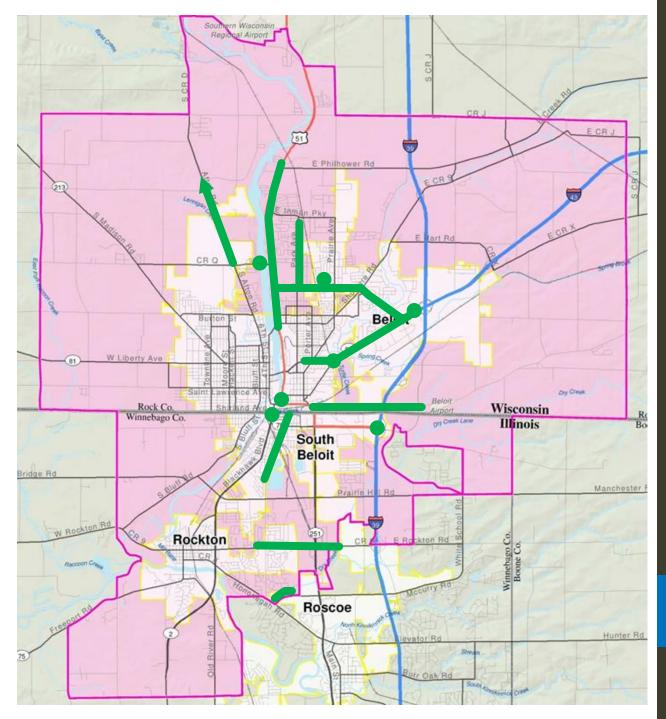
- Regional Connections:
  - Interstate
    39/90 & 43
  - Highway 51
  - Janesville
  - Northern Illinois
- Service Areas:
  - South Beloit
  - Roscoe
  - Gateway
    Business
    Park



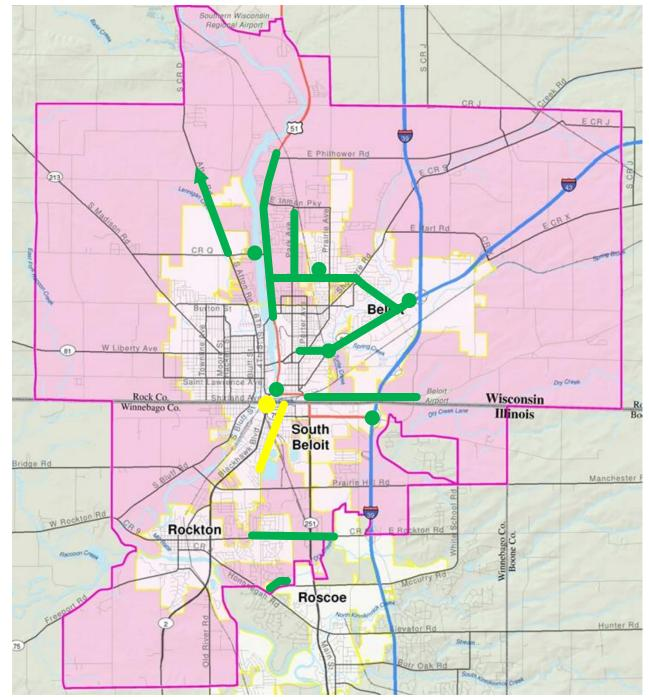
## Transit

- Regional Connections:
  - Interstate
    39/90 & 43
  - Highway 51
  - Janesville
  - Northern Illinois
- Service Areas:
  - South Beloit Bridge Rd
  - Roscoe
  - Gateway
    Business
    Park

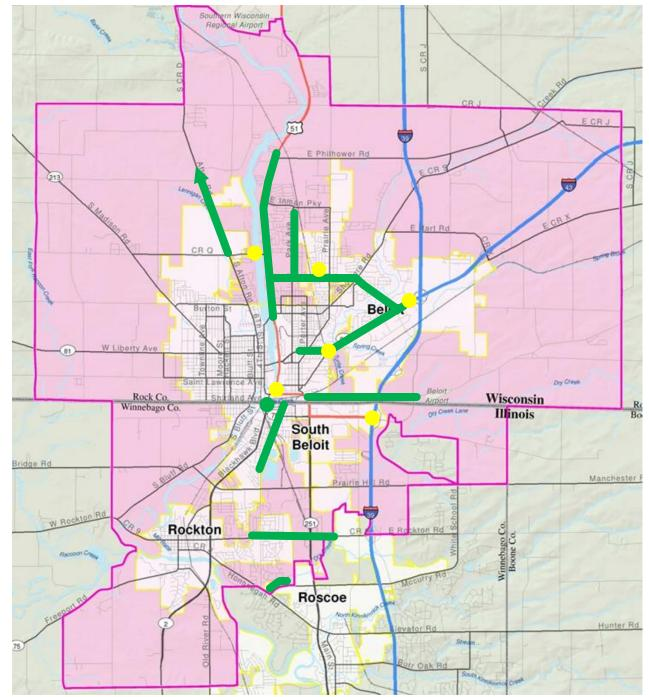




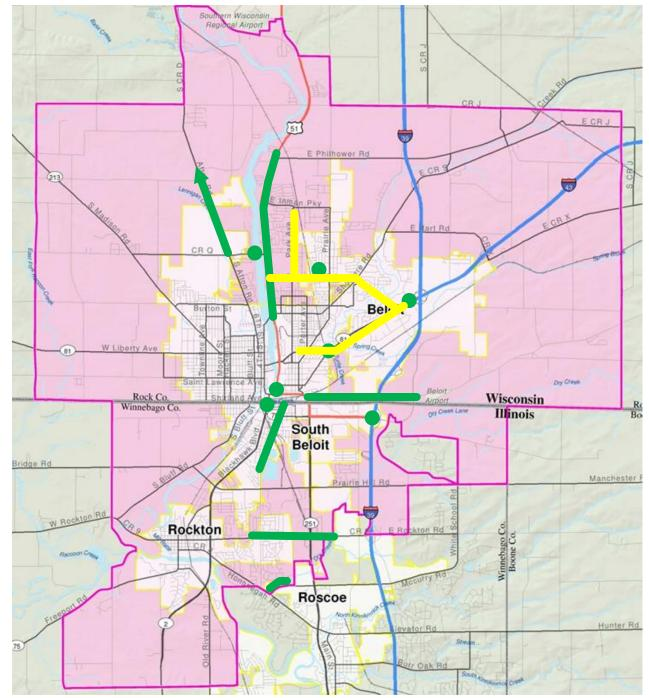
- Connections through South Beloit
- Safety Improvements
- Beloit
  Connectivity
- Extensions



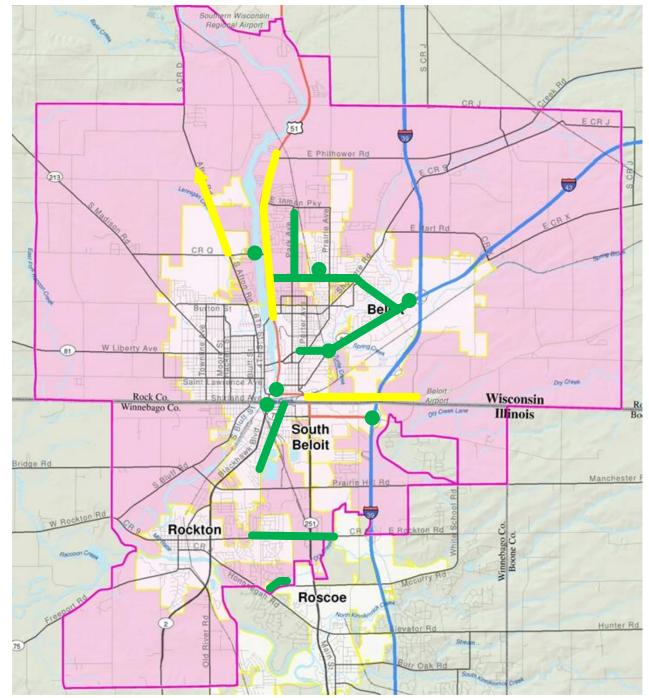
- Connections through South Beloit
- Safety
  Improvements
- Beloit
  Connectivity
- Extensions

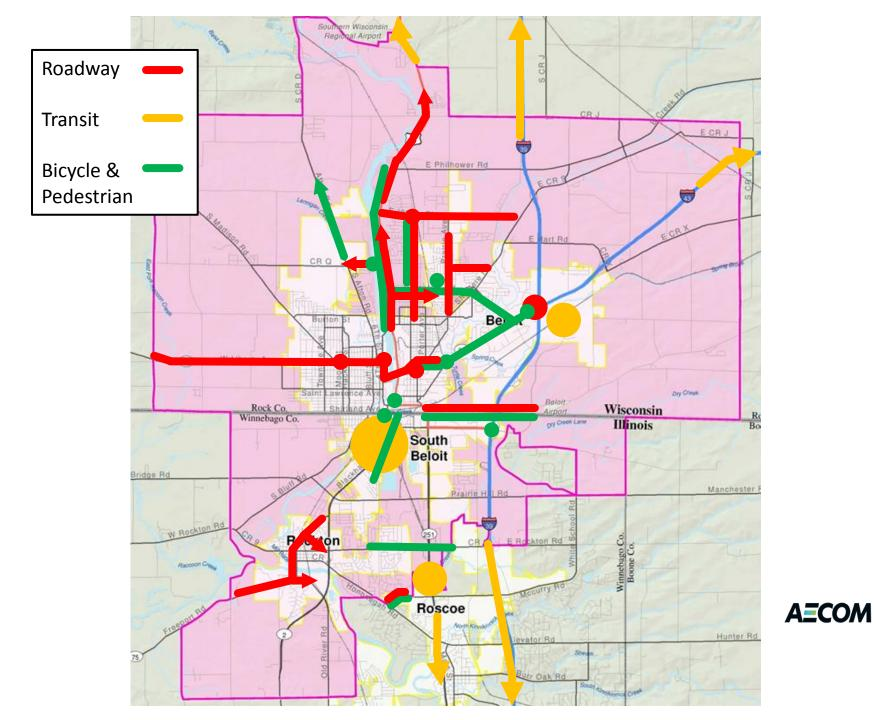


- Connections through South Beloit
- Safety
  Improvements
- Beloit
  Connectivity
- Extensions



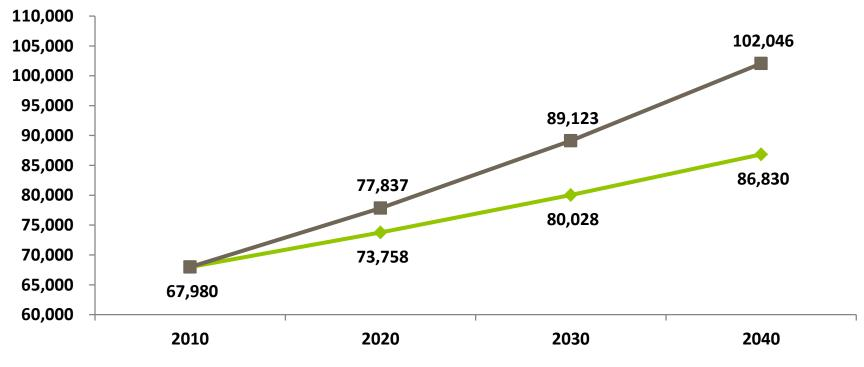
- Connections through South Beloit
- Safety
  Improvements
- Beloit
  Connectivity
- Extensions





### **Future Year Projections**

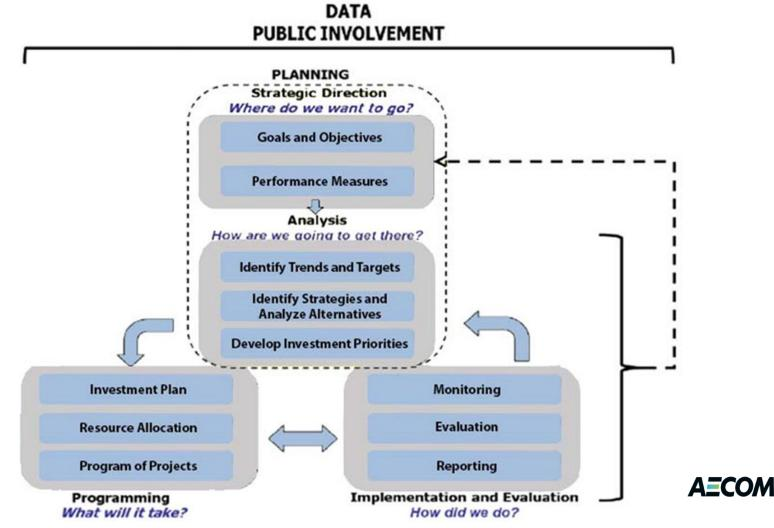




Source: U.S. Census, AECOM

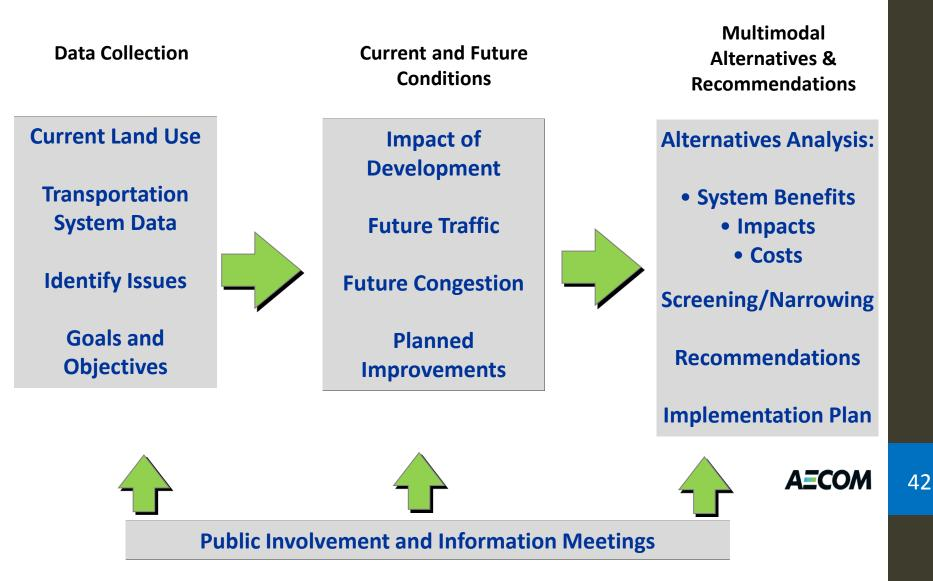
**AECOM** 40

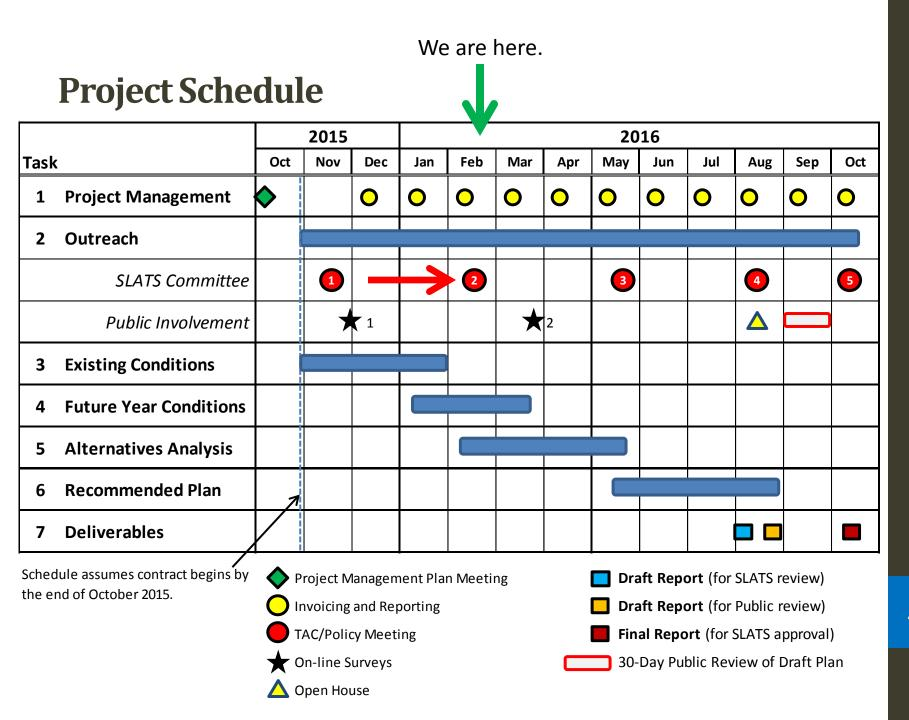
### **Performance-Based Planning Framework**



Source: FHWA Performance-based Planning and Programming Guidebook

### **Overview of the LRTP Process**





### **Next Steps**

- Future Year Conditions Analysis
- 2<sup>nd</sup> On-line Survey
- Alternatives Analysis
- Next SLATS LRTP meeting
  - May 2016

