

MEETING NOTICE AND AGENDA Beloit City Plan Commission Wednesday, December 6, 2017 at 7:00 PM The Forum Beloit City Hall 100 State Street, Beloit

- 1. Call to Order and Roll Call
- 2. Approval of the Minutes of the November 21, 2017 Meeting
- 3. Extraterritorial Certified Survey Map 6108 East County Road J
 Review and consideration of a two-lot Certified Survey Map for the property located at
 6108 East County Road J in the Town of Turtle
- 4. Extraterritorial Certified Survey Map 6110 East County Road J and adjacent property
 Review and consideration of a two-lot Certified Survey Map for the property located at
 6110 East County Road J and part of the adjacent property to the east in the Town of Turtle
- 5. Acquisition of Utility Easements by the Wisconsin Department of Transportation
 Review and consideration of a request by the Wisconsin Department of Transportation to
 acquire utility easements over private property it has purchased for the I-39/I-90
 Reconstruction Project
- 6. Status Report on Prior Plan Commission Items
- 7. Adjournment

If you are unable to attend this meeting, please contact Frank Fuerte in the Community Development Department at 364-6700 no later than 4:00 PM the day before the meeting.

Notice Posted: December 1, 2017
Julie Christensen, Community Development Director

^{**}Please note that, upon reasonable notice, at least 24 hours in advance, efforts will be made to accommodate the needs of disabled individuals through appropriate aids and services. For additional information to request this service, please contact the City Clerk's Office at 364-6680, 100 State Street, Beloit, WI 53511



Meeting Minutes Beloit City Plan Commission Wednesday, November 21, 2017 at 7:00 PM The Forum Beloit City Hall 100 State Street, Beloit

1. Call to Order and Roll Call

Chairperson Faragher called the meeting to order at 7:02pm. Commissioners Haynes, Weeden, Faragher, Ruster, and Finnegan were present. Commissioners Tinder and Johnson and City Councilor Leavy were absent.

2. Approval of the Minutes of the November 8, 2017 Meeting

Commissioner Haynes moved to approve the minutes. Commissioner Weeden seconded the motion. The motion passed, voice vote.

3. Extraterritorial Certified Survey Map – Northwest Corner of Inman Parkway and Prairie Avenue

Ms. Julie Christensen, Community Development Director, presented the staff report and recommendation. Commissioner Weeden asked Mr. Dean Holton (in audience) a representative for Casey's Convenience Store about proximity restrictions regarding new locations for the franchise. Dean Holton, 12425 Meadow Drive, Winnebago, IL, indicated that Casey's has strategic placements for store locations to avoid having multiple stores too close to each other.

Commissioner Weeden moved to approve the motion, Commissioner Ruster seconded the motion. The motion passed, voice vote.

4. Sign Easement Agreement – City of Beloit (Beloit Public Library), Hendricks Commercial Properties, and American Builders & Contractors Supply Company

Ms. Julie Christensen, Community Development Director, presented the staff report and recommendation.

Nick Dimassis, Beloit Public Library Director, 219 Milwaukee Rd, Beloit, thanked Ms. Christensen for her contribution on this project and discussed the locations of the signs in detail.

Commissioner Weeden moved to approve the motion, Commissioner Finnegan seconded the motion. The motion passed, voice vote.

5. Status Report on Prior Plan Commission Items

Ms. Christensen mentioned the approval of the Conditional Use Permit for Welder's Supply Company and discussed some of the safety concerns that City Council Leavy brought up regarding the inspection and safety of the tank. Staff will provide information to verify that annual inspections will be performed by the Fire Department. Ms. Christensen also acknowledged the approval of Wisconsin Power and Light's Underground Electric Easement for 810 Pleasant St. Furthermore, the Steering Committee meeting for the Comprehensive Plan is scheduled for the 29th of November, 2017. This meeting will be held at the City of Beloit's Engineering Building.

9. **Adjournment**

Commissioner Haynes moved to adjourn the meeting, Ruster second the motion. Meeting adjourned at 7:25pm.

Minutes respectfully submitted by Frank Fuerte



REPORT TO THE BELOIT CITY PLAN COMMISSION

Meeting Date: December 6, 2017 Agenda Item: 3 File Number: CSM-2017-20

Applicant: R.H. Batterman and Co., Owner: Jeremy & Chelsea Delong Location: 6108 East County Road J

Inc

Existing Zoning: A-E, Exclusive Existing Land Use: Agricultural, Total CSM Area: 9.2 Acres

Agricultural District Residential

Request Overview/Background Information:

R.H. Batterman and Co., Inc., on behalf of Jeremy & Chelsea Delong, has submitted an Application for the Review of a Minor Subdivision and a two-lot Certified Survey Map (CSM) for the property located at 6108 East County Road J in the Town of Turtle. According to Section 12.05(1)(b) of the Subdivision Ordinance, the Plan Commission may approve, conditionally approve, or reject any minor subdivision of land within the City of Beloit's extraterritorial jurisdiction.

Key Issues:

- The intent of this CSM is to subdivide the subject property into two separate lots, one of which will change its zoning from A-E, Exclusive Agricultural District, to R-R, Rural Residential District.
- Proposed Lot 1 will include 223.23 feet of frontage on East County Rd J, a 30 foot wide cross access easement, and will be approximately 1.1 acres in area. Proposed Lot 1 will include an existing single-family dwelling, and its zoning will change from A-E to R-R.
- Proposed Lot 2 will include 480.82 feet of frontage on East County Rd J and will be approximately 8.1 acres in area. The zoning for Lot 2 will remain A-E.
- The boundary dividing these two proposed lots will be the centerline of the existing creek which runs through the parent parcel.
- The City's Review Agents have reviewed the proposed CSM and have not submitted any objections.
- The application and proposed CSM are attached for your review.

Consistency with Comprehensive Plan and Strategic Plan:

The subject property is outside of the Future Land Use Map area and therefore does not have a recommended land use.

Sustainability:

- Reduce dependence upon fossil fuels N/A
- Reduce dependence on chemicals and other manufacturing substances that accumulate in nature N/A
- Reduce dependence on activities that harm life sustaining eco-systems N/A
- Meet the hierarchy of present and future human needs fairly and efficiently N/A

Staff Recommendation:

The Planning & Building Services Division recommends <u>approval</u> of the two-lot Certified Survey Map (CSM) for the property located at 6108 East County Road J in the Town of Turtle, subject to the following condition:

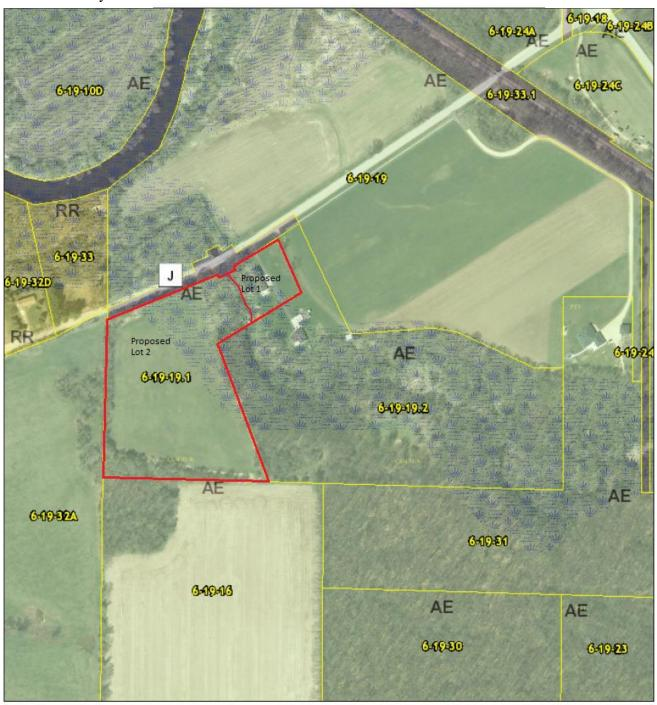
1. The final CSM shall be recorded with the Rock County Register of Deeds by March 1, 2018.

Fiscal Note/Budget Impact: N/A


Attachments: Location & Zoning Map, CSM, Application, and Resolution

Location & Zoning Map

6108 E County Rd J CSM-2017-20







December 6, Staff Report, CSM-2017-20, 6108 E County Rd, 2 Lot CSM (TOT)

PRELIMINARY CERTIFIED SURVEY MAP

OF PART OF LOT 1 OF CERTIFIED SURVEY MAP DOCUMENT NO. 1861603, RECORDED IN VOLUME 33 ON PAGES 30-34, BEING PART OF THE SW 1/4 OF THE NE 1/4 AND SE 1/4 OF THE NW 1/4 OF SECTION 2, T. 1 N., R. 13 E., OF THE 4TH P.M., TURTLE TOWNSHIP, ROCK COUNTY, WISCONSIN.



Scale: 1" = 200'

ORDER NO: 32862

BOOK: SEE FILE FIELD CREW: N/A DRAWN BY: KJB DATE: November 7, 2017 FOR THE EXCLUSIVE USE OF:

JEREMY & CHELSEA DELONG

3424 KINGSBRIDGE DRIVE

JANESVILLE, WI 53546

Batterman engineers surveyors planners

2857 Bartells Drive Beloit, Wisconsin 53511 608.365.4464 www.rhbatterman.com



CITY of BELOIT

Neighborhood Planning Division

Fax: (608) 364-6609 Phone: (608) 364-6700 100 State Street, Beloit, WI 53511 Application for Review of a Minor Subdivision File Number: (5M - 2017 -(Please Type or Print) 6108 E. County Road J 1. Address of property: 2. Tax Parcel Number(s): 3. Property is located in (circle one): City of Beloit or Town of: Turtle; Beloit; Rock or LaPrairie In the NE/NWQuarter of Section 2, Township 1 North, Range 13 East of the 4th P.M. 4. Owner of record: __Jeremy & Chelsea DeLong Phone: WI 53546 Janesville 3424 Kingsbridge Drive (State) (Zip) (City) R.H. Batterman & Co., Inc. 608-365-4464 Phone: 5. Surveyor's name: WI 53511 2857 Bartells Drive (Zip) (State) (City) (Address) lot(s). 6. Number of new lots proposed with this land division is 9.2 Acres 7. Total area of land included in this map: 0 Acres 8. Total area of land remaining in parent parcel: 9. Is there a proposed dedication of any land to the City of Beloit? AE 10. The present zoning classification of this property is: RR & AE 11. Is the proposed use permitted in this zoning district: 12. THE FOLLOWING ITEMS MAY NEED TO BE COMPLETED AND/OR ATTACHED: Site Assessment Checklist; is required if the total area of CSM is over 5 acres. with City of Beloit Staff. Developer's Statement; as required by section 12.02(7) of the Subdivision Ordinance. ☐ Phase One Environmental Assessment: as per section 12.05(1)(c) of the Subdivision Ordinance. Certified Survey Map: one copy as required by section 12.05(1) of the Subdivision Ordinance. The applicant's signature below indicates the information contained in this application and on all accompanying documents is true and correct. The undersigned does hereby respectfully make application for and petition the City Plan Commission or City Council for approval of this Certified Survey Map for the purpose stated herein. The undersigned also agrees to abide by all applicable federal, state and local laws, rules, and regulations. netica Delone (Signature of applicant) This application must be submitted at least 21 days prior to the Plan Commission meeting date. Amount paid: \$170,00 \$150 plus \$10 per lot

Review fee: \$150 plus \$10 per lot Amount paid: \$170.00

Scheduled meeting date: \$\int DEC 6, 2017\$

Application accepted by: \$\int Date: \frac{11/15/17}{117}\$

Planning Form No. 53

Established: June 1998

(Revised: January, 2006)

Page 1 of 1 Pages

RESOLUTION APPROVING A TWO-LOT CERTIFIED SURVEY MAP FOR THE PROPERTY LOCATED AT 6108 EAST COUNTY ROAD J

WHEREAS, Section 12.05(1)b of Chapter 12 of the Code of General Ordinances of the City of Beloit entitled "Subdivision and Official Map Ordinance" authorizes the City Plan Commission of the City of Beloit to approve, conditionally approve, or reject any minor subdivision of land within the extraterritorial jurisdiction of the City; and

WHEREAS, the attached two-lot Certified Survey Map (CSM) for the property located at 6108 East County Road J in the Town of Turtle, containing 9.2 acres, more or less, is located within the extraterritorial jurisdiction of the City of Beloit; and

WHEREAS, the City Plan Commission of the City of Beloit has reviewed the attached two-lot Certified Survey Map, which pertains to the following described land:

PART OF LOT 1 OF CERTIFIED SURVEY MAP DOCUMENT NO. 1861603, RECORDED IN VOLUME 33 ON PAGES 30-34, BEING PART OF THE SW ¼ OF THE NE ¼ AND SE ¼ OF THE NW ¼ OF SECTION 2, T. 1 N., R. 13 E., OF THE 4TH P.M., TURTLE TOWNSHIP, ROCK COUNTY, WISCONSIN.

NOW, THEREFORE, BE IT RESOLVED THAT the Plan Commission of the City of Beloit does hereby conditionally approve the attached two-lot Certified Survey Map (CSM) for the property located at 6108 East County Road J in the Town of Turtle, subject to the following condition:

1. The final CSM shall be recorded with the	Rock County Register of Deeds by March 1, 2018.
Adopted this 6 th day of December, 2017.	
	James Faragher, Plan Commission Chairman
ATTEST:	

Julie Christensen,
Community Development Director



REPORT TO THE BELOIT CITY PLAN COMMISSION

Meeting Date: December 6, 2017 Agenda Item: 4 File Number: CSM-2017-21

Applicant: R.H. Batterman and Co.,Owner: Kristin FarwellLocation: 6110 East County Road J

Inc. and Part of the Adjacent Property to

the East

Existing Zoning: A-E, Exclusive Existing Land Use: Agricultural, Total CSM Area: 17.7 Acres

Agricultural District Residential

Request Overview/Background Information:

R.H. Batterman and Co., Inc., on behalf of Kristin Farwell, has submitted an Application for the Review of a Minor Subdivision and a two-lot Certified Survey Map (CSM) for the property located at 6110 East County Road J and part of the adjacent property to the east in the in the Town of Turtle. According to Section 12.05(1)(b) of the Subdivision Ordinance, the Plan Commission may approve, conditionally approve, or reject any minor subdivision of land within the City of Beloit's extraterritorial jurisdiction.

Key Issues:

- The intent of this CSM is to subdivide the subject property into two separate lots, one of which will change its zoning from A-E, Exclusive Agricultural District, to R-R, Rural Residential District.
- Proposed Lot 1 will include 101.11 feet of frontage on East County Rd J and will be approximately 2.6 acres in area. Proposed lot 1 will include an existing single–family dwelling, and its zoning will change from A-E to R-R.
- Proposed Lot 2 will include 101.11 feet of frontage on East County Rd J with a 40 foot wide strip of land dedicated to the public, and will be approximately 15.1 acres in area. The zoning for Lot 2 will remain A-E.
- Proposed Lot 2 will contain portions of land from 6110 East County Rd J and the adjacent property to the east; the portion of land from the property adjacent to 6110 East County Rd J will be a 101.11 foot by 509.28 foot area which is intended to provide Lot 2 with 100 foot of frontage, as required by the Town of Turtle.
- Part of the boundary dividing these two proposed lots will be the centerline of the existing creek which runs through the 6110 E County Road J property.
- The City's Review Agents have reviewed the proposed CSM. Alliant Energy has submitted a request to the applicant for the removal of existing trees for the placement of new utility poles on the future right-of-way.
- The application and proposed CSM are attached for your review.

Consistency with Comprehensive Plan and Strategic Plan:

The subject properties are outside of the Future Land Use Map area and therefore do not have recommended land uses.

Sustainability:

- Reduce dependence upon fossil fuels N/A
- Reduce dependence on chemicals and other manufacturing substances that accumulate in nature N/A
- Reduce dependence on activities that harm life sustaining eco-systems N/A
- Meet the hierarchy of present and future human needs fairly and efficiently N/A

Staff Recommendation:

The Planning & Building Services Division recommends <u>approval</u> of the attached two-lot Certified Survey Map (CSM) for the property located at 6110 East County Road J and part of the adjacent property to the east in the in the Town of Turtle, subject to the following condition:

1. The final CSM shall be recorded with the Rock County Register of Deeds by March 1, 2018.

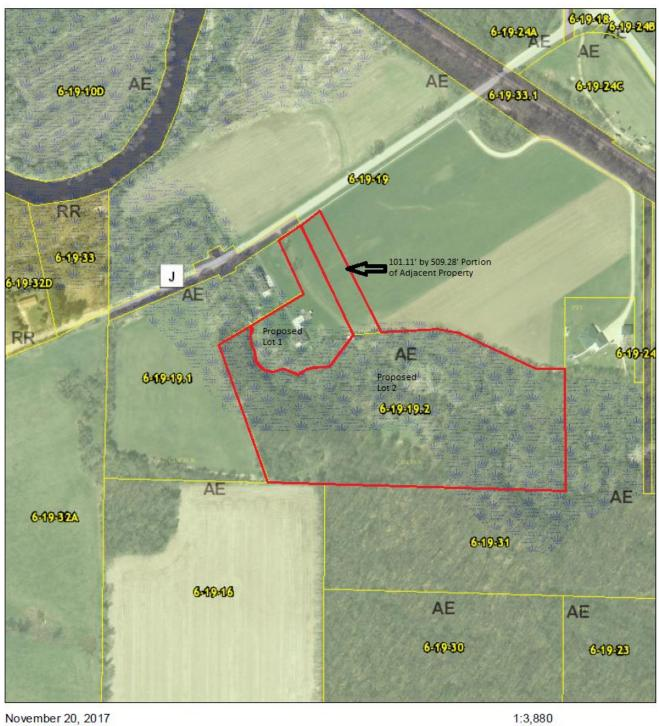
Fiscal Note/Budget Impact: N/A

Attachments: Location & Zoning Map, CSM, Application, and Resolution


Location & Zoning Map

6110 E County Rd J and Part of the adjacent lot to the East

CSM-2017-21





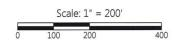


December 6, Staff Report, CSM-2017-21, 6110 E County Rd, 2 Lot CSM (TOT)

PRELIMINARY CERTIFIED SURVEY MAP

OF LOT 2 OF CERTIFIED SURVEY MAP DOCUMENT NO. 1861603, RECORDED IN VOLUME 33 ON PAGES 30-34, AND UNPLATTED LANDS BEING PART OF THE SE 1/4 OF THE NE 1/4 AND THE SW 1/4 OF THE NE 1/4 OF SECTION 2, T. 1 N., R. 13 E., OF THE 4TH P.M., TURTLE TOWNSHIP, ROCK COUNTY, WISCONSIN.





ORDER NO: 32862
BOOK: SEE FILE
FIELD CREW: N/A
DRAWN BY: KJB
DATE: November 7, 2017

FOR THE EXCLUSIVE USE OF: KRISTIN FARWELL (DELONG) 1721 - 310TH STREET SHERRARD, IL 61281

Batterman
engineers surveyors planners
2857 Bartells Drive
608.365.4464
Beloit, Wisconsin 53511
608.365.4464
www.rhbatterman.com



CITY of BELOIT

Neighborhood Planning Division

100 State Street, Beloit, WI 53511 Phone: (608) 364-6700 Fax: (608) 364-6609

	Application	for Review of a Min	or Subdivision
(Ple	ease Type or Print)	F	ile Number: <u> </u>
1.	Address of property: 6110		OF PARCEL 6-19-19
2.	Tax Parcel Number(s):6-	19-19.2 & 6-19-19	
3.	Property is located in (circle	one): City of Beloit or Town of	f:(Turtle;)Beloit; Rock or LaPrairie
In t	the NE Quarter of Section _	2, Township North, I	Range 13 East of the 4th P.M.
4.	Owner of record: Kristin Fai	rwell (DeLong)	Phone: 309-373-1985
	1721 - 310th Street	Sherrard	IL 61281
	(Address)	(City)	(State) (Zip)
5.	Surveyor's name: R.H. Batt	erman & Co., Inc.	Phone: 608-365-4464
	2857 Bartells Drive	Beloit	WI 53511
_	(Address)	(City)	(State) (Zip)
6.		d with this land division is	lot(s).
7.	Total area of land included in	-	
8.	Total area of land remaining	in parent parcel:38.2 Ac	cres
9,	Is there a proposed dedication	on of any land to the City of Bo	eloit? No
10.	The present zoning classifica	tion of this property is:	AE
11.	Is the proposed use permitted		
		d in this zoning district:	RR & AE
	THE FOLLOWING ITEMS	d in this zoning district:	RR & AE TED AND/OR ATTACHED:
	THE FOLLOWING ITEMS Site Assessment Checklis Pre-application meeting;	d in this zoning district:	RR & AE TED AND/OR ATTACHED: CSM is over 5 acres.
	THE FOLLOWING ITEMS A Site Assessment Checklis Pre-application meeting; with City of Beloit Staff.	d in this zoning district: MAY NEED TO BE COMPLE: st; is required if the total area of a pre-application meeting was leading.	RR & AE TED AND/OR ATTACHED: CSM is over 5 acres. held on
	 THE FOLLOWING ITEMS \[\] \[d in this zoning district: MAY NEED TO BE COMPLE: It; is required if the total area of a pre-application meeting was less required by section 12.02(7) of	RR & AE TED AND/OR ATTACHED: CSM is over 5 acres. neld on
	 THE FOLLOWING ITEMS \[\] \[d in this zoning district: MAY NEED TO BE COMPLE it; is required if the total area of a pre-application meeting was less required by section 12.02(7) of al Assessment: as per section 12.	RR & AE TED AND/OR ATTACHED: CSM is over 5 acres. held on
Th according for pur	THE FOLLOWING ITEMS A Site Assessment Checklis Pre-application meeting; with City of Beloit Staff. Developer's Statement; a Phase One Environment: Certified Survey Map: of e applicant's signature below companying documents is true and petition the City Plan Comm	d in this zoning district: MAY NEED TO BE COMPLE It; is required if the total area of a pre-application meeting was less required by section 12.02(7) of al Assessment: as per section 12 ne copy as required by section 1 indicates the information column and correct. The undersigned distribution or City Council for appropriate the information of the council for approximation of the cou	RR & AE TED AND/OR ATTACHED: CSM is over 5 acres. neld on \/\S\/\\\\\\\\\\\\\\\\\\\\\\\\\\\\\\\
The acceptor rule	THE FOLLOWING ITEMS Site Assessment Checklis Pre-application meeting; with City of Beloit Staff. Developer's Statement; a Phase One Environment: Certified Survey Map: one applicant's signature below companying documents is true and petition the City Plan Compose stated herein. The unders ess, and regulations. Signature of applicant)	d in this zoning district: MAY NEED TO BE COMPLE: It; is required if the total area of a pre-application meeting was less required by section 12.02(7) of al Assessment: as per section 12 ne copy as required by section 1 indicates the information contains and correct. The undersigned demission or City Council for appring also agrees to abide by all the contains of the contains o	RR & AE TED AND/OR ATTACHED: CSM is over 5 acres. held on
The acceptance of the second o	THE FOLLOWING ITEMS ITE	d in this zoning district: MAY NEED TO BE COMPLE: It; is required if the total area of a pre-application meeting was less required by section 12.02(7) of al Assessment: as per section 12 ne copy as required by section 1 indicates the information contained and correct. The undersigned demission or City Council for apprigned also agrees to abide by all (Name of applicant) (Name of applicant) intited at least 21 days prior to	RR & AE TED AND/OR ATTACHED: CSM is over 5 acres. neld on
The acceptance of the second o	THE FOLLOWING ITEMS ITE	d in this zoning district: MAY NEED TO BE COMPLE: It; is required if the total area of a pre-application meeting was less required by section 12.02(7) of al Assessment: as per section 12 ne copy as required by section 1 indicates the information contained and correct. The undersigned demission or City Council for apprigned also agrees to abide by all (Name of applicant) (Name of applicant) intited at least 21 days prior to	RR & AE TED AND/OR ATTACHED: CSM is over 5 acres. held on

Planning Form No. 53

Established: June 1998

(Revised: January, 2006)

Page 1 of 1 Pages

RESOLUTION APPROVING A TWO-LOT CERTIFIED SURVEY MAP FOR THE PROPERTY LOCATED AT 6110 EAST COUNTY ROAD J AND PART OF THE ADJACENT PROPERTY TO THE EAST

WHEREAS, Section 12.05(1)b of Chapter 12 of the Code of General Ordinances of the City of Beloit entitled "Subdivision and Official Map Ordinance" authorizes the City Plan Commission of the City of Beloit to approve, conditionally approve, or reject any minor subdivision of land within the extraterritorial jurisdiction of the City; and

WHEREAS, the attached two-lot Certified Survey Map (CSM) for the property located at 6110 East County Road J and part of the adjacent property to the east in the Town of Turtle, containing 17.7 acres, more or less, is located within the extraterritorial jurisdiction of the City of Beloit; and

WHEREAS, the City Plan Commission of the City of Beloit has reviewed the attached two-lot Certified Survey Map, which pertains to the following described land:

PART OF LOT 2 OF CERTIFIED SURVEY MAP DOCUMENT NO. 1861603, RECORDED IN VOLUME 33 ON PAGES 30-34, AND UNPLATTED LANDS BEING PART OF THE SE ¼ OF THE NE ¼ AND SW ¼ OF THE NE ¼ OF SECTION 2, T. 1 N., R. 13 E., OF THE 4TH P.M., TURTLE TOWNSHIP, ROCK COUNTY, WISCONSIN.

NOW, THEREFORE, BE IT RESOLVED THAT the Plan Commission of the City of Beloit does hereby conditionally approve the attached two-lot Certified Survey Map (CSM) for the property located at 6110 East County Road J and part of the adjacent property to the east in the Town of Turtle, subject to the following condition:

1. The final CSM shall be recorded wi	ith the Rock County Register of Deeds by March 1, 2018.
Adopted this 6 th day of December, 2	2017.
	James Faragher, Plan Commission Chairman
ATTEST:	

Julie Christensen,

Community Development Director



REPORT TO THE BELOIT CITY PLAN COMMISSION

Meeting Date: December 6, 2017 Agenda Item: 5 File Number: RPB-2017-09

Request: Conveyance to Wis. DOT Owner: Private Owners (3) Location: 1630 Apex Dr., 2426 Field

Crest Rd, 3001 Chatsworth Dr.

Request Overview/Background Information:

As part of the Interstate Highway 39/90 Reconstruction Project, the Wisconsin Department of Transportation (DOT) is acquiring additional land in order to widen the DOT right of way. The City of Beloit owns utilities within utility easements that will be impacted by the construction. The areas impacted are shown on the attached Transportation Project Plats. This request involves the conveyance of easement rights, with and without relocation of existing utilities.

The sale of land for roadway purposes is required to be referred to and reviewed by the Plan Commission in accordance with Section 62.23(5) of Wisconsin Statutes.

Key Issues:

- The DOT has acquired land from private parties in which the City of Beloit has utility easements. The DOT is seeking to acquire our easements using Conveyance of Rights in Land and a Quit Claim Deed. Some of the utilities in the easements will be relocated and some will be allowed to remain in place.
- The Conveyance of Rights in Land documents (one for sewer and one for water) allow DOT to build over the top of the City's sewer and water utilities that are currently in a utility easement over the property located at 1630 Apex Drive and to leave the utilities in place in the new right-of-way. If the DOT were to require the utilities to move in the future, it would be at their cost. See the Plats labeled "Area 1 Water" and "Area 1 Sewer."
- The Quit Claim Deed gives up the City's utility easement rights completely and relates to an existing sewer main over the properties located at 2426 Field Crest Road (east side of I-90) and 3001 Chatsworth Drive (west side of I-90). The deed relates to the areas in which an existing sanitary sewer will be relocated from the new DOT right-of-way. DOT is paying for the relocation now. Any future relocation of our utility in the current right of way would be the City's cost. See the Plat labeled "Area 2 Sewer."
- The sewer relocation is being paid for by DOT, aside from any system improvements added to the project.
- Agreements for the utility relocations will be coming to the City Council for possible action on December 18, 2017.

Consistency with Strategic Plan:

 Consideration of this request supports Strategic Goal #5 – to create and sustain high quality infrastructure and connectivity.

Sustainability:

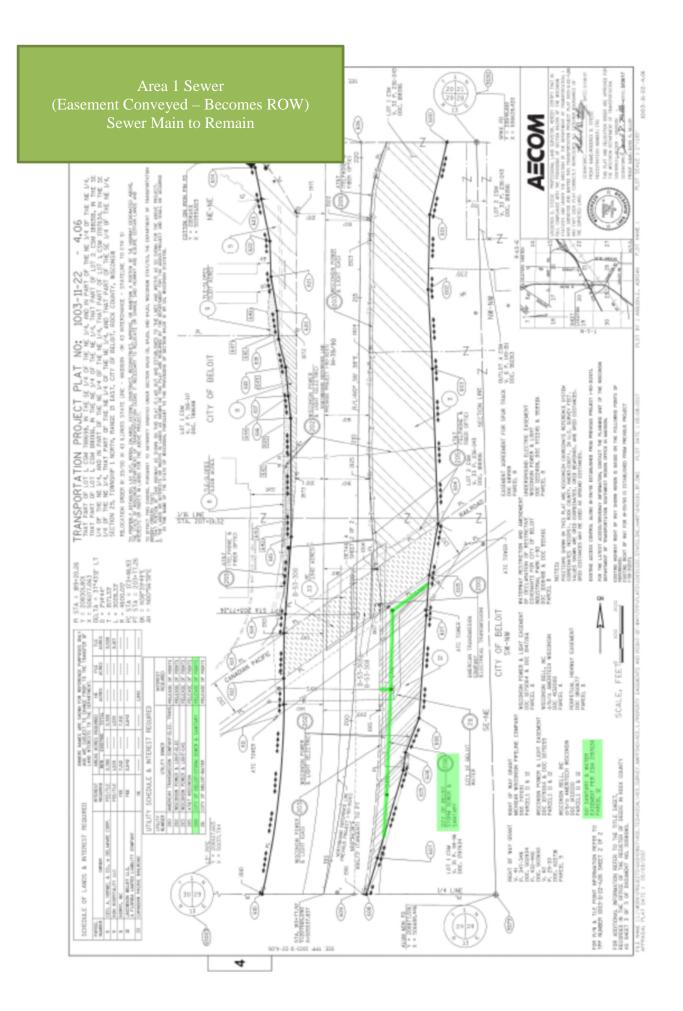
- Reduce dependence upon fossil fuels N/A
- Reduce dependence on chemicals and other manufacturing substances that accumulate in nature N/A
- Reduce dependence on activities that harm life sustaining eco-systems N/A
- Meet the hierarchy of present and future human needs fairly and efficiently N/A

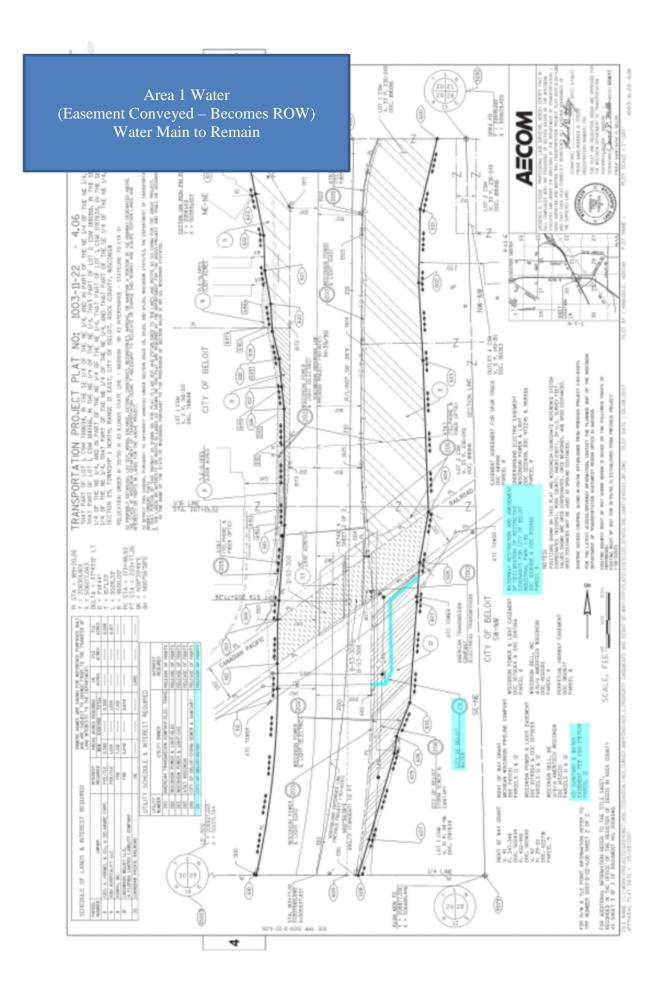
Staff Recommendation:

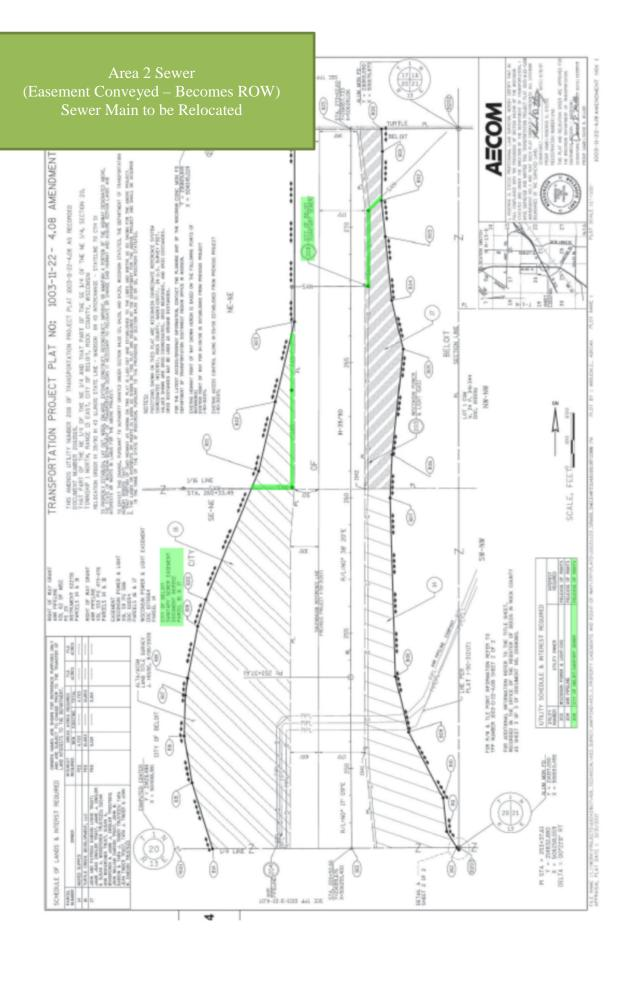
The Planning & Building Services Division recommends <u>approval</u> of the attached Conveyance of Rights in Land documents and Quit Claim Deed relating to existing City utilities within easements over property being acquired as interstate highway right-of-way by the Wisconsin DOT.

Fiscal Note/Budget Impact: N/A

Attachments: Area 1 Sewer Plat, Area 1 Water Plat, Area 2 Sewer Plat, Conveyance of Rights in Land (Area 1 Sewer), Conveyance of Rights in Land (Area 1 Water), and Quit Claim Deed (Area 2 Sewer)







TRANSPORTATION PROJECT PLAT ND: 1003-11-22 - 4.08 AMENDMENT NO: 1

4



REPRESENTATION OF THE PROPERTY OF THE PROPERTY

4

SE				-		٠.	_	-	-	-	-	-	-		_		-					- 10	. 0		-	- 10	-	-
533	Ë	Ė	113.00	~	140.0	i	ż	Ė	2	27.72	î	0.08	0	0			0	Š		0.0	o.	40.0	380.0		3	0.0		22.48. 1
	Ŀ	3.0460.	STINGU.DO	24 head R. (0.)	263750,00	110		ì	9.014	1430.0	0.08-8	9-111-0	247-04.20	7.24.4		0.55.0	9	0.00	3	0.0	0.02.0	1 = 00 a	Ä	MANAGORA . MA	27%rd.i.m2	711067.60	JI keeks. B.	23 4889 38
	900	=	8003	Ant	91018	1	ř	1	E	808	613	-	17	0113	G	25	270	0.1	0110	010	020	877	833	100	A.) -4	874	#1303	240.04

CONVEYANCE OF RIGHTS IN LAND

(Non-Fee Land Interests)

Wisconsin Department of Transportation

Exempt from-filing transfer form s.77.21(1) Wis. Stats.

DT1660 7/2017 s.84.09(1) Wis. Stats.

City of Beloit (sewer utility), GRANTOR, for and in consideration of the sum of one dollar (\$1.00) and other good and valuable consideration, grants and conveys any and all rights and interest which, by virtue of prior title, easement, license, or other legal devices, GRANTOR holds in the land described below to the State of Wisconsin, Department of Transportation, GRANTEE, for the purposes of constructing, operating, and maintaining a public highway and appurtenant facilities on, over, under, or across the said land; provided, however that GRANTOR reserves to itself the subordinate right to cross, traverse, or otherwise occupy said land with its present and future overhead or underground transmission lines, appurtenant facilities, and supporting structures in a manner consistent with the purposes of this conveyance and in a manner which will not interfere with normal highway maintenance and operation; provided, further, that the costs of any relocation or alteration, now or in the future, of the transmission lines, appurtenant facilities, or supporting structures when required by the GRANTEE for any reason, including accommodating future expanded or additional highway facilities on, over, under or across said land, will be paid by the GRANTEE; provided, however, that the costs of such relocation or alteration, or of the installation of new or additional facilities when done at the instance of and for the purposes of the GRANTOR, will be defrayed by the GRANTOR.

This conveyance shall be binding on the GRANTOR, GRANTEE, and their respective successors and assigns.

Other persons having an interest in record in the property: None

Inis	space	IS	reserved	IOI	recording	data
Reti	ım to					

Sean Hadfield, AECOM

Utility Coordinator

WisDOT SW Region Project Office

111 Interstate Blvd

Edgerton WI 53534

Parcel Identification Number/Tax Key Number

Legal Description

All that part of the lands subject to Grantor's easement or interests included in lands acquired for the improvement of IH 39 by the Grantee in:

Parcel 12 of Transportation Project Plat 1003-11-22-4.06, recorded as Document No.2078148, on May 16, 2017, in the Rock County Office of Register of Deeds, Janesville, Wisconsin.

The undersigned certify that this instrument is executed pursuant to a resolution of the Board of Directors (or shareholders, stockholders, or members, if authorized by law) of GRANTOR corporation or cooperative.

Acknowledgement

(Grantor Name)	(Date)
	State of)
(Signature)) ss
(Title)	On the above date, this instrument was acknowledged before me by the named person(s).
(Print Name)	-
(Signature)	(Signature, Notary Public)
(Title)	(Print or Type Name, Notary Public)
(Print Name)	(Date Commission Expires)

CONVEYANCE OF RIGHTS IN LAND

(Non-Fee Land Interests)

Wisconsin Department of Transportation
Exempt from-filing transfer form s.77.21(1) Wis. Stats.
DT1660 7/2017 s.84.09(1) Wis. Stats.

City of Beloit (water utility), GRANTOR, for and in consideration of the sum of one dollar (\$1.00) and other good and valuable consideration, grants and conveys any and all rights and interest which, by virtue of prior title, easement, license, or other legal devices, GRANTOR holds in the land described below to the State of Wisconsin, Department of Transportation, GRANTEE, for the purposes of constructing, operating, and maintaining a public highway and appurtenant facilities on, over, under, or across the said land; provided, however that GRANTOR reserves to itself the subordinate right to cross, traverse, or otherwise occupy said land with its present and future overhead or underground transmission lines, appurtenant facilities, and supporting structures in a manner consistent with the purposes of this conveyance and in a manner which will not interfere with normal highway maintenance and operation; provided, further, that the costs of any relocation or alteration, now or in the future, of the transmission lines, appurtenant facilities, or supporting structures when required by the GRANTEE for any reason, including accommodating future expanded or additional highway facilities on, over, under or across said land, will be paid by the GRANTEE; provided, however, that the costs of such relocation or alteration, or of the installation of new or additional facilities when done at the instance of and for the purposes of the GRANTOR, will be defrayed by the GRANTOR.

This conveyance shall be binding on the GRANTOR, GRANTEE, and their respective successors and assigns.

Other persons having an interest in record in the property: None

'	9
Return to	
Sean Hadfield, AECOM	
Utility Coordinator	

This space is reserved for recording data

WisDOT SW Region Project Office

111 Interstate Blvd

Edgerton WI 53534

Parcel Identification Number/Tax Key Number

Legal Description

All that part of the lands subject to Grantor's easement or interests included in lands acquired for the improvement of IH 39 by the Grantee in:

Parcel 12 of Transportation Project Plat 1003-11-22-4.06, recorded as Document No.2078148, on May 16, 2017, in the Rock County Office of Register of Deeds, Janesville, Wisconsin.

The undersigned certify that this instrument is executed pursuant to a resolution of the Board of Directors (or shareholders, stockholders, or members, if authorized by law) of GRANTOR corporation or cooperative.

Acknowledgement

(Grantor Name)	(Date)
,,	State of
(Signature)) ss. County)
(Title)	On the above date, this instrument was acknowledged before me by the named person(s).
(Print Name)	-
(Signature)	(Signature, Notary Public)
(Title)	(Print or Type Name, Notary Public)
(Print Name)	(Date Commission Expires)

QUIT CLAIM DEED By Utility

(Non-Fee Land Interests)

Wisconsin Department of Transportation
Exempt from-filing transfer form s.77.21(1) Wis. Stats.
DT1661 7/2017 s. 84.09(1) Wis. Stats.

THIS DEED, made by City of Beloit (sewer utility), GRANTOR, a utility authorized to transact business in the State of Wisconsin, quit claims to the State of Wisconsin, Department of Transportation, GRANTEE, all of its title, rights, or interests in and to the lands described, reserving to itself the ownership and title of its facilities or personalties occupying the described lands, and which the GRANTOR, at its own cost and expense will remove from the lands, or will so relocate, change, or alter that they will not interfere with or be interfered with by the normal operation and maintenance of a public highway on the described lands, for the sum of one dollar (\$1.00) and other good and valuable consideration.

Other persons having an interest of record in the property: None

This space is reserved for recording data

Return to

Sean Hadfield, AECOM

Utility Coordinator

WisDOT SW Region Project Office

111 Interstate Blvd

Edgerton WI 53534

Parcel Identification Number/Tax Key Number

Legal Description

All that part of the lands subject to Grantor's easement or interests included in lands acquired for the improvement of IH 39 by the Grantee in:

Parcels 16 and 17 of Transportation Project Plat 1003-11-22-4.08 Amendment 1, recorded as Document No.2092204, on November 21, 2017, in the Rock County Office of Register of Deeds, Janesville, Wisconsin.

GRANTOR, a utility organized and existing under the laws of the State of Wisconsin with its principal place of business at 100 State Street, City of Beloit, County of Rock, State of Wisconsin.

The undersigned certify that this instrument is executed with the full right, power and authority to do so on behalf of Grantor.

Acknowledgement

(Grantor Name)	(Date)
(Signature)	State of)) ss.
(Title)	On the above date, this instrument was acknowledged before me by the named person(s).
(Print Name)	-
(Signature)	(Signature, Notary Public)
(Title)	(Print or Type Name, Notary Public)
(Print Name)	(Date Commission Expires)