# STRAND **ASSOCIATES**<sup>®</sup>

Excellence in Engineering Since 1946

#### **City of Beloit**

## PRAIRIE AVENUE (COUNTY G) ROADWAY IMPROVEMENT PROJECT

(Cranston Road to Huebbe Parkway)

August 2, 2018









#### Welcome and Opening Remarks

#### Jason Dupuis, P.E.

Project Manager City of Beloit (608) 364-6735 DupuisJ@beloitwi.gov

#### Ken Swanson, P.E.

Consultant Project Manager Strand Associates, Inc. (608) 251-4843 ext. 1003 ken.swanson@strand.com



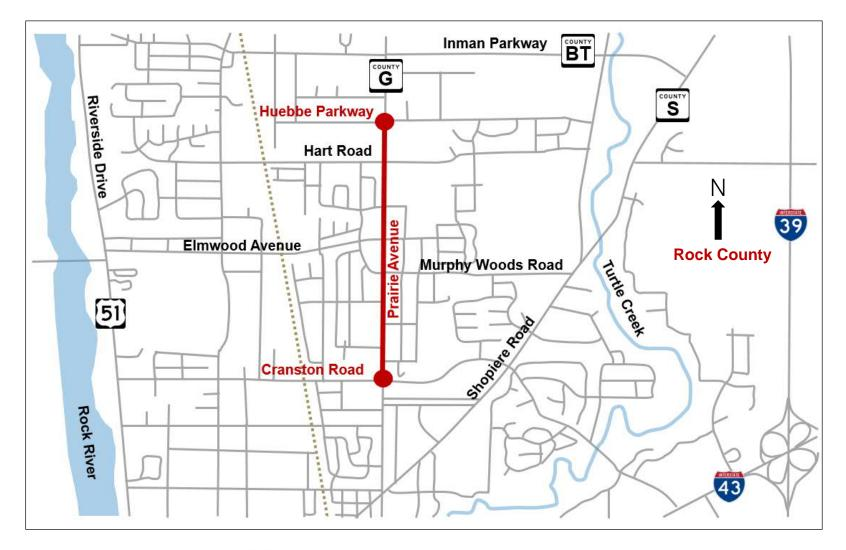
#### Overview

- Project Location and Limits
- Project Purpose and Need
- Proposed Improvements
  - Roadway
  - Multi-Modal Access
  - Traffic Signals
- Temporary Limited Easements
- Construction Staging Overview
- Project Schedule
- Questions



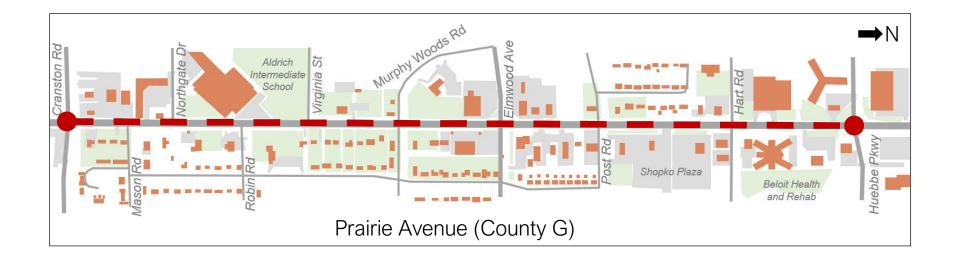


#### **Project Location and Limits**





#### **Project Location and Limits**



- Cranston Road to Huebbe Parkway 1.2 Miles
- City of Beloit, Town of Beloit



### **Project Purpose and Need**

- Purpose
  - Address current pavement distresses
  - Evaluate multi-modal access opportunities
  - Upgrade traffic signal components/timings

#### Need

- Pavement last improved in 1982
- Severe pavement joint failures
- Gaps in the sidewalk facility
- No current bicycle accommodations
- Out of date signal equipment









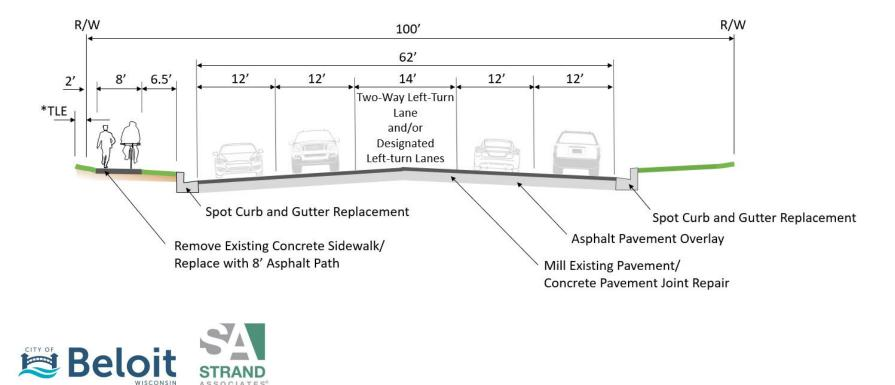
- Pavement
  - Concrete joint repair
  - Spot replacement of concrete pavement and curb and gutter
  - Milling existing concrete pavement
  - Asphalt Overlay







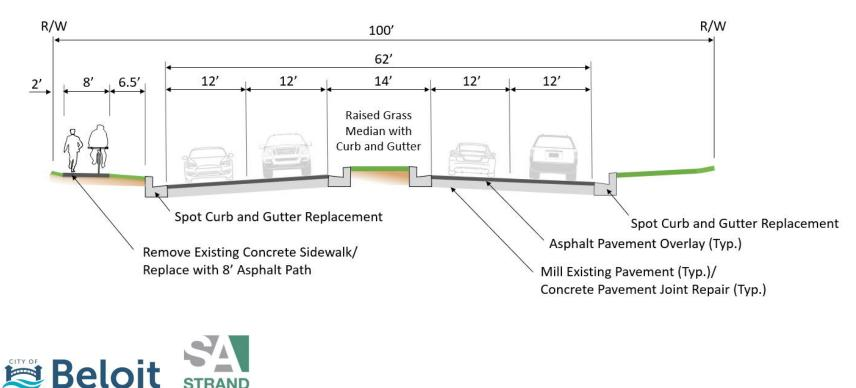
- Pavement
  - Concrete joint repair
  - Spot replacement of concrete pavement and curb and gutter
  - Milling existing concrete pavement
  - Asphalt Overlay



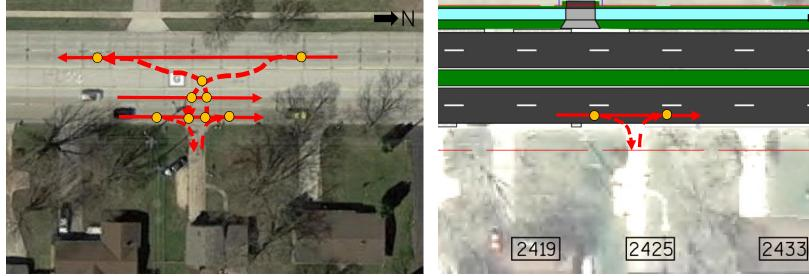
- Median treatment modifications
  - Two-way left-turn lane (TWLTL) markings
  - Designated left-turn lane markings
  - Raised grass median
    - Northgate Drive to Robin Road
    - Virginia Street to Murphy Woods Road
    - Murphy Woods Road to Elmwood Avenue
    - Post Road to Hart Road



- Median treatment modifications
  - Raised grass median
    - Northgate Drive to Robin Road
    - Virginia Street to Murphy Woods Road
    - Murphy Woods Road to Elmwood Avenue
    - Post Road to Hart Road



- Median treatment modifications
  - Raised grass median



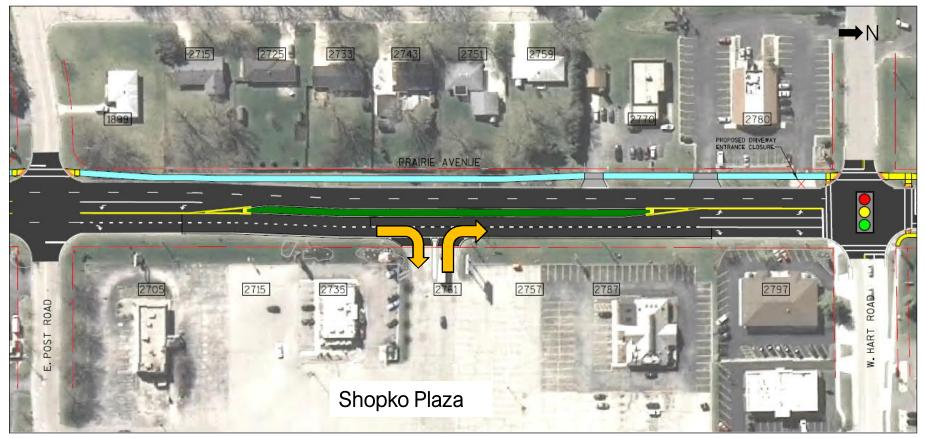
Existing TWLTL Median

Proposed Raised Grass Median

- Right-in/right-out access eliminates left-turn conflicts
- ~72% of crashes at driveways involve a left-turning vehicle



Right-in/right-out at Shopko Plaza entrance

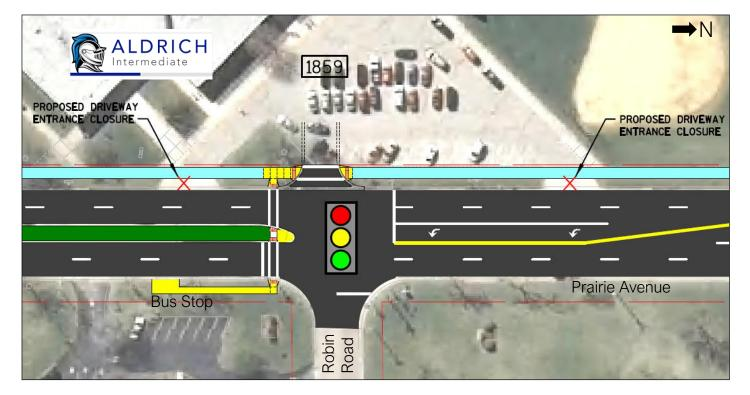


Full Access from Post Road





Robin Road Intersection Improvements



- Reconfigured Aldrich driveway
- Enhanced crosswalk markings
- Median pedestrian refuge



- Pedestrian push buttons
- ADA-compliant curb ramps
- Bus stop pedestrian refuge area

 4- to 3-lane reconfiguration between Hart Road and Huebbe Parkway (one lane in each direction with a center TWLTL)

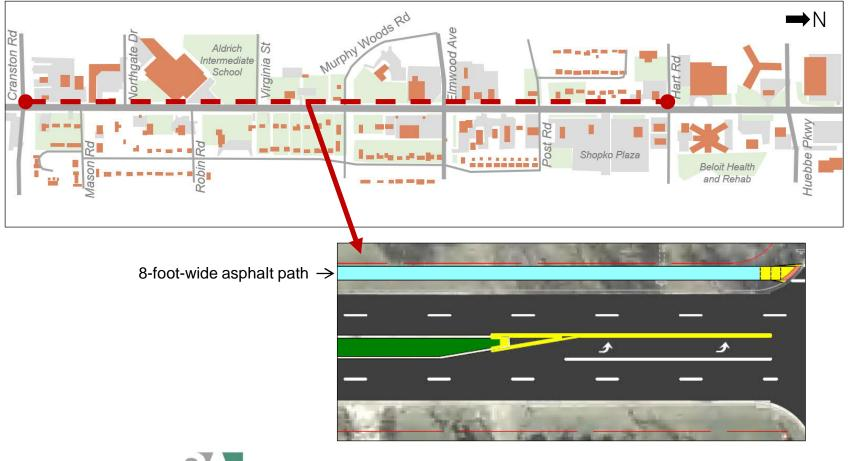




#### **Proposed Improvements – Multi-Modal Access**

Cranston Road to Hart Road –

8-foot-wide asphalt path along west side of Prairie Avenue

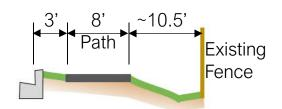




#### **Proposed Improvements – Multi-Modal Access**

Post Road to Hart Road –
Removal of the existing retaining along west side of Prairie Avenue





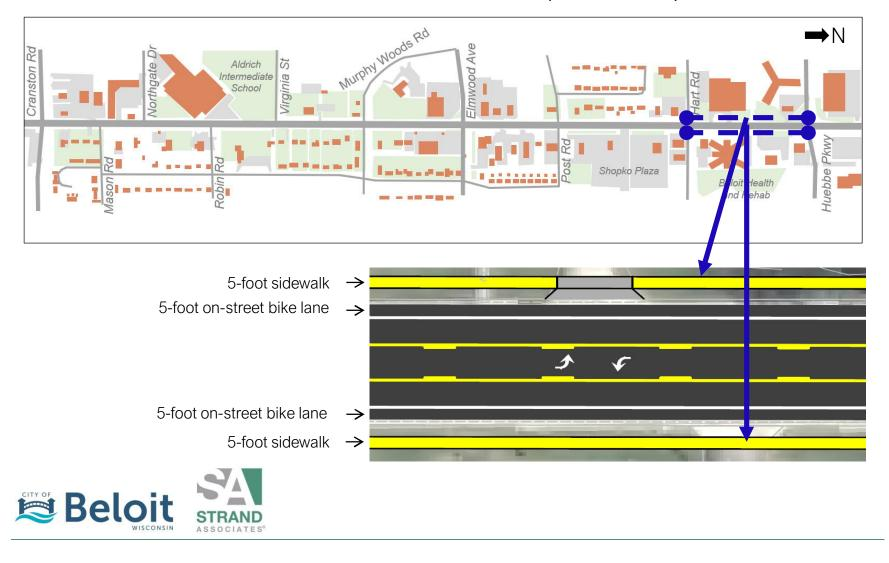
<u>Note</u>: 3' path offset from face-of-curb to edge-of-path allows for construction of drainage swale without retaining wall



#### **Proposed Improvements – Multi-Modal Access**


Hart Road to Huebbe Parkway –

New sidewalk and on-street bike lanes (both sides)



#### **Proposed Improvements – Traffic Signals**

- Traffic Signal Equipment Upgrades
  - New poles/mast arms/signal heads
  - Pedestrian push buttons
  - New signal cabinets
  - Rewiring
  - Video detection
  - Signal retiming

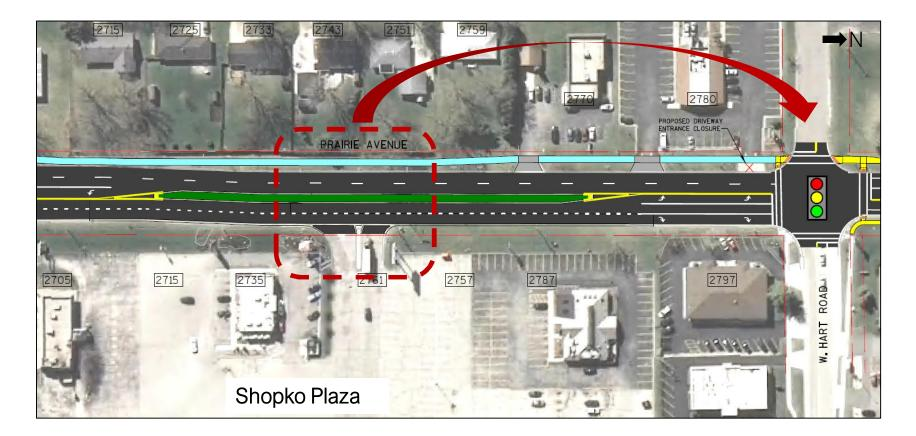






#### **Proposed Improvements – Traffic Signals**

Relocate traffic signal from Shopko Plaza entrance to Hart Road





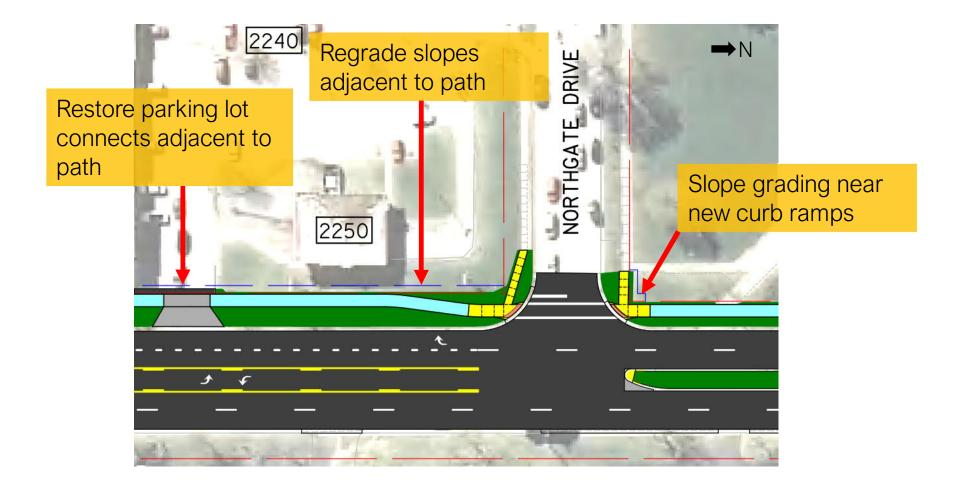
### **Temporary Limited Easements (TLE)**

## • What are TLEs ?

- TLEs are easements purchased from landowners to give contractors a temporary right to enter the property during construction.
- TLEs will terminate upon completion of the project.
- Why are they needed for Prairie Avenue?
  - TLEs are required at spot locations along the corridor to regrade/restore slopes and parking lot connections adjacent to the new path, sidewalk, and curb ramps.



#### **Temporary Limited Easements (TLE)**





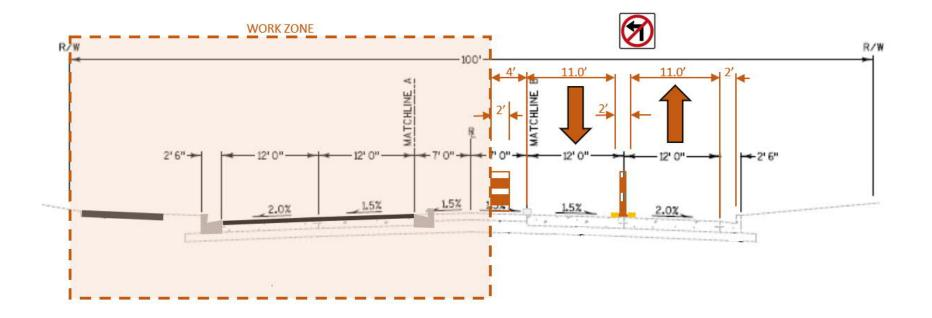
#### **Construction Staging Overview**



- 2019 Construction (Spring/Summer)
- Staged Construction (Open to Thru Traffic)



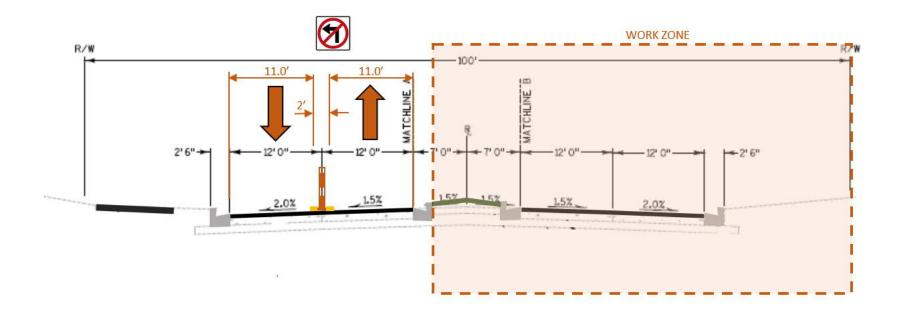
#### **Construction Staging Overview – Stage 1**



- <u>Left-turn movements</u> will be <u>prohibited</u> within the work zone except at spot intersection locations.
- <u>Limited pedestrian access</u> during path construction along west side of Prairie Avenue.



#### **Construction Staging Overview – Stage 2**



- <u>Left-turn movements</u> will be <u>prohibited</u> within the work zone except at spot intersection locations.
- <u>Pedestrian access</u> will be <u>maintained</u> on the new path/sidewalk along the west side of Prairie Avenue.



### **Remaining Project Schedule**


Deliverable	Timeline
Temporary Limited Easement (TLE) Acquisition	Summer/Fall 2018
90% Plans, Spec., Estimate	September 2018
Final Plans, Spec., Estimate	November 2018
Bid Letting	Spring 2019
Construction Starts	Spring 2019



#### **Questions?**

#### Thank you for attending and participating.

Feel free to fill our a project comment form.



Jason Dupuis, P.E. Project Manager City of Beloit (608) 364-6735 DupuisJ@beloitwi.gov



#### Ken Swanson, P.E.

Consultant Project Manager Strand Associates, Inc. (608) 251-4843 ext. 1003 ken.swanson@strand.com

# STRAND **ASSOCIATES**<sup>®</sup>

Excellence in Engineering Since 1946