STATELINE AREA TRANSPORTATION STUDY METROPOLITAN PLANNING ORGANIZATION (SLATS MPO)



Rockton Road Bike Path shown under construction September 2019. ITEP award received in 2014. Illinois 251 Bridge in background currently planned for replacement in 2024.

2020-2023 TRANSPORTATION IMPROVEMENT PROGRAM (TIP)

OCTOBER 28, 2019

SLATS TIP CONTENTS

SLATS TIP CONTENTS	í
Local agency funding provided by:	3
SLATS RESOLUTION 2019-7	2
SUMMARY OF INPUT AND CHANGES	ϵ
BACKGROUND AND PURPOSE	ϵ
EXHIBIT 1 – SLATS MPA and AUA	7
	7
ORGANIZATIONAL STRUCTURE	8
SLATS MPO POLICY BOARD	8
SLATS MPO TECHNICAL ADVISORY COMMITTEE	8
TIP OVERVIEW	g
PERFORMANCE MEASURES	10
PUBLIC PARTICIPATION	21
NOTICE OF TIP DEVELOPMENT TO TRANSIT PROVIDERS	22
TIP PROCESS	22
TIP MODIFICATION AND AMENDMENT	25
TIP PROJECTS	26
MAP 1 – SLATS 2020-2023 PROGRAMMED PROJECTS	28
TABLE 1 – 2020-2023 TRANSPORTATION IMPROVEMENT PROGRAM FUNDED AND PROGRAMME	D
PROJECTS	29
TABLE 1A – 2020-2023 TRANSPORTATION IMPROVEMENT PROGRAM UNFUNDED & ILLUSTRATIV	/Ε
PROJECTS	32
TABLE 2 – CODES AND ACRONYMS FOR USE IN TABLE 1 AND 1A	33
IMPLEMENTATION STATUS	34
TABLE 3 – RECENTLY COMPLETED PROJECTS	34
FINANCIAL PLAN	34
FISCAL CONSTRAINT ASSURANCE	34
TABLE 4 - FISCAL CONSTRAINT TABLE	35
OPERATIONS AND MAINTENANCE	35
TABLE 5 – ANTICIPATED OPERATIONS AND MAINTENANCE EXPENSES BY LOCAL AGENCY	36
EXPEDITED PROJECT SELECTION PROCEDURES	36
ENVIROMENTAL JUSTICE	37
MINORITY POPULATIONS	37
TABLE 6 – SLATS MPA DEMOGRAPHIC PROFILE	38
MAP 2 - SLATS DEMOGRAPHICS AND 2020-2023 PROGRAMMED PROJECTS	40
LOW INCOME HOUSEHOLDS	41
MAP 3 – SLATS CENSUS TRACTS WITH LOWER MEDIAN HOUSEHOLD INCOME THAN COUNTY 202	<u>'</u> 0-
2023 PROGRAMMED PROJECTS	42
EFFORTS TOWARD PROJECT FAIRNESS	43
TRANSPORTATION NEEDS OF EJ POPULATIONS	44
EFFORTS TO EVALUATE THE IMPACTS OF PROJECTS	45
CONCLUSIONS	46
CERTIFICATION	47

2020-2023 TRANSPORTATION IMPROVEMENT PROGRAM

STATELINE AREA TRANSPORTATION STUDY 2400 Springbrook Court Beloit, WI 53511

> T.J. Nee, MPO Coordinator neet@beloitwi.gov 608-364-6702

Agencies represented in the SLATS MPO include the following: Village of Rockton, IL; City of Beloit, Wisconsin; Town of Beloit, WI; Illinois Department of Transportation; Rock County, Wisconsin; Rockton Township, IL; City of South Beloit, IL; Town of Turtle, WI; Winnebago County, IL; and Wisconsin Department of Transportation along with Federal Highway Administration; Federal Transit Administration; Beloit Transit System and Stateline Mass Transit District.

This document was funded in part through grant(s) from the:









This document was prepared with Federal Funds, but does not necessarily reflect the official views or policy of the U.S.

Department of Transportation.

Local agency funding provided by:











ROCKTON TOWNSHIP

SLATS RESOLUTION 2019-7

APPROVAL OF THE 2020-2023 TRANSPORTATION IMPROVEMENT PROGRAM

WHEREAS, the Stateline Area Transportation Study is the Metropolitan Planning Organization for the Beloit (WI-IL) Urbanized Area, and the Policy Board has the responsibility to direct, coordinate, and administer the transportation planning process in the urbanized area; and

WHEREAS, the Federal Highway Administration and Federal Transit Administration, 23 U.S.C. 134 and 49 U.S.C. 5303-5306, have determined the necessity for the 2020-2023 Transportation Improvement Program; and

WHEREAS, the Policy Board has reviewed the transportation projects programmed in the 2020-2023 Transportation Improvement Program and finds it consistent with the projects in the Transportation Plan; and

WHEREAS, in accordance with 23 CFR 450.334(a) SLATS hereby certifies that the metropolitan transportation planning process is addressing major issues facing the metropolitan planning area and is being conducted in accordance with all applicable requirements of:

§ 450.336 Self-certifications and Federal certifications.

- (a) For all MPAs, concurrent with the submittal of the entire proposed TIP to the FHWA and the FTA as part of the STIP approval, the State and the MPO shall certify at least every 4 years that the metropolitan transportation planning process is being carried out in accordance with all applicable requirements including:
 - (1) 23 U.S.C. 134, 49 U.S.C. 5303, and this subpart;
 - (2) In nonattainment and maintenance areas, sections 174 and 176(c) and (d) of the Clean Air Act, as amended (42 U.S.C. 7504, 7506(c) and (d)) and 40 CFR part 93;
 - (3) Title VI of the Civil Rights Act of 1964, as amended (42 U.S.C. 2000d-1) and 49 CFR part 21;
 - (4) <u>49 U.S.C. 5332</u>, prohibiting discrimination on the basis of race, color, creed, national origin, sex, or age in employment or business opportunity;
 - (5) Section 1101(b) of the FAST Act (<u>Pub. L. 114-357</u>) and <u>49 CFR part 26</u> regarding the involvement of disadvantaged business enterprises in DOT funded projects;
 - (6) <u>23 CFR part 230</u>, regarding the implementation of an equal employment opportunity program on Federal and Federal-aid highway construction contracts;
 - (7) The provisions of the Americans with Disabilities Act of 1990 (42 U.S.C. 12101 et seq.) and 49 CFR parts 27, 37, and 38;
 - (8) The Older Americans Act, as amended (42 U.S.C. 6101), prohibiting discrimination on the basis of age in programs or activities receiving Federal financial assistance;
 - (9) Section 324 of title 23 U.S.C. regarding the prohibition of discrimination based on gender; and

(10) Section 504 of the Rehabilitation Act of 1973 (29 U.S.C. 794) and 49 CFR part 27 regarding discrimination against individuals with disabilities.

WHEREAS, the SLATS Policy Board and Technical Advisory Committee have reviewed the TIP with regard to Federal fiscal constraint requirements and assure, to the best of their knowledge, that:

- All cost estimates for all projects programmed in this TIP are reasonably accurate based on accepted construction cost estimating practices, and where appropriate, have considered inflation for projects in the out years;
- 2. The States have assured that all Federal funds paired with projects in this TIP are available or reasonably expected to be available for those projects; and
- 3. Projects for which funding is not available are conspicuously identified as illustrative projects.

NOW, THEREFORE, BE IT RESOLVED that the Policy Board of the Stateline Area Transportation Study approves this **2020-2023 Transportation Improvement Program** and directs the staff to submit this document to the Federal Highway Administration, Federal Transit Administration and the Wisconsin and Illinois Departments of Transportation.

Approved this 28th Day of October, 2019

_

Chair, SLATS Policy Board

ATTESTS:

SUMMARY OF INPUT AND CHANGES

The Draft 2020-2023 TIP was published September 27, 2019. A public open house on the TIP was held on October 14, 2019 at the Beloit Public Library during the 30-day public review period. In addition to minor edits, changes reflected in the Final TIP include:

- The addition of two (2) preservation projects. The first by the State of Wisconsin for a mill and overlay of STH 67 from Gateway Boulevard to STH 140. P.E. is planned in 2020 with construction planned in 2026, potentially 2024. The second for utility adjustments related to the planned IL-2 reconstruction from 0.4 miles north of Latham Road to 0.8 miles north of Roscoe Road. Maps have been updated accordingly. Note that R.O.W and reconstruction costs for the Illinois 2 projects will be amended into the 2020 TIP at a future SLATS meeting following a 30-day public review period. Placeholders have been added to the TIP Table, but funding has not.
- The Illinois 75 bridge replacement project TIP number has been changed to IL-20-010 in the Final TIP.
- Estimated operations and maintenance (O&M) expenses for each municipality within SLATS if available have been included.
- 2020 TAM targets for Wisconsin not available at the time of publishing the Draft TIP were added to the Final TIP (2020 TAM targets for Illinois were included in the Draft).
- The Fiscal Constraint table was updated and includes a new source of funding (STP-FLEX) which is being used on the newly added STH 67 project.

Input and discussion topics include:

- Discussion of the missing bicycle link between Beloit and Janesville through Big Hill Park. Options discussed include a sidepath along Afton Road from Big Hill Park to the on-street system south of Newark Road. This relatively small missing link is a key piece of a regional, bi-state bike system that could link the Ice Age Trail to Illinois bikeway systems.
- Discussion of the 1/39-90 and I-43 interchange reconstruction schedule.

BACKGROUND AND PURPOSE

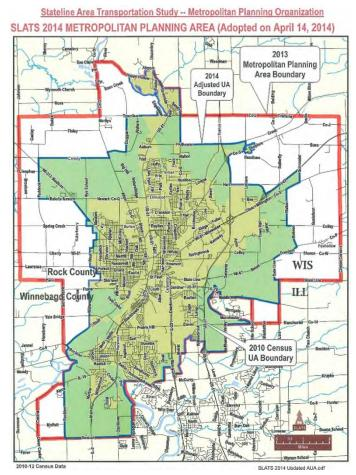
The Stateline Area Transportation Study (SLATS) established in 1974, is the federally designated Metropolitan Planning Organization (MPO) for the Beloit urbanized area (as defined by the US Census Bureau). SLATS spans the state line and includes portions of Wisconsin and Illinois. The purpose of an MPO is to conduct a federally mandated, 3-C (continuing, cooperative and comprehensive) intergovernmental transportation planning process for all urbanized areas over 50,000 in population. The SLATS MPO Metropolitan Planning Area (MPA) comprises more than 100 square miles and has a total population of nearly 69,000.

The SLATS MPO is required to develop and update a Long Range Transportation Plan (LRTP) every five years, a Unified Work Program every year, and a four-year Transportation Improvement Program (TIP), which SLATS updates every year. All federally-funded transportation projects in the MPA must be included in the TIP. The TIP must also include all regionally significant transportation improvements funded by the States and local governments. The TIP must be approved by the MPO Policy Committee and approved by both the State of Wisconsin and State of Illinois Departments of Transportation prior to receiving the Federal Highway Administration's (FHWA) and Federal Transit Administration's (FTA) acceptance.

The MPO's planning process must consider the safe and efficient movement of people, services and freight by all modes of travel including streets and highways, public transportation, commuter railways, bicycle and pedestrian as well as intermodal connections for freight and passengers between ground transportation, airports, and railroads. An overarching goal of the transportation system is to encourage harmonious community interaction while protecting the aesthetic and ecological features of the physical environment. The TIP furthers that goal by coordinating and prioritizing all major transportation improvements in the MPA over the next four plus years. Prioritization of projects is based on the following objectives:

- Maximize the cost-effectiveness of transportation system investments
- Promote the development and integration of non-motorized transportation modes
- Improve the mobility of all persons, regardless of social and economic status or physical or mental conditions
- Improve overall safety of the transportation system
- Increase auto and public transit occupancy rates
- Minimize vehicle-miles of travel
- Minimize fuel consumption
- Limit air, noise and water pollution
- Reduce congestion
- Minimize environmental disruptions

EXHIBIT 1 – SLATS MPA and AUA



ORGANIZATIONAL STRUCTURE

The SLATS MPO is directed and governed by a Policy Committee (see below) and includes representation from the City of Beloit, Town of Beloit, Town of Turtle and Rock County in Wisconsin, and the City of South Beloit, Village of Rockton, Rockton Township, and Winnebago County in Illinois. Representation on the Policy Committee also includes the Wisconsin Department of Transportation (WisDOT) and the Illinois Department of Transportation (IDOT).

A Technical Advisory Committee (see below) that includes public works officials, engineers, planners and administrators from the member municipalities and counties, as well as local public transit representatives (Beloit Transit System and Stateline Mass Transit District) advise the Policy Committee on transportation issues of a regional nature. Additional non-voting members are listed below as well, and include FHWA, FTA, WisDOT, IDOT, adjacent MPOs and non-member municipalities with lands included in the SLATS MPA.

The City of Beloit is the lead agency for SLATS and the City of Beloit Engineering Division provides the staff support for the administration of the MPO. SLATS is funded by annual grants or awards from the Federal Highway Administration, the Federal Transit Administration, the States of Illinois and Wisconsin and funding from most of the local governments represented on the Policy Committee.

The SLATS Policy and Technical Advisory Committees include the following chief elected officials/members (or duly appointed representatives). Note that these positions are outlined in the MPO's bylaws most recently updated in 2015.

SLATS MPO POLICY BOARD

1.	City of Beloit Council President or designee	Nancy Forbeck
2.	City of South Beloit Mayor	Ted Rehl
3.	Village of Rockton President (Policy Board Chair)	Dale Adams
4.	Town of Beloit Chair	Tammy Maegli
5.	Town of Turtle Chair	Roger Anclam
6.	Rockton Township Chair	
7.	Rock County Board Chair	Alan Sweeney
8.	Winnebago County Board Chair	Frank Haney
9.	SW Region Planning Chief Wisconsin Dept. of Transportation (WisDOT)	Stephen Flottmeyer
10.	Region 2 Engineer Illinois Dept. of Transportation (IDOT)	Masood Ahmad

SLATS MPO TECHNICAL ADVISORY COMMITTEE

The Technical Advisory Committee currently consists of one voting representative from each of the following agencies:

The City of Beloit Public Works Department
 The City of Beloit Engineering Division
 The City of Beloit Community Development Department
 Drew Pennington

4. The Winnebago County Planning Department

5. The Winnebago County Highway Department6. The Rock County Planning Department7. The Rock County Highway Department

8. The Town of Beloit*
9. The Town of Turtle*
10. The Village of Rockton*
11. The City of South Beloit*
12. The Beloit Transit System (BTS)

13. The Stateline Mass Transit District (SMTD)14. SW Region Designated Representative WisDOT

15. District 2 Designated Representative IDOT

Joe Vanderwerff
Colin Byrnes
Duane Jorgenson
Frank McKearn
Dave Bomkamp
Tricia Diduch
Jeff Reininger
Teri Downing
Sharon Hecox
Tom Koprowski
Rob Bates

*May include a designated public works, engineering, highway, planning or similar representative

Non-voting membership is extended to:

1. The Federal Highway Administration, Wisconsin Representative

2. The Federal Highway Administration, Illinois Representative

3. FTA Region 5 Chicago Representative

4. District 2 Bureau of Urban Program Planning IDOT

5. Central Planning Office for WisDOT

6. Janesville Area Metropolitan Planning Organization (JAMPO)

7. Rockford Metropolitan Agency for Planning (RMAP)

8. Village of Roscoe

9. Roscoe Township

10. Town of Rock

Mary Forlenza
Mitch Batuzich
John Donovan
Evan Gross (WI)
Anthony Greep (IL)
Doug Delille
Megan Zielke
Alexander Brown

Sydney Turner

TIP OVERVIEW

The TIP is the result of a comprehensive, coordinated, and continuing urban transportation planning process encompassing the entire Metropolitan Planning Area (MPA). The TIP is developed by the MPO in cooperation with States, public transit operators and local communities. The TIP lists all programmed projects in the SLATS MPA that are to be federally funded under Title 23 U.S.C. and 49 U.S.C., and may include projects to be funded entirely with state or local funds. Each community within the MPO is requested annually to submit a list of proposed transportation projects to be included in the TIP. SLATS locally approves the TIP and forwards it to state and federal agencies. The Governors or their designees approve the TIP, which is then made part of the State Transportation Improvement Program (STIP).

The TIP is a constantly evolving listing of short and mid-range improvements aimed at achieving a balanced and responsive transportation system for the MPA. All improvements in the TIP must be consistent with and flow from the LRTP and reflect investment priorities. The LRTP addresses improvements that are needed in the next 25-30 years and the public can help determine projects and priorities in that document

as well. There must also be a firm commitment to fund and implement all listed projects, especially those listed in the first year. However, because priorities and other factors can change, the TIP is a flexible and amendable document. That said the TIP must be fiscally/financially constrained. This means that projects cannot be included that do not have a reasonable chance of being funded unless they are specifically noted as unfunded "illustrative" projects. The TIP must also include the use of an inflation factor (currently 1.56%) to inflate costs in the out years (beyond 2020). This inflation factor (provided by WisDOT) is based on the average change in the Consumer Price Index over the previous 10 years. This inflation factor is not intended to capture increases in individual cost items. Those increases should be reflected in the individual project cost estimates as they are updated annually.

PERFORMANCE MEASURES

MAP-21 and FAST ACT require incorporation of Performance-Base Planning and Programming (PBPP) in development of the Metropolitan Planning Organization (MPO) Long-Range Transportation Plans (LRTP) and Transportation Improvement Plans (TIP). The Statewide and Nonmetropolitan Transportation Planning Metropolitan Transportation Planning Final Rule further defined the TIP shall include, to the maximum extent practicable, a description of the anticipated effect of the TIP toward achieving the 23 CFR 490 performance measures targets identified in the metropolitan transportation plan, linking investment priorities to those performance targets (23 CFR 450.326(d)).

SLATS continues to work with local, State and federal partners to implement a performance based decision making process consistent with FAST Act (previously MAP-21) performance measures described in this section. SLATS will incorporate these measures and targets into future LRTP updates, and into other transportation related planning activities including this annual Transportation Improvement Program (TIP), under guidance, timelines and processes established in cooperation with WisDOT, IDOT, FHWA, FTA and local public transit agencies.

The FAST Act identifies seven national goal areas and requires DOTs and MPOs to develop a performance-based approach to support the national goals. As part of this process, USDOT in consultation with state DOTs, MPOs, and other stakeholders are establishing performance measures corresponding to the national goals. State DOTs and MPOs are free to identify additional measures, but all statewide transportation plans and LRTP's will need to address the performance measures and targets associated with those measures, at a minimum. Moreover, state DOTs, MPOs, and public transportation service providers are required to establish performance targets and to coordinate development of these targets to ensure consistency. The following table displays national goals and performance measure assessment areas.

23 USC 150: National performance measure goals are:

- Safety To achieve a significant reduction in traffic fatalities and serious injuries on all public roads
- Infrastructure Condition To maintain the highway infrastructure asset system in a state of good repair
- Congestion Reduction To achieve a significant reduction in congestion on the National Highway System
- System Reliability To improve the efficiency of the surface transportation system

- Freight Movement and Economic Vitality To improve the national freight network, strengthen the ability of rural communities to access national and international trade markets, and support regional economic development.
- **Environmental Sustainability** To enhance the performance of the transportation system while protecting and enhancing the natural environment
- Reduced Project Delivery Delays To reduce project costs, promote jobs and the economy, and
 expedite the movement of people and goods by accelerating project completion through
 eliminating delays in the project development and delivery process, including reducing regulatory
 burdens and improving agencies' work practices
 https://www.fhwa.dot.gov/tpm/about/goals.cfm

MAP-21/Fast Act Performance Measures as established in 49 USC 625 and 23 CFR 490 are:

Transit

- Rolling Stock: The percentage of revenue vehicles (by type) that exceed the useful life benchmark (ULB).
- o Equipment: The percentage of non-revenue service vehicles (by type) that exceed the ULB.
- o Facilities: The percentage of facilities (by group) that are rated less than 3.0 on the Transit Economic Requirements Model (TERM) Scale.
- o Infrastructure: The percentage of track segments (by mode) that have performance restrictions. Track segments are measured to the nearest 0.01 of a mile.

Safety

- Number of fatalities
- o Fatalities per 100 million vehicle miles traveled
- Number of serious injuries
- o Serious injuries per 100 million vehicle miles traveled
- Number of non-motorized fatalities and non-motorized serious injuries

Infrastructure

- o Percentage of pavements of the Interstate System in Good condition
- o Percentage of pavements of the Interstate System in Poor condition
- o Percentage of pavements of the non-Interstate NHS in Good condition
- Percentage of pavements of the non-Interstate NHS in Poor condition
- Percentage of NHS bridges classified as in Good condition
- o Percentage of NHS bridges classified as in Poor condition

System Performance on NHS

- o Interstate Travel Time Reliability Measure: Percent of person-miles traveled on the Interstate that are reliable
- Non-Interstate Travel Time Reliability Measure: Percent of person-miles traveled on the non-Interstate NHS that are reliable

Freight Movement

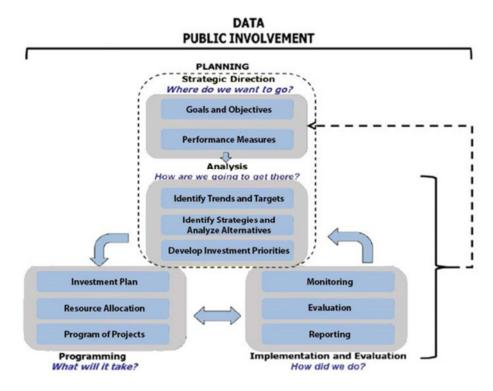
- o Freight Reliability Measure: Truck Travel Time Reliability (TTTR) Index
- CMAQ Congestion Reduction (CMAQ measures and targets do not apply, as SLATS is not within a non-attainment area for air pollution)
 - Peak Hour Excessive Delay(PHED) Measure: Annual Hours of Peak Hour Excessive Delay (PHED) Per Capita
 - Non-Single Occupancy Vehicle Travel (SOV) Measure: Percent of Non-Single Occupancy Vehicle (SOV) Travel
 - o Emissions Measure: Total Emission Reductions

SLATS Performance-Based Planning and Programming Processes

Prior to MAP-21, the SLATS 2011 LRTP incorporated transportation system performance indicators into the long range transportation planning process in an effort to 1) summarize transportation facilities and services within the MPA, 2) describe how those services or facilities change over time and 3) attempt to evaluate the effectiveness or efficiency of the services or facilities in serving the transportation needs of the community. This evaluation included 5 aspects of the transportation system:

- 1. The physical condition of the roadway system
- 2. Safety aspects of the transportation system
- 3. The extent, effectiveness and efficiency of the area's public transit services
- 4. The effects of transportation on the environment
- 5. The extent of the availability of transportation alternatives to motorized travel

The current 2016 SLATS LRTP builds on those efforts and moves toward a performance based decision making process consistent with FAST Act (previously MAP-21) performance measures. At the time this LRTP was developed, the FHWA and State DOTs were in the process of establishing performance measure guidelines. The 2040 LRTP begins to establish the foundation for identifying performance measures that will eventually include specific targets/dates. Addressing performance measures and targets in the LRTP will occur as needed in accordance with future updates. Even so, the SLATS 2016 LRTP recognizes that more and more public agencies are using performance measurements to track their progress against defined goals and objectives and are reporting results to internal and external stakeholders and partners. Also, the SLATS LRTP identifies a performance-based planning framework, a strategic approach that uses performance data to support decisions to help achieve desired performance outcomes while reflecting local needs and priorities. The following figure displays the key elements of a performance-based transportation plan.



Source: FHWA Performance-based Planning and Programming Guidebook, Page IV.

According to FHWA, transportation performance management is a "strategic approach that uses system information to make investment and policy decisions to achieve national performance goals." The key elements of the performance-based planning process include:

- National Goals Seven national goal areas are codified in legislation.
- Performance Measures USDOT has established a limited set of performance measures with input through the rulemaking process. State DOTs and MPOs are free to adopt additional locally defined performance measures and targets.
- Performance Targets State DOTs and MPOs set targets through a coordinated process that also includes transit service providers.
- Performance Plans The performance-based planning process should be carried forward through
 the project selection process and linked to the fiscally constrained TIP developed at both the
 statewide and the metropolitan level. Federal legislation strengthens the link between investment
 priorities and performance outcomes, as both the Statewide TIP and Metropolitan TIP are now
 required to describe the anticipated effect of transportation system investments in making
 progress toward the targets.
 - Additional performance plans now required under Federal legislation that are germane to MPOs include: Metropolitan System Performance Report (included as part of the LRTP); Transit Asset Management Plan; and the Congestion Mitigation and Air Quality Improvement Program (CMAQ) Performance Plan.
- Target Achievement State DOT and MPO planning processes are intended to guide program and project selection to make progress toward the achievement of targets.
- Special Performance Rules Special rules apply to the performance elements related to safety (high-risk rural roads, older drivers, and pedestrians), Interstate Pavement Condition, and National Highway System Bridge Condition.
- Performance Reporting State DOTs and MPOs must report to USDOT on progress toward achieving targets and USDOT will assess such progress.

Current MPO Performance Measures

As noted, for the past several years, SLATS has incorporated transportation system performance indicators into long range transportation planning processes in an attempt to assess:

- 1. The physical condition of the roadway system
- 2. Safety aspects of the transportation system
- 3. The extent, effectiveness and efficiency of the area's public transit services
- 4. The effects of transportation on the environment
- 5. The extent of the availability of transportation alternatives to motorized travel

More information can be found in the SLATS Long-Range Transportation Plan(s) located in the SLATS folder of the Document Center at www.beloitwi.gov.

Now that specific performance measures have been defined at the federal level, and targets are being established at the State level, the MPO's performance-based approach to transportation decision-making and the development of transportation plans, including the integration of performance targets into the planning process to identify needed transportation improvements and inform project selection is being refined and will continue to evolve.

SLATS, along with other MPOs will establish performance targets coordinated with the State(s) and public transportation providers no later than 180 days after the date the State or public transportation provider establishes performance targets. This TIP begins to make progress toward achieving those identified performance targets by including, to the maximum extent practicable, a description of the anticipated effect of the TIP toward achieving the performance measures, and targets established thus far by the MPO, linking investment priorities to those performance targets.

SLATS Safety Performance Measures and Targets (PM1)

The first set of performance measures and related targets that the States and MPOs were required to address under MAP-21 and the FAST ACT are related to **Safety**. The States established their first set of safety targets in 2017, followed by MPOs (within 180 days). In February 2018, SLATS adopted separate resolutions in support of Safety targets established by both WisDOT and IDOT, and typically updates those targets by resolution each October. The current resolution to support WisDOT targets effectively agrees to plan and program projects for the Wisconsin portion of the SLATS MPO Metropolitan Planning Area (MPA) so that they contribute toward the accomplishment of WisDOT's calendar year 2020 HSIP target(s) for the following performance measures:

Number of fatalities – 564.7,
Rate of fatalities – 0.888 per 100 million vehicle miles traveled
Number of serious injuries – 2,907.0,
Rate of serious injuries – 4.585 per 100 million vehicle miles traveled, and
Number of non-motorized fatalities and non-motorized serious injuries – 344.7

The current resolution to support IDOT targets effectively agrees to plan and program projects for the Illinois portion of the SLATS MPO Metropolitan Planning Area (MPA) so that they contribute toward the accomplishment of IDOT's calendar year 2020 HSIP target(s) for the following performance measures

Number of fatalities – 985.0,
Rate of fatalities – 0.91 per 100 million vehicle miles traveled
Number of serious injuries – 11,668.7,
Rate of serious injuries – 10.80 per 100 million vehicle miles traveled, and
Number of non-motorized fatalities and non-motorized serious injuries – 1,456.2

Safety Targets are updated annually by each State, and SLATS will subsequently adopt or modify those targets within 180 days, and incorporate those updates into the TIP as needed. The 2020 Safety Targets were adopted in October 2019 ahead of the February 2020 deadline, and included in the 2020 TIP. We anticipate including 2021 Safety Targets in the 2021-2024 TIP in fall 2020.

SLATS NHS Pavement and Bridge Conditions Measures and Targets (PM2)

In addition to Safety Targets, the first set of PM2 targets for 2019/21 (WI) and 2020/22 (IL) related to NHS Pavement and Bridge Conditions were established by WisDOT and IDOT in May 2018. MPOs were subsequently required to establish 2-year and 4-year targets for each of the six NHS PM2 performance measures by either agreeing to plan and program projects so that they contribute to the accomplishment of the State's PM2 target(s) or commit to quantifiable PM2 target(s) for the

metropolitan planning area. SLATS agreed to plan and program projects so that they contribute toward the accomplishment of WisDOT's and IDOT's 2-year and 4-year PM2 target(s) in October, 2018. The current PM2 measures and targets SLATS adopted per each State are listed below:

Wisconsin

Measure	2-Year Target (2019)	4-Year Target (2021)
Interstate – Percentage pavements in "Good" condition	N/A	≥45%
Interstate – Percentage pavements in "Poor" condition	N/A	≤5%
Non-Interstate NHS – Percentage pavements in "Good" condition	≥20%	≥20%
Non-Interstate NHS – Percentage pavements in "Poor" condition	≤12%	≤12%
Percentage of NHS bridges by deck area in "Good" condition	≥50%	≥50%
Percentage of NHS bridges by deck area in "Poor" condition	≤3%	≤3%

Illinois

Measure	2-Year Target (2020)	4-Year Target (2022)
Interstate – Percentage pavements in "Good" condition	65%	65%
Interstate – Percentage pavements in "Poor" condition	≤5%	≤5%
Non-Interstate NHS – Percentage pavements in "Good" condition	27%	27%
Non-Interstate NHS – Percentage pavements in "Poor" condition	6%	6%
Percentage of NHS bridges by deck area in "Good" condition	28%	27%
Percentage of NHS bridges by deck area in "Poor" condition	13%	14%

SLATS System Reliability Measures and Targets (PM3)

At the same time, in addition to NHS Pavement and Bridge Conditions Measures and Targets, the first set of PM3 targets for 2019/21 (WI) and 2020/22 (IL) related to System Reliability were established by

WisDOT and IDOT in May 2018. MPOs were subsequently required to establish 2-year and 4-year targets for each of the three required NHS PM3 performance measures by either agreeing to plan and program projects so that they contribute to the accomplishment of the State's PM3 target(s) or commit to quantifiable PM3 target(s) for the metropolitan planning area (Wisconsin and Illinois MPOs outside of the Milwaukee Urbanized Area, the Chicago Urbanized Area and otherwise outside of non-attainment or maintenance areas have three PM3 performance measures and related targets to adopt). SLATS agreed to plan and program projects so that they contribute toward the accomplishment of WisDOT's and IDOT's 2-year and 4-year PM3 target(s) in October, 2018. The current PM3 measures and targets SLATS adopted per each State are listed below:

Wisconsin

Measure	2-Year Target (2019)	4-Year Target (2021)
Travel Reliability – Percent of person-miles traveled that are reliable on the Interstate	94.0%	90.0%
Travel Reliability – Percent of person-miles traveled that are reliable on the Non-Interstate NHS	N/A	86.0%
Freight Reliability – Truck Travel Time Reliability Index on the Interstate	1.40	1.60

Illinois

Measure	2-Year Target (2020)	4-Year Target (2022)
Travel Reliability – Percent of person-miles traveled that are reliable on the Interstate	79.0%	77.0%
Travel Reliability – Percent of person-miles traveled that are reliable on the Non-Interstate NHS	85.3%	83.3%
Freight Reliability – Truck Travel Time Reliability Index on the Interstate	1.34	1.37

Investments Supporting Current Targets

PM1 (Safety)

The SLATS TIP includes a number of projects specifically related to safety including Highway Safety Improvement Projects and Railroad Safety Improvements District/State wide in Illinois. Additionally, both Wisconsin and Illinois have programmed a number of infrastructure expansion and preservation projects within the SLATS MPA, all of which incorporate safety improvements. This may be directly by

updating geometrics and design to current standards which can significantly reduce crashes, improving roadway condition and in-turn driving safety, increasing multi-modal options through bus and bike accommodations to make routes safer for all users and reduce congestion, and increasing capacity where needed to improve level of service and safety. Specific projects with anticipated safety improvements include:

- I-39/90 expansion project from The Stateline to Madison
- Improvements to Illinois 2
- Bridge projects along I-43, Illinois 2 and Illinois 251

These projects are largely determined at the State level, and so by including them in the TIP, the MPO agrees to plan and program projects so that they contribute toward the accomplishment of each State's calendar year HSIP target(s) for safety performance measures. Where the MPO has an opportunity to further support Safety targets established by each State is in local project planning, criteria and selection. For example, using STBG-U funds to recondition or reconstruct a road without including beneficial safety improvements such as upgraded geometric design, upgraded signage, pedestrian signals, bike facilities, bus accommodations, pavement markings and similar, arguably is not programming a project that contributes to the State's safety target. Therefore, SLATS supports and programs projects at the local level in support of State targets that include such improvements. Specific local projects with planned/anticipated safety improvements include:

- The Powerhouse Riverwalk (a TAP-funded project) which enhances bike and pedestrian connectivity along the Rock River/US-51
- The Inman Parkway sidewalk which will serve students at 3 schools in the Town of Beloit
- Old River Road reconstruct to improve geometrics, add shoulder, upgrade guardrail and improve multimodal accommodations
- Park Avenue reconstruct to which will improve multimodal accommodations
- Continued public transit operations and service improvements to increase safe transportation options for all users
- The Rockton Road Bike Path which provides bike and pedestrian connectivity along a busy commercial corridor
- The Prairie Avenue reconstruction in Beloit funded with STBG-U which adds traffic safety improvements and bike and pedestrian accommodations

Additionally, SLATS has coordinated with both WisDOT on the US-51 overlay project and IDOT on the Blackhawk Boulevard Phase 1 study. For US-51, WisDOT implemented a lane reconfiguration with a TWLTL from the current 4-lane section to improve safety, reduce crashes, reduce speeding, provide wider shoulders and provide a refuge area for left-turns off US-51 to dozens of driveways, and for vehicles entering the roadway if needed. For Blackhawk Boulevard, SLATS completed a corridor study to determine geometric, intersection, signal, and pedestrian and bicycle improvements ahead of the design study planned by IDOT. The study also included the State Street and Shirland Avenue intersection in the City of Beloit. This is not only in an effort to support State Safety Targets, but to do some of the groundwork at a local level and provide local input early on. Similar studies are completed or are underway for portions of Cranston Road, US-51/STH 213/WI-81 corridors, the US-51/CTH Q/Elmwood Avenue intersection and STH 81/STH 213 intersection.

PM2 (NHS Pavement and Bridge Conditions)

The SLATS TIP includes a few projects specifically related to NHS Pavement and Bridge Conditions. However, with the exception of Cranston Road from US-51 to WI-81 and Prairie Avenue from Cranston

Road to WI-81 in Beloit, most NHS routes within SLATS are State highways or Interstate highways. Therefore, most NHS route construction projects are largely determined at the State level. By including them in the TIP though, the MPO agrees to plan and program projects that contribute toward the accomplishment of each State's PM2 targets. Specific projects in the TIP that are expected to contribute to the PM2 targets include:

- I-39/90 expansion project from The Stateline to Madison
- Improvements to Illinois 2
- Bridge projects along I-43, Illinois 2 and Illinois 251
- US-51 mill and overlay, now complete

As with Safety, the MPO has the greatest opportunity to support NHS Pavement and Bridge condition targets established by each State is in local project planning, criteria and selection on local NHS routes. Using STBG-U funds to recondition or reconstruct a road or bridge on the NHS invariably improves conditions. However, SLATS currently has no specific local projects with planned/anticipated NHS pavement or bridge condition improvements (current and planned projects are on non-NHS routes). That said, SLATS has coordinated with both WisDOT on the US-51 overlay project and IDOT on the Blackhawk Boulevard Phase 1 study. SLATS has also completed or has underway studies for portions of Cranston Road, US-51/STH 213/WI-81 corridors, the US-51/CTH Q/Elmwood Avenue intersection and STH 81/STH 213 intersection. These studies recommend improvements that could improve pavement and bridge conditions on the NHS, both local and State routes.

(PM3) System Reliability

The SLATS TIP includes projects related to travel reliability on the Interstate and non-Interstate NHS, as well as freight reliability on the Interstate. However, as with PM2, most NHS routes within SLATS are State highways or Interstate highways. Therefore, most NHS route construction projects are largely determined at the State level. By including State projects in the TIP that are expected to improve system reliability, the MPO agrees to plan and program projects that contribute toward the accomplishment of each State's PM3 targets.

It is worth noting that Level of Service (LOS) from the Travel Demand Model (TDM) is generally considered high within the SLATS MPA both in the base year (2010) and future year (2050) analyses, with virtually no (modeled) congestion at present and only a few relatively short stretches of congestion expected in the future. The model runs included both the existing and committed network, including the I-39/90 Interstate expansion to 6 lanes. So while the Interstate may currently operate at a lower LOS, it is expected to operate at a higher LOS once complete in the next couple of years.

Specific projects in the TIP that are expected to contribute to the PM3 targets include:

- I-39/90 expansion project from The Stateline to Madison
- Improvements to Illinois 2
- Bridge projects along I-43, Illinois 2 and Illinois 251
- US-51 mill and overlay, now complete

As with other performance targets, the MPO has the greatest opportunity to support System Reliability targets established by each State is in local project planning, criteria and selection on local NHS routes. While SLATS currently has no specific local projects on NHS-routes (current and planned projects are on non-NHS routes), as mentioned SLATS has coordinated with both WisDOT and IDOT on projects such as the US-51 overlay project and the Blackhawk Boulevard Phase 1 study, as well as the

City of Beloit on improvements to Cranston Road. SLATS has also completed or has underway studies for portions of Cranston Road, US-51/STH 213/WI-81 corridors, the US-51/CTH Q/Elmwood Avenue intersection and STH 81/STH 213 intersection. These studies recommend improvements that could improve system reliability on the NHS, both local and State routes.

Target-setting Summary

SLATS will continue to coordinate with both WisDOT and IDOT on setting targets for the MPO. In summary:

- 2018 PM1, established by WisDOT/IDOT summer 2017, adopted by SLATS February 2018, incorporated into 2019 TIP or 2018 TIP Amendments after May 27, 2018
- 2019 PM1, established by WisDOT/IDOT summer 2018, adopted by SLATS by February 2019 (done October 2018), incorporated into 2020 TIP, or 2019 amendments after February 2019 (done October 2018 for 2019 TIP)
- 2020 PM1, established by WisDOT/IDOT summer 2019, adopted by SLATS by February 2020 (done October 2019), incorporated into 2021 TIP, or 2020 amendments after February 2020 (done October 2019 for 2020 TIP)
- 2019 PM2, Established by WisDOT/IDOT, May 2018, adopted by SLATS by November 2018 (done October 2018), incorporated into 2020 TIP (or 2019 amendments after May 2019)
- 2019 PM3, Established by WisDOT/IDOT, May 2018, adopted by SLATS by November 2018, (done October 2018), incorporated into 2020 TIP (or 2019 amendments after May 2019)

Transit-Related Targets

Beginning in 2018, Beloit Transit System (BTS) and Stateline Mass Transit District (SMTD), which are both Tier 2 public transit agencies operating with 5307 funding within the SLATS MPA, opted into each State's Group Transit Asset Management Plan (TAM Plan) process (BTS opted in to WisDOT's TAM Plan and SMTD opted into IDOT's TAM Plan). The 2018 TAM Plans were completed by WisDOT and IDOT in late Summer/early Fall 2018, and included 2019 performance management targets for rolling stock, equipment, facilities and infrastructure on behalf of the transit agencies. BTS and SMTD automatically accept the State determined targets by opting into the State TAM Plan process. SLATS has 180 days to adopt the same transit targets or set different targets. SLATS adopted each State's 2019 TAM targets by resolution in October 2018 and will do so each October for the subsequent year (e.g. SLATS adopted 2020 TAM targets in October 2019).

The current resolution to support WisDOT TAM targets effectively agreed to plan and program projects for the Wisconsin portion of the SLATS MPO Metropolitan Planning Area (MPA) so that they contribute toward the accomplishment of WisDOT's calendar year 2020 TAM target(s) for the following performance measures applicable to BTS:

Facilities – Percent of	f Facilities Rated Belo	w 3 on the Condition Sc	ale								
Performance Meas	ure	2019 Target %	2020 Target %								
Passenger/Parking Facility		n/a	n/a								
Admin/Maintenance Facility		10 10									
Rolling Stock - Revenue Vehicles - 9	% of Revenue Vehicles	that have Met or Excee	eded their Useful								
	Life Benchmarks										
Performance Measure	Useful Life (Years)	2019 Target %	2020 Target %								
Articulated Bus	n/a	n/a	n/a								
Automobile	4	77	77								
Over-the-road Bus	n/a	n/a	n/a								
Bus	12	44	44								
Cutaway	7	47	47								
Double Decker Bus	n/a	n/a	n/a								
Minivan	4	51	51								
Other	n/a	n/a	N/A								
School Bus	12	100	100								
Sports Utility Vehicle	n/a	n/a	n/a								
Van	4	27	27								
Equipment – Service Vehicles - % of	Non-Revenue Vehicle Life Benchmarks		eded their Useful								
Performance Measure	Useful Life (Years)	2019 Target %	2020 Target %								
Automobiles	4	33	33								
Trucks and other Rubber Tire Vehicles	4	29	29								
Steel Wheel Vehicles	n/a	n/a	n/a								

The current resolution to support IDOT targets effectively agreed to plan and program projects for the Illinois portion of the SLATS MPO Metropolitan Planning Area (MPA) so that they contribute toward the accomplishment of IDOT's calendar year 2020 TAM target(s) for the following performance measures applicable to SMTD:

Agency	FTA Vehicle Type	Useful Life Benchmark (ULB)	Count at or Over ULB	Count Total	Percent at or Over ULB End of FY19	Target for End of FY20	Targets Based on:
SMTD	Cutaway	10	1	7	14.29	14.29	No Replacements Programmed for FY20

Investments Supporting Current TAM Targets

The SLATS TIP includes a number of projects specifically related to transit assets, and SLATS annually works with BTS and SMTD through the TIP process to plan and program projects. The current TIP includes 2 buses for BTS and 2 for SMTD to replace aging fleet, maintain service levels and ultimately support State targets related to vehicle useful life. Additionally, the BTS Operations Facility roof is programmed in the TIP for replacement. Not only is this replacement badly needed, adequately maintaining transit facilities has a direct impact on supporting State targets, and in turn whether or not those targets are met.

Statewide and Nonmetropolitan Transportation Planning; Metropolitan Transportation Planning Rule

On and after May 27, 2018 (2 years after the issuance date of this rule), the FHWA and the FTA will take action (*i.e.*, conformity determinations and STIP approvals) on an updated or amended TIP developed under the provisions of this part, even if the MPO has not yet adopted a new metropolitan transportation plan under the provisions of this part, as long as the underlying transportation planning process is consistent with the requirements in the MAP–21.

As such, States, MPOs and public transit agencies were required to develop written procedures to implement the use of performance measures. WisDOT did so through a written policy with MPO and transit agency input. IDOT did so with signed agreements between IDOT, each MPO and each public transit agency. SLATS approved the agreement with IDOT and SMTD on April 16, 2018, and concurred with the agreement with WisDOT and BTS made official May 4, 2018.

PUBLIC PARTICIPATION

As a matter of practice, citizen involvement and public participation is promoted and encouraged early and throughout the planning process. Our goal is to achieve active participation and build public consensus early in the development of plans and studies, including the TIP. These and other public documents including the Public Involvement Plan (PIP) and LRTP are available for review on the SLATS MPO website www.beloitwi.gov under the "Document Center" and then the "Stateline Area Transportation Study (SLATS)" folder. They may also be viewed at the SLATS MPO Office located in City of Beloit Engineering Division at 2400 Springbrook Court, Beloit Wisconsin. All open houses and official meetings of the Policy and Technical Advisory Committees are open to the public, are at accessible locations and are announced in local media and posted on our website. Illustrations are used to help convey technical information when appropriate. Records of all legal notices, meeting notes or minutes and lists of attendees are kept on file at the MPO Office and copies are available for review.

We understand the importance of having meeting locations and times that are convenient, especially to those potentially directly affected by a particular decision or project. Meetings are typically at the Beloit Public Library, which is on the public transit route during transit operating hours. The SLATS MPO will continue to seek ways to provide effective public and stakeholder involvement in the decision-making process. The public is encouraged to offer suggestions regarding the projects programmed in the TIP, and regarding the funding and timing priorities. The public can also offer suggestions regarding what illustrative projects should be included and which should move forward first as funds become available. Sometimes a project cannot be advanced for a number of possible reasons including availability of funding, right-of-way acquisition or engineering considerations, but sometimes these issues can be addressed and the time for

implementation can be lessened, especially if the community is unified and vocal. The public can also provide input on how much funding should be spent on system preservation projects and safety projects, as opposed to system expansion projects.

NOTICE OF TIP DEVELOPMENT TO TRANSIT PROVIDERS

Transportation in the SLATS area is primarily automobile-oriented and most people travel via personal automobiles. However, various forms of public or private mass transportation including buses, paratransit vehicles or taxis are also available. Both the users and operators of these mass transportation services are regarded as important transportation stakeholders. SLATS makes special effort to notify these stakeholders of TIP development to provide the opportunity to participate in the process of transit planning and delivery of services. The following are known providers. All stakeholders are asked to inform SLATS staff of any other providers so that those entities can be placed on the SLATS mailing list and notified of all aspect of the transportation planning process.

- Beloit Transit System, Fixed Route Transit Service, 1225 Willowbrook Road, Beloit, WI
- Stateline Mass Transit District, 110 E. Main St., Rockton IL
- Rock County Specialized Transit, Rock County Council on Aging, 51 S. Main St., Janesville, WI
- Janesville Transit System, Fixed Route Transit Service, 101 Black Bridge Road., Janesville, WI
- Rockford Mass Transit District, 520 Mulberry St, Rockford, IL
- Coach USA (Van Galder Bus) Charter Service, 715 South Pearl St., Janesville, WI
- Durham School Services. School Bus, 1409 Manchester Street, Beloit, WI
- First Student Transit Inc., School Bus/ Charter, 720 N. Blackhawk Blvd., Rockton, Il
- Call-Me-A-Cab, Inc., Taxicab Service, 410 Bluff St., Beloit, WI
- You Buy We Fly, 2019 Wisconsin Avenue, Beloit, WI
- Retired & Senior Volunteer Program, 2433 S. Riverside Dr. Beloit, WI
- Goldie B. Floberg Center, 58 W Rockton Rd., Rockton, IL

Special Note Regarding Public Transit: The TIP development process is used to satisfy the public hearing requirements of Section 5307. Public notice of public involvement activities and time established for public review of the TIP will satisfy the Program-of-Projects (POP) requirements of the Urbanized Area Formula Program. The public involvement procedures associated with TIP development were used to satisfy the Program-of-Projects requirements of Section 5307.

TIP PROCESS

Projects for the TIP are selected and prioritized as follows:

Project Solicitation:

Each year in the summertime, requests for projects to be included in the TIP are solicited from all units of government in the SLATS area including the Wisconsin and Illinois

Departments of Transportation. Participants are asked to list all major projects proposed for implementation during the coming four years. Participants are also asked to provide detailed progress reports on projects that were funded and initiated in previous years and are being continued. Projects that have been recently completed are also documented.

Of particular importance to MPOs are two flexible funding programs, the Surface Transportation Block Grant Urban (STBG-U) program and the Surface Transportation Block Grant Transportation Alternatives (STBG-TA) program. STBG money is apportioned to the States annually. In turn, the States are required to allocate parts of these monies into urban, flex, bridge and TA projects. STBG-U monies are also allocated to MPOs on the basis of population. In turn, within the SLATS MPA, the use of these monies requires the cooperative planning/programming efforts of the State(s), the MPO and the local agencies. STBG-U monies can be spent on a wide variety of projects ranging from planning, to highway construction, to transit capital improvements, to bridge projects, safety projects and more. SLATS has programmed STBG-U funding in the current TIP for construction only. In order to maximize funding from cycle to cycle, it is the intention of the MPO that all design be funded 100% locally by the project sponsor.

Similar to the above, STBG-TA monies are allocated to small urban areas and the MPO must be involved in prioritizing the use of these monies. Consequently, an important part of the TIP development process is the effort SLATS puts forth involving the public and the area transportation stakeholders in considering, selection and assigning priority to projects eligible for STBG-U and STBG-TA monies. Multi-jurisdiction projects that benefit the region as a whole or projects that would be difficult for a single MPO stakeholder to accomplish alone or strictly with local funds are encouraged. The following criteria are used to evaluate potential projects:

- **Safety** is based on the number and severity of traffic incidents (crashes and/or fatalities) occurring over the most recent five-year period.
- **Level of Service** is the ability of existing roadways to safely accommodate traffic by comparing the expected traffic counts for the future years for all the proposed projects.
- **Physical Condition** of the street/highway is evaluated noting the type of surface (gravel, seal coat, asphalt, or concrete), the condition of the surface, the age of the improvements and the amount of traffic that currently and is expected to use the roadway.
- Miscellaneous criteria that may receive consideration include: demonstrating the ability to reduce traffic incidents, improving air quality, encouraging alternatives to automobile use by including sidewalks, bike trails or transit lanes, improving connectivity, promoting economic development and of course estimated project cost compared to funding availability.

Transit and bicycle or pedestrian projects are considered based on their expected benefit to the community and/or benefit to underserved populations.

Projects that are designated STBG projects are then prioritized by the Policy Board based on the recommendation of the Technical Advisory Committee.

Draft TIP

Concurrent to project solicitation, the Draft TIP is prepared and projects are compiled into a draft table. Projects that are funded are clearly differentiated from projects that are not funded (illustrative).

Summary tables include information on:

- What projects are funded or programmed as opposed to unfunded or illustrative
- What agencies are sponsoring the projects and what agencies are participating
- What types of federal funding are being applied for or used to fund the projects
- Project mode (e.g. road, bridge, bicycle and pedestrian, mass transit)
- Project purpose (e.g. preservation, expansion)
- Cost type (e.g. PE, ROW, construction), year of expenditure and source of funds (e.g. federal, state, local).

In accordance with the Public Involvement Plan (PIP) a public notice is published in the local newspaper announcing the Draft TIP is available for a 30-day public comment period including information on:

- Where the Draft TIP is available for review and comment
- Time and location of any public open house
- When and where the Technical and Policy Committee meeting(s) will be in which the public can attend to observe or offer additional information during the decision-making process
- Contact information for the MPO staff.

Also in accordance with the PIP, comments on the Draft TIP are considered before the Final TIP is approved by the SLATS Policy Committee. Comments received during the public comment period are incorporated into the document. Any substantive changes made to the Draft TIP as a result are summarized in the beginning of this document for the Committees.

Note that the **Annual Listing of Obligated Projects** funded under 23 USC and 49 USC Chapter 53 will be compiled and provided on the SLATS web site within the first 90 days of 2019.

The 30-day public review period on the Draft 2020-2023 TIP began September 27, 2019. Notice of the public review period and notice of the TAC and Policy Board meeting was advertised in the Beloit Daily News on September 27, 2019 and October 4, 2019. Notice of the Public Open House held on October 14, 2019 was advertised in the Beloit Daily News on September 27, 2019 and October 4, 2019.

Final Draft:

The final draft, including any public comments received, is forwarded to the Technical and Policy Committees for review. The Technical Committee evaluates the projects for conformance with the LRTP and funding capabilities. The Committee also recommends the ranking of projects to be

funded under the Surface Transportation Program (STP) in relation to each other based on the criteria discussed above.

Adoption and Submittal

Once the Technical Advisory Committee reviews the Final Draft and ranks the STBG projects as applicable, it forwards its recommendation to the Policy Board for adoption. Again, formal notice is provided of when and where the Technical and Policy Board meeting(s) will take place in which the public could attend to observe or offer additional information during the decision-making process. After adoption, the TIP is forwarded to the Wisconsin and Illinois Departments of Transportation to be included in their Statewide Transportation Improvement Programs (STIPs). Only after approval by the State DOTs and inclusion in their respective STIPs can federally funded projects be commenced and implemented.

Notice of the Final TIP review and approval and notice of the Technical Advisory Committee and Policy Board meeting held on October 28, 2019 was advertised in the Beloit Daily News on October 11, 2019 and October 21, 2019. The 2019 TIP was approved by the Policy Board on October 28, 2019.

TIP MODIFICATION AND AMENDMENT

Although SLATS can amend the TIP at any time, and at a minimum must update the TIP every two (2) years, SLATS comprehensively updates the document every year. MPO staff can administratively modify the TIP for non-significant changes. Staff notifies the SLATS TAC and Policy Board at their next meeting of such administrative modifications. Changes that are more significant usually require full public notification in accordance with the PIP and formal amendment by the SLATS Policy Board. See below for clarification of when and how the TIP can be changed or amended.

NO AMENDMENT NEEDED FOR NON-SIGNIFICANT CHANGE

No formal amendment to the TIP is required for the following changes, provided the changes do not trigger the need to re-demonstrate fiscal constraint:

- Changing the implementation schedule for projects within the first four years of the TIP
- Changes to the project scope (i.e., the character of work or the project limits) where the project remains reasonably consistent with the approved project. Otherwise, this would be a minor amendment.
- Changing the funding source (federal, state, or local), funding category (the sub-type or source
 of Federal, State or local funding), or changing the amount of funding for a project without
 changing the scope of work or the schedule for the project

MINOR AMENDMENTS

The SLATS Policy Board must approve minor amendments before submitting them to the State DOTs for approval by the Governor(s) and to FHWA/FTA. Appropriate public involvement for minor amendments is required, usually within the context of a SLATS Policy Board meeting, provided SLATS gives advance notice in the formal public notice and agenda of the amendment action and public comment opportunity prior to the scheduled action on the amendment by the Policy Board. Examples of minor amendments include:

- Changing the schedule by adding a preservation project to the first four years of the TIP, including advancing a project for implementation from an illustrative list or from the out-years of the TIP.
- Changing the schedule by moving a preservation project out of the first four years of the TIP.

MAJOR AMENDMENTS

The SLATS Policy Board must approve major amendments before submitting them to the State DOTs for approval by the Governor(s) and to FHWA/FTA. Appropriate public involvement for major amendments is required including both formal public notice and 30-day public comment period. Examples of major amendments include:

- Changing the schedule by adding an expansion project to the first four years of the TIP, including advancing a project for implementation from and illustrative list or from the out-years of the TIP.
- Significantly changing the scope (i.e., the character of work or project limits) of an expansion project within the first four years of the TIP such that the current description is no longer reasonably accurate.
- Significantly changing the funding by changing, adding, or deleting any project to the extent that the change exceeds 50% of the annual program cost or \$1,000,000, whichever is less.

Foremost, the amended TIP must remain fiscally constrained (within revenues reasonably expected to be available).

TIP PROJECTS

As previously mentioned, all federally-funded transportation projects in the MPA must be included in the TIP. The TIP must also include all regionally significant transportation improvements funded by the states and local governments and all modes of travel including streets and highways, public transportation, commuter railways, bicycle, and pedestrian as well as intermodal connections for freight and passengers between ground transportation, airports, and railroads. This TIP makes a good faith effort to list all significant transportation improvement projects programmed (funded) or illustrative in the SLATS MPA. Illustrative projects either do not have funding determined, do not have an implementation schedule

and/or are being planned for beyond the four-year time line scheduled. These projects may be moved forward into the four year TIP if funding becomes available.

MAP 1 on the following page shows the location of all the major projects (by quick reference number) programmed in the MPA. For more information about a particular project, refer to TABLE 1 on the pages following MAP 1. TABLE 1 lists all programmed projects for the SLATS 2020 TIP, followed by TABLE 1A, which lists all unfunded and Illustrative projects. Both tables list projects by lead agency. In addition to specific projects names, locations, descriptions, TABLE 1 also includes various codes, acronyms, attributes and information related to each project (see TABLE 2 on page 22 for code and acronym descriptions). The first column in TABLE 1 notes the quick reference numbers used on the map. Projects that are not location specific such as area wide safety projects (e.g. not a particular street, bike path, intersection, bridge etc.) are not mapped, but are described in TABLE 1.

MAP 1 also shows the areas served by public transit, including the areas served by the fixed-route services of the Beloit Transit System. Note that Rock County Specialized Transit provides paratransit services to the entire MPA north of the state line. The Stateline Mass Transit District (SMTD) provides demand response service to the entire MPA south of the state line.

MAP 1 – SLATS 2020-2023 PROGRAMMED PROJECTS

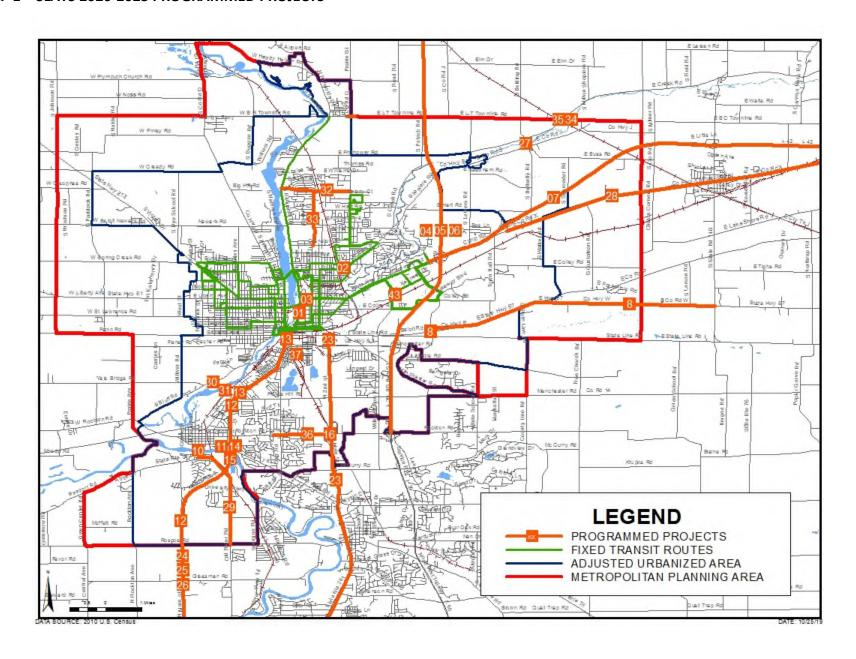


TABLE 1 – 2020-2023 TRANSPORTATION IMPROVEMENT PROGRAM FUNDED AND PROGRAMMED PROJECTS

TABLE 1 - S	LATS 2020-	2023 TRAN	SPORTATION IMPROVEME	ENT PROGRAM PROGRAMMED I	PROJECTS			20	020			20)21			20	022			20	023			2024	1 + (INC	UDED IF PROG	RAMMED)
QUICK REFERENCE NUMBER	SPONSORING AGENCY	TIP NUMBER	STATE ID NUMBER	PROJECT DESCRIPTION	PURPOSE MODE FUND TYPE	COST TYPE	FED	STATE	LOCAL	TOTAL	FED	STATE	LOCAL	TOTAL	FED	STATE	LOCAL	TOTAL	FED	STATE	LOCAL	TOTAL	COMMENTS	FED	STATE	LOCAL	TOTAL
1	City of Beloit	291-15-001	5989-05-25/26	Powerhouse Riverwalk bike and pedestrian path southwest corner US-51 and WI-81	E B&P STBG-TA	PE ROW CON TOTAL	cont	-	-	-	-	-	-	-	-	-	-	-	-	- - -	-	-	Project obligated in 2019. Construction occuring in 2020	-	-	-	
2	City of Beloit	291-20-001		Henry Avenue from Prairie to Royce reconstruct	P RD STBG-U	PE ROW CON		-	-	-	- \$384,346 \$384,346	-	\$96,086	- \$480,432 \$480,432	-	-	-	-				-	STBG-U priority following/concurrent to Park Avenue. 100% local funding for design, construction planned CY2021, SFY2022.		-	-	-
3	City of Beloit	291-20-004	5350-00-70	White Avenue at Prince Hall Drive Intersection Improvements	E RD	PE ROW CON	-	\$210,000	\$210,000	\$420,000		- - -	-	- - -	-			-			- - -	-	Unprogrammed Transportation Economic Assistance (TEA) Grant	- - -		- - -	
4	State of Wisconsin	291-11-001	1001-10-01/11	I-39/90 from IL State Line to US 12/18 design and construction, program controls	RD NHPP	PE ROW CON	cont - cont	\$210.000 cont - cont	\$210,000	\$420.000	cont - cont	cont - cont	-	-	-	-	-	-	-	-	-	-		-	-	-	-
5	State of Wisconsin	291-11-001	1001-10-02/12; 1009-11-05	I-39/90 from IL State Line to US 12/18 design and construction corridor tasks	E RD NHPP	PE ROW CON TOTAL	- - -	cont - cont -	-	-		cont - cont -		- - -	- - -				- - -	- - -	- - - -	-		- - -		- - - -	
6	State of Wisconsin	291-11-002	1003-10- 01/21/22/23/24/25/27/29/40/41/ 42/43/70/71/72/73/74/75/76/77/ 78/79/80/81/82/83/84/85/86/87/ 88/89/91/92/93/94/95; 1003-17/20/21/22/23/44/45/46/48/71/74/ 75/92/93/96/97/98/99; 1003-12-	I-39/90 from IL State Line to Co-O reconstruction and expansion to 6 lanes	E RD NHPP	PE ROW CON	- - cont	- cont	-	-	- cont	- cont	-	-		-		-		-	-	-	Construction may continue into 2022.	-	-	- - -	-
			40/42/90/91/92/93; 1005-10- 73/76/81/82;1005-11-71			PE ROW	cont	cont	-	-	cont	cont	-	<u>-</u>	cont	cont	-	-	cont	cont	- -	-	Design ID# 1093-01-01 is	-	-	-	<u>-</u>
7	State of Wisconsin	291-16-003	1093-01-01/81/82	I-43 (Beloit to Elkhorn) Bridge ID# B53- 0111 through B53-0119 Recondition pavement between bridges and deck overlays.	P RD NHPP	CON																	currently programmed for \$495,750 90/10 Federal/State funding split. Construction project ID# 1093-01-81 - \$12,100,000 and project ID# 1093- 01-82 - currently programmed for CY 2024 with possible construction advancement if approved.		\$2,042,700	-	\$20,427,000 \$20,427,000
8	State of Wisconsin	291-20-006	3663-00-02/72	STH 67 Gateway BLVD to STH 140, Mill and Overlay	P RD STP-FLEX	PE ROW CON	\$214,400	-	-	\$268,000	cont - -	- - -	-	- - -	cont - -	-		- - -	cont - -		- - -	-	Construction currently programmed for CY 2026 Advanceable to CY 2024	- \$2,676,000 \$2,676,000		-	- \$3,345,000 \$3,345,000
9	State of Illinois	IL-20-005	2-26001-0100	Bridge Preservation (Washing bridges various location District 2)	P BRDG STP	PE ROW CON	\$26,000	\$6,000	- - - -	\$32,000	-	- - - -	-		- - - -	-	-		- - -		- - - -	-	IDOT Contract No. 64N79. State STP funds. Project added to 2020 TIP. Includes SN 101-0109 (IL 75 over Rock River in Rockton)	- - - - -		-	
10	State of Illinois	IL-20-010	2-17080-0001/0002	Bridge replacement/Engineering IL 75 over the Rock River in Rockton	P BRDG STP	PE ROW CON TOTAL	\$1,000,000 - - \$1,000,000	-	- - -	\$1,250,000 - - \$1,250,000		- - -		- - -	- - -		-		-		- - -	-	State STP funds. Project added to 2020 TIP. Phase I Engineering FY20, Phase II Engineering FY24	-	\$250,000 - - \$250,000	- - -	\$1,250,000 - - \$1,250,000
11	State of Illinois	IL-20-001	2-16270-0100	IL-2 median crossover bridge over Rock River in Rockton replacement	P BRDG	TOTAL		- - -	- - -	-		- - - -		- - -	- - -	-		- - - !	- \$12,800,000 \$12,800,000	\$3,200,000 \$3,200,000	- - -	\$16,000,000 \$16,000,000	Moved to FY23 in 2020 TIP	- - -	- - -	- - -	- - -
12	State of Illinois	IL-22-003	2-29395-0100	Illinois 2/Illinois 75, 0.8 MI N of Roscoe Rd. to Prairie Hill Rd. in South Beloit, Cold Milling/Resurfacing (3P) Patching	A RD NHPP	TOTAL			- - -	-	-	- - -	-	- - -		\$1,300,000	-	\$6,500,000	- - -	-	- - -	-	Project added for 2018 TIP for 2022. Costs updated from 5 million for 2019 TIP	- - -	-	-	-
13	State of Illinois	IL-20-004	2-29295-0101	Illinois 2/Illinois 75, Prairie Hill Rd. to Wisconsin State Line in South Beloit	P RD NHPP	PE ROW CON TOTAL	\$400,000		- - -	\$500,000 - - \$500,000	-	- - -	-	- - -	\$400,000	\$100,000 - - \$100,000	-	\$500,000 - - \$500,000	-	-	- -	-	Project added for 2018 TIP for 2020 with additional funding in 2022 per 2019 TIP	-	-	-	-
14	State of Illinois	IL-19-002	2-16270-0102	IL-2 median crossover bridge over Rock River in Rockton replacement	P BRDG	PE ROW CON TOTAL	-	\$700,000	-	\$700,000 - - \$700,000		\$300,000	-	\$300,000	- - -	-	- - -	-	- - -	- - -	- - - -	-	Project added for 2017 TIP. Moved to 2020 per 2019 TIP	- - -	-	-	-
15	State of Illinois	IL-22-004	2-16270-0103	IL-2 median crossover bridge over Rock River in Rockton repl/engineering	A B AHP	PE ROW CON TOTAL PE		-	-	-	-	-	-	- - -	-	-	-	-	\$1,120,000 \$1,120,000	\$280,000 \$280,000	- - -	\$1,400,000 \$1,400,000	Project added for 2018 TIP for 2022. Moved to '24 per 2019 TIP and '23 per 2020 TIP	-	-	-	-
16	State of Illinois	IL-22-001	2-30043-0100	IL-251 Bridge Replacement at Rockton Road (UP RR 2.5 MI S of ILL 75 & Rockton Rd. 2.6 MI S of ILL 75)	BRDG NHPP	CON TOTAL PE	-	- - - -	-	-		- - - -	-	-		-	-	- - - -	- - -	-	- - - -	-	Project added for 2017 TIP for 2022, moved to 2023 per 2018 TIP. Moved to 2024 per 2019 TIP.		\$2,400,000 \$2,400,000	- - - -	\$12,000,000 \$12,000,000
17	State of Illinois	IL-19-001	2-97460-1221	Highway Safety Improvement Program projects various District-wide	A TSM	ROW CON TOTAL PE	cont cont	cont cont	-	-			-	-		-	-		-	-	-	-		- - -	-	-	-
18	State of Illinois	IL-20-002	2-97460-1222	Highway Safety Improvement Program projects various District-wide	L TSM	ROW CON TOTAL PE ROW	\$4,263,000	\$474,000 \$474.000 - -	-	\$4,737,000 \$4,737,000			-		-	-	-	- - - -	- - - -		- - - -	-		- - - -	-	-	-
19	State of Illinois	IL-21-001	2-97460-1223	Highway Safety Improvement Program projects various District-wide	TSIV RD	TOTAL	-	-	-	-	\$1,774,000		-	\$1,972,000 \$1,972,000	-	-	-	-	-	-	-	-		-	-	-	-

							1			_								_									
	C+-+f			High Cofety large and Borney			PE	-		-	-	-	-	-	-	-	-	-	-	-	-	-		-	-	-	-
20	State of	IL-22-002	2-97460-1224	Highway Safety Improvement Program	S S	4SIP	2011								A	4450.000		44.504.000									
	Illinois			projects various District-wide	_	_	ROW CON	-		-	-	-	-	-	\$4,144,000		-	\$4,604,000 \$4,604,000	-	-	-	-		-	-	-	-
		+			-		PE	-		-	-	-		-	\$4,144,000	\$460,000	<u> </u>	34,604,000	<u> </u>	-		-		-	-	-	-
	State of			Highway Safety Improvement Program	_		ROW	-		-	_	-	-	-	-	-	-	-	-	-	-	-		_	-	-	-
21	State of Illinois	IL-23-001	2-97460-1225	projects various District-wide	TSM RD	IŞ.	CON	-		-	-	-	-	-	-	-	-	-	\$1,444,000	\$160,000	-	\$1,604,000		-	-	-	-
	IIIIIOIS			projects various district-wide			TOTAL	-		_	-	-	-	-	-	_	-	-	\$1,444,000	\$160,000		\$1,604,000		-	-	-	_
					 		PE				<u> </u>			_		_			<u> </u>					_		_	
	_						ROW	-		-	-	-	-	-	-	-	-	-	-	-	-	-	1	-	-	-	-
22	State of	IL-20-003	0-01546-0000	Railroad Safety Improvements various	R S	SA	CON	\$4,579,000		\$4,579,000	-	-	-	-	-	-	-	-	-	-	-	-		-	-	-	-
	Illinois			State wide	- -	-,	TOTAL	\$4,579,000		\$4,579,000				_						_							
							IOIAL			34,379,000	_	_		_	_	_		_	_	_		_		_	_		_
				III: : 254			PE	\$11,680,000 \$2	.920,000 -	\$14,600,000	-	-	-		-	-	-	-	-	-	-	-		-	-	-	-
22	State of	20 000	2 20505 0400	Illinois 251 resurfacing from S. of Forest		ЬР	ROW	-		-	-	-	-	-	-	-	-	-	-	-	-	-	Project added for 2020 TIP.	-	-	-	-
23	Illinois	IL-20-006	2-29595-0100	Hills Road in Machesney Park to the	- E	Ξ	CON	-		-	-	-	-	-	-	-	-	-	-	-	-	-	Project anticipated CY2020	-	-	-	-
				Wisconsin State Line			TOTAL	\$11,680,000 \$2	.920,000 -	\$14,600,000	-	-	-	-	-	-	-	-	-	-	-	-		-	-	-	-
							PE	-		-	-	-	-	-	-	-	-	-	-	-	-	-		-	-	-	-
	State of			IL-2 Reconstruction/Utility Adjustment		ЬР	ROW	-		-	-	-	-	-	-	-	-	-		-	-	-	Project added for 2020 TIP.	-	-	-	-
24	Illinois	IL-20-007		(0.4 miles N of Latham Rd to 0.8 miles N	~ ⊠	Ē	CON	-		-	-	-	-	-	-	-	-	-	\$200,000	\$50,000	-	\$250,000	Project anticipated FY23	-	-	-	-
				of Roscoe Road)			TOTAL	-		-	-	-	-	-	-	-	-	-	\$200,000	\$50,000	-	\$250,000	.,	-	-	-	-
		1					PE	-		-	-	-	-	-	-	-	-	-	-	-	-	-		-	-	-	-
	State of			IL-2 Reconstruction/Land Acquisition		ď	ROW	-		-	-	-	-	-	-	-	-	-	-	-	-	-	Placeholder only. 2020 TIP	-	-	-	-
25	Illinois	IL-20-008		(0.4 miles N of Latham Rd to 0.8 miles N	집	Ī	CON	-		-	-	-	-	-	-	-	-	-	-	-		-	amendment needed before	-	-	-	-
				of Roscoe Road)		-	TOTAL	-		-	-	-	-	-	-	-	-	-	-	-	-	-	project officially added.	-	-	-	-
		1			t		PE	-		-	-	-	-	-	-	-	T -	-	-	-	<u> </u>	-		-	-	-	<u> </u>
	State of			IL-2 Reconstruction (0.4 miles N of		٩	ROW	-		-	-	-	-	-	-	-	-	-	-	-	-	-	Placeholder only. 2020 TIP	-	-	-	-
26	Illinois	IL-20-009		Latham Rd to 0.8 miles N of Roscoe	₽ 8	표	CON	-		-	-	-			-	-	-	-	-	-	-	-	amendment needed before	-	-	-	-
		1		Road)	1 1	_	TOTAL	-		-	-	-	-	-	-	-	-	-	-	-	-	-	project officially added.	-	-	-	-
		1					PE	\$101,464	- \$25,366	\$126,830	-	_		-	_	_	l .		l _	-	-	-		-			-
							ROW	\$101,404	323,366	3120,03U	1 -	-				-	<u> </u>	-	-	-	<u> </u>	-	1	-	-	-	-
							CON	-	- -	-	-	-	-	-	\$1,224,516	-	\$306.129	\$1,530,645	<u> </u>	-	<u> </u>	-	Project added to 2020 TIP.	-	<u> </u>	<u> </u>	
27	Rock County	291-20-002	3653-00-00/70	CTH-J Bridge over Turtle Creek in	8	DG												,,,,,,,,,,,,,,,,,,,,,,,,,,,,,,,,,,,,,,,					Design FY20, Construction FY22.				
21	ROCK COUNTY	291-20-002	3033-00-00/70	Shopiere	8	æ																	Project is outside AUA but				
							TOTAL	\$101,464	- \$25,366	\$126,830	-	-	-	-	\$1,224,516	-	\$306,129	\$1,530,645	-	-	-	-	within MPA.	-	-	-	-
		1			++		DE			_									1								
				CTIL V Bulbanian and Co. 1 11 / 5			PE			-	-	-	-	-	-	-	-	-	-	-	-	-	Paris at add add - 2000 715 f	-	-	-	-
28	Rock County	291-20-003		CTH-X Pulverize and Overlay Hart Road	~ ₽		ROW CON			-	1 -	-		-	-	-	-	-	<u> </u>	-	-	-	Project added to 2020 TIP for	-		\$2,870,000	\$2,870,000
-				east to County Line						<u> </u>	1 -	1				<u> </u>	_ <u>-</u>	<u> </u>	1			1	2024. Roadway length 8.2 miles.		<u> </u>	1	
		 			lacksquare		TOTAL	-		-	<u> </u>	-	-	-	-	-	-	-		-	-	-	As of 2019 4::!! ======	-		22,870,000	\$2,870,000
							PE	-		-	-	-	-	-	-	-	-	-	-	-	-	-	As of 2019, full project	-	-	-	-
						⊋	ROW	-		-	-	-	-	-	-	-	-	-	-	-	-	-	programmed FY24. \$403k in	-		-	-
	Winnehage			Old River Road from Illinois 75 (Russell		BG	CON	-		-	-	-	-	-	-	-	-	-	-	-	-	-	TARP funds, \$2M STBG-U	\$2,000,000	\$403,000	\$597,000	\$3,000,000
29	Winnebago																						(SLATS) funds. Estimated SLATS				
		2-20-002		Street) to Rockton Athletic Fields	유	rs,																	found belower to FV24 to \$4 CM4				
	County	2-20-002		Street) to Rockton Athletic Fields reconstruct	E &	ARP, ST	TOTAL	_				_	_	_		_	_		_	_		_	fund balance in FY24 is \$1.6M.	\$2,000,000	\$403,000	\$597,000	\$3,000,000
	County	2-20-002			9 &	TARP, ST	TOTAL	-	-	-	-	-	-	-	-	-	-	-	-	-	-	-	Project no longer includes	\$2,000,000	\$403,000	\$597,000	\$3,000,000
	County	2-20-002			EP RD	TARP, ST	TOTAL	-		-	-	-	-	-	-	-	-	-	-	-	-	-		\$2,000,000	\$403,000	\$597,000	\$3,000,000
	County	2-20-002			F G	TARP, ST	TOTAL PE	-		-	-	-	-	-	-	-	-	-	-	-	-	-	Project no longer includes Roscoe Road. Includes hiko/pod_accompdations	\$2,000,000	\$403,000	\$597,000	\$3,000,000
		2-20-002		reconstruct	E E	TARP, ST	PE	-				- -	-		- -	- -		-	-	-		-	Project no longer includes Roscoe Road. Includes hike food accompedations Projects within SLATS MPA	\$2,000,000			
30	Winnebago		HSIP #201712002	reconstruct County-wide guardrail improvements	EP EP	SIP TARP, ST		- - \$899,437		-	-	-	-	-	-	-		- - -		- - -		- - -	Project no longer includes Roscoe Road. Includes hike/nod_accompodations Projects within SLATS MPA include WCHD SN 76-01/02, 1221	\$2,000,000			
30		2-20-002	HSIP #201712002	reconstruct	EP EP	HSIP TARP, ST	PE ROW CON	\$899,437	 - \$99,963	\$999,400			- - -		- - -	- - -				-			Project no longer includes Roscoe Road. Includes hike/god_accompdations Projects within SLATS MPA include WCHD SN 76-01/02, 1221 & 1145 Prairie Hill Road. Bids	\$2,000,000			
30	Winnebago		HSIP #201712002	reconstruct County-wide guardrail improvements	EP EP RO	HSIP TARP, ST	PE ROW	\$899,437		\$999,400		- - - -		-	- - -	- - -				-			Project no longer includes Roscoe Road. Includes hike/nod_accompodations Projects within SLATS MPA include WCHD SN 76-01/02, 1221	\$2,000,000			
30	Winnebago		HSIP #201712002	reconstruct County-wide guardrail improvements	EP EP RD	HSIP TARP, ST	PE ROW CON	\$899,437	\$99,963 - \$99,963	\$999,400 \$999,400		-	-	- - -	-	- - - -		- - - -	-	-	- - -	- - - -	Project no longer includes Roscoe Road. Includes bike/nod. accommodations Projects within SLATS MPA include WCHD SN 76-01/02, 1221 & 1145 Prairie Hill Road. Bids due 9/20/19. Construction FY20	\$2,000,000		- - -	-
30	Winnebago		HSIP #201712002	reconstruct County-wide guardrail improvements	EP EP RD	HSIP TARP, ST	PE ROW CON TOTAL	\$899,437	\$99,963 - \$99,963	\$999,400	-	-	-		-	-			-	-			Project no longer includes Roscoe Road. Includes hike/god_accompodations Projects within SLATS MPA include WCHD SN 76-01/02, 1221 & 1145 Prairie Hill Road. Bids due 9/20/19. Construction FY20 Former Illinois TIP number 2-10-	\$2,000,000	- - -		
30	Winnebago County		HSIP #201712002	County-wide guardrail improvements WCHD Section: 17-00637-00-GR		-BR HSIP TARP, ST	PE ROW CON	\$899,437	\$99,963 - \$99,963	\$999,400 \$999,400	-	-	-	-	- - - - - - - - - - - - - - - - - - -	-	-	- - - - - - - - - - - - - - - - - - -	-	-	- - -	-	Project no longer includes Roscoe Road. Includes bilk ned. accementations Projects within SLATS MPA include WCHD SN 76-01/02, 1221 & 1145 Prairie Hill Road. Bids due 9/20/19. Construction FY20 Former Illinois TIP number 2-10- 002 and State ID 2-13330-000 for	\$2,000,000	- - -	- - -	-
30	Winnebago County Winnebago		HSIP #201712002	County-wide guardrail improvements WCHD Section: 17-00637-00-GR Prairie Hill Road bridge over Rock River		BG-BR HSIP TARP, ST	PE ROW CON TOTAL PE ROW	\$899,437	- \$99,963 - \$99,963 	\$999,400	-	-	-	-	- - - -	-	-	-	-	-	- - -	-	Project no longer includes Roscoe Road. Includes bilk / Joan - secondations Projects within SLATS MPA include WCHD SN 76-01/02, 1221 & 1145 Prairie Hill Road. Bids due 9/20/19. Construction FY20 Former Illinois TIP number 2-10- 002 and State ID 2-13330-000 for PE. Jurisdictional transfer to	\$2,000,000	- - -	- - -	-
	Winnebago County	2-19-002	HSIP #201712002	County-wide guardrail improvements WCHD Section: 17-00637-00-GR		STBG-BR HSIP TARP, ST	PE ROW CON TOTAL PE ROW CON	\$899,437 \$899,437	- \$99,963 - \$99,963 	\$999,400		-	-	-	- - - - - S4,423,000	-	- - - - - \$1,105,750	- - - - - \$5,528,750	-	-	- - -	-	Project no longer includes Roscoe Road. Includes bike/nod.accompositions Projects within SLATS MPA include WCHD SN 76-01/02, 1221 & 1145 Prairie Hill Road. Bids due 9/20/19. Construction FY20 Former Illinois TIP number 2-10- 002 and State ID 2-13330-000 for PE. Jurisdictional transfer to Winnebago County complete.	\$2,000,000	- - -	- - -	-
	Winnebago County Winnebago	2-19-002	HSIP #201712002	County-wide guardrail improvements WCHD Section: 17-00637-00-GR Prairie Hill Road bridge over Rock River		STBG-BR HSIP TARP, ST	PE ROW CON TOTAL PE ROW	\$899,437 \$899,437	- \$99,963 - \$99,963	\$999,400 \$999,400	-	-	-	-	- - - -	-	- - - - - \$1,105,750	-	-	-	-	-	Project no longer includes Roscoe Road. Includes bilke Jacob accompadations Projects within SLATS MPA include WCHD SN 76-01/02, 1221 & 1145 Prairie Hill Road. Bids due 9/20/19. Construction FY20 Former Illinois TIP number 2-10- 002 and State ID 2-13330-000 for PE. Jurisdictional transfer to Winnebago County complete. IMBP funds awarded in 2017 for	\$2,000,000	- - -	- - -	-
	Winnebago County Winnebago County	2-19-002	HSIP #201712002	County-wide guardrail improvements WCHD Section: 17-00637-00-GR Prairie Hill Road bridge over Rock River		STBG-BR HSIP TARP, ST	PE ROW CON TOTAL PE ROW CON	\$899,437 \$899,437	- \$99,963 - \$99,963	\$999,400 \$999,400	-	-	-	-	- - - - - S4,423,000	-	- - - - - \$1,105,750	- - - - - \$5,528,750	-	-	-	-	Project no longer includes Roscoe Road. Includes bilk nado. accempadation: Projects within SLATS MPA include WCHD SN 76-01/02, 1221 & 1145 Prairie Hill Road. Bids due 9/20/19. Construction FY20 Former Illinois TIP number 2-10- 002 and State ID 2-13330-000 for PE. Jurisdictional transfer to Winnebago County complete. IMBP funds awarded in 2017 for FY2022	\$2,000,000	- - -	- - -	-
	Winnebago County Winnebago County School	2-19-002	HSIP #201712002	County-wide guardrail improvements WCHD Section: 17-00637-00-GR Prairie Hill Road bridge over Rock River		A STBG-BR HSIP TARP, ST	PE ROW CON TOTAL PE ROW CON TOTAL	\$899,437 \$899,437	- \$99,963 - \$99,963	\$999,400 \$999,400		-	-	-	- - - - - S4,423,000	-	- - - - - \$1,105,750	- - - - - \$5,528,750	-	-	-	-	Project no longer includes Roscoe Road. Includes bila/nad. accompaditions Projects within SLATS MPA include WCHD SN 76-01/02, 1221 & 1145 Prairie Hill Road. Bids due 9/20/19. Construction FY20 Former Illinois TIP number 2-10- 002 and State ID 2-13330-000 for PE. Jurisdictional transfer to Winnebago County complete. IMBP funds awarded in 2017 for FY2022 Funding awarded through	\$2,000,000	- - -	- - -	-
31	Winnebago County Winnebago County School	2-19-002		County-wide guardrail improvements WCHD Section: 17-00637-00-GR Prairie Hill Road bridge over Rock River	EP	TA STBG-BR	PE ROW CON TOTAL PE ROW CON	\$899,437 \$899,437	- \$99,963 - \$99,963	\$999,400		-	-	-	- - - - - S4,423,000	-	- - - - - \$1,105,750	- - - - - \$5,528,750		-	-	-	Project no longer includes Roscoe Road. Includes bile /nad. recommedations Projects within SLATS MPA include WCHD SN 76-01/02, 1221 & 1145 Prairie Hill Road. Bids due 9/20/19. Construction FY20 Former Illinois TIP number 2-10- 002 and State ID 2-13330-000 for PE. Jurisdictional transfer to Winnebago County complete. IMBP funds awarded in 2017 for FY2022 Funding awarded through WisDOT 2018-2022 TAP Cycle	-	- - -	- - -	-
	Winnebago County Winnebago County School District of Beloit	2-19-002 2-19-003 2-11-18-003	HSIP #201712002 5989-00-76/77/78	County-wide guardrail improvements WCHD Section: 17-00637-00-GR Prairie Hill Road bridge over Rock River replacement	EP	TBG-TA STBG-BR	PE ROW CON TOTAL PE ROW CON TOTAL PE ROW CON CON TOTAL	\$899,437 \$899,437 	- \$99,963 - \$99,963 	\$999,400		-	-	-	- - - - - S4,423,000	-	- - - - - \$1,105,750	- - - - - \$5,528,750	-	-	-	-	Project no longer includes Roscoe Road. Includes bilk Ando. accompadition. Projects within SLATS MPA include WCHD SN 76-01/02, 1221 & 1145 Prairie Hill Road. Bids due 9/20/19. Construction FY20 Former Illinois TIP number 2-10- 002 and State ID 2-13330-000 for PE. Jurisdictional transfer to Winnebago County complete. IMBP funds awarded in 2017 for FY2022 Funding awarded through WisDOT 2018-2022 TAP Cycle September 2018. Construction	-	- - -	- - -	-
31	Winnebago County Winnebago County School District of Beloit Turner/Town	2-19-002 2-19-003 2-11-18-003		County-wide guardrail improvements WCHD Section: 17-00637-00-GR Prairie Hill Road bridge over Rock River replacement Sidewalk on Inman Parkway from US-51	EP	TA STBG-BR	PE ROW CON TOTAL PE ROW CON	\$899,437 \$899,437 	- \$99,963 - \$99,963 	\$999,400		-	-	-	- - - - - S4,423,000	-	- - - - - \$1,105,750	- - - - - \$5,528,750	-	-	-	-	Project no longer includes Roscoe Road. Includes bilk / Rod. accompodations Projects within SLATS MPA include WCHD SN 76-01/02, 1221 & 1145 Prairie Hill Road. Bids due 9/20/19. Construction FY20 Former Illinois TIP number 2-10- 002 and State ID 2-13330-000 for PE. Jurisdictional transfer to Winnebago County complete. IMBP funds awarded in 2017 for FY2022 Funding awarded through WisDOT 2018-2022 TAP Cycle September 2018. Construction obligated in 2020. Construction	-	- - -	- - -	-
31	Winnebago County Winnebago County School District of Beloit	2-19-002 2-19-003 2-11-18-003		County-wide guardrail improvements WCHD Section: 17-00637-00-GR Prairie Hill Road bridge over Rock River replacement Sidewalk on Inman Parkway from US-51	EP	TBG-TA STBG-BR	PE ROW CON TOTAL PE ROW CON TOTAL PE ROW CON TOTAL	\$899,437 \$899,437 	- \$99,963 - \$99,963 	\$999,400 \$999,400 - - - - - \$632,953	-	-	-		\$4,423,000 \$4,423,000	-	\$1,105,750 \$1,105,750	\$5,528,750	-	-	-	-	Project no longer includes Roscoe Road. Includes bile / Jacob 2 commoditions Projects within SLATS MPA include WCHD SN 76-01/02, 1221 & 1145 Prairie Hill Road. Bids due 9/20/19. Construction FY20 Former Illinois TIP number 2-10- 002 and State ID 2-13330-000 for PE. Jurisdictional transfer to Winnebago County complete. IMBP funds awarded in 2017 for FY2022 Funding awarded through WisDOT 2018-2022 TAP Cycle September 2018. Construction obligated in 2020. Construction occurring in 2021.	-	-		
31	Winnebago County Winnebago County School District of Beloit Turner/Town	2-19-002 2-19-003 2-11-18-003		County-wide guardrail improvements WCHD Section: 17-00637-00-GR Prairie Hill Road bridge over Rock River replacement Sidewalk on Inman Parkway from US-51	EP	TBG-TA STBG-BR	PE ROW CON TOTAL PE	\$899,437 \$899,437 	- \$99,963 - \$99,963 	\$999,400 \$999,400 - - - - - \$632,953		-	-		- - - - - S4,423,000	-	- - - - - \$1,105,750	- - - - - \$5,528,750		-	-	-	Project no longer includes Roscoe Road. Includes bilke Jacob accompaditions Projects within SLATS MPA include WCHD SN 76-01/02, 1221 & 1145 Prairie Hill Road. Bids due 9/20/19. Construction FY20 Former Illinois TIP number 2-10- 002 and State ID 2-13330-000 for PE. Jurisdictional transfer to Winnebago County complete. IMBP funds awarded in 2017 for FY2022 Funding awarded through WisDOT 2018-2022 TAP Cycle September 2018. Construction obligated in 2020. Construction occuring in 2021.	-	- - -	- - -	
31	Winnebago County Winnebago County School District of Beloit Turner/Town	2-19-002 2-19-003 2-19-003	5989-00-76/77/78	County-wide guardrail improvements WCHD Section: 17-00637-00-GR Prairie Hill Road bridge over Rock River replacement Sidewalk on Inman Parkway from US-51	EP	TBG-TA STBG-BR	PE ROW CON TOTAL PE ROW	\$899,437 \$899,437 	- \$99,963 - \$99,963 - \$99,963 	\$999,400 \$999,400 - - - \$632,953 \$632,953 \$25,000	- -	-			\$4,423,000 \$4,423,000	-	\$1,105,750 \$1,105,750 	\$5,528,750 \$5,528,750		-	-	-	Project no longer includes Roscoe Road. Includes bilk / Rod. accompodations Projects within SLATS MPA include WCHD SN 76-01/02, 1221 & 1145 Prairie Hill Road. Bids due 9/20/19. Construction FY20 OOZ and State ID 2-13330-000 for PE. Jurisdictional transfer to Winnebago County complete. IMBP funds awarded in 2017 for FY2022 Funding awarded through WisDOT 2018-2022 TAP Cycle September 2018. Construction obligated in 2020. Construction occuring in 2021. STBG-U priority following Prairie Avenue in the City of	-	-		
31	Winnebago County Winnebago County School District of Beloit Turner/Town of Beloit	2-19-002 2-19-003 2-11-18-003		County-wide guardrail improvements WCHD Section: 17-00637-00-GR Prairie Hill Road bridge over Rock River replacement Sidewalk on Inman Parkway from US-51 to Co-G	EP	TBG-TA STBG-BR	PE ROW CON TOTAL PE	\$899,437 \$899,437 	- \$99,963 - \$99,963 	\$999,400 \$999,400 - - - \$632,953 \$25,000	-	-	-		\$4,423,000 \$4,423,000		\$1,105,750 \$1,105,750	\$5,528,750		-	- - - - - - - - - - - - - - - - - - -	- - - - - - - - - - - - - - - - - - -	Project no longer includes Roscoe Road. Includes bila/naod. accompaditions Projects within SLATS MPA include WCHD SN 76-01/02, 1221 & 1145 Prairie Hill Road. Bids due 9/20/19. Construction FY20 Former Illinois TIP number 2-10- 002 and State ID 2-13330-000 for PE. Jurisdictional transfer to Winnebago County complete. IMBP funds awarded in 2017 for FY2022 Funding awarded through WisDOT 2018-2022 TAP Cycle September 2018. Construction obligated in 2020. Construction occuring in 2021. STBG-U priority following Prairie Avenue in the City of Beloit. 100% local funding for	-	-		
31	Winnebago County Winnebago County School District of Beloit Turner/Town of Beloit Town of	2-19-002 2-19-003 2-19-003	5989-00-76/77/78	County-wide guardrail improvements WCHD Section: 17-00637-00-GR Prairie Hill Road bridge over Rock River replacement Sidewalk on Inman Parkway from US-51 to Co-G Park Avenue from Cranston to Inman	EP	TBG-TA STBG-BR	PE ROW CON TOTAL PE ROW	\$899,437 \$899,437 	- \$99,963 - \$99,963 - \$99,963 	\$999,400 \$999,400 - - - \$632,953 \$632,953 \$25,000	- -	-			\$4,423,000 \$4,423,000	-	\$1,105,750 \$1,105,750 	\$5,528,750 \$5,528,750		-	- - - - - - - - - - - - - - - - - - -	-	Project no longer includes Roscoe Road. Includes bilk / Rod. accompadition. Projects within SLATS MPA include WCHD SN 76-01/02, 1221 & 1145 Prairie Hill Road. Bids due 9/20/19. Construction FY20 Former Illinois TIP number 2-10- 002 and State ID 2-13330-000 for PE. Jurisdictional transfer to Winnebago County complete. IMBP funds awarded in 2017 for FY2022 Funding awarded through WisDOT 2018-2022 TAP Cycle September 2018. Construction obligated in 2020. Construction obligated in 2020. Construction occurring in 2021. STBG-U priority following Prairie Avenue in the City of Beloit. 100% local funding for design, construction SFY2023,	-	-		
31	Winnebago County Winnebago County School District of Beloit Turner/Town of Beloit Town of	2-19-002 2-19-003 2-19-003	5989-00-76/77/78	County-wide guardrail improvements WCHD Section: 17-00637-00-GR Prairie Hill Road bridge over Rock River replacement Sidewalk on Inman Parkway from US-51 to Co-G Park Avenue from Cranston to Inman	EP	TBG-TA STBG-BR	PE ROW CON TOTAL	\$899,437 \$899,437 	- \$99,963 - \$99,963 	\$999,400 \$999,400 - - - - \$632,953 \$632,953 \$25,000	-	-			54,423,000 \$4,423,000	-		55,528,750 \$5,528,750	\$1,900,497	-	- - - - - - - - - - - - - - - - - - -	- - - - - - - - - - - - - - - - - - -	Project no longer includes Roscoe Road. Includes bilk / Rod. accembadition: Projects within SLATS MPA include WCHD SN 76-01/02, 1221 & 1145 Prairie Hill Road. Bids due 9/20/19. Construction FY20 Former Illinois TIP number 2-10- 002 and State ID 2-13330-000 for PE. Jurisdictional transfer to Winnebago County complete. IMBP funds awarded in 2017 for FY2022 Funding awarded through WisDOT 2018-2022 TAP Cycle September 2018. Construction occuring in 2021. STBG-U priority following Prairie Avenue in the City of Beloit. 100% local funding for design, construction SFY2023, possibly SFY2022,		-		
31	Winnebago County Winnebago County School District of Beloit Turner/Town of Beloit Town of Beloit	2-19-002 2-19-003 2-19-003	5989-00-76/77/78	County-wide guardrall improvements WCHD Section: 17-00637-00-GR Prairie Hill Road bridge over Rock River replacement Sidewalk on Inman Parkway from US-51 to Co-G Park Avenue from Cranston to Inman reconstruction	EP	TBG-TA STBG-BR	PE ROW CON TOTAL PE	\$899,437 \$899,437 	- \$99,963 - \$99,963 - \$99,963 	\$999,400 \$999,400 - - - - - - - - - - - - - - - - - -		-			\$4,423,000 \$4,423,000 	-	\$1,105,750 \$1,105,750 \$1,105,750 	\$5,528,750 \$5,528,750 \$- - - - - -		-	- - - - - - - - - - - - - - - - - - -		Project no longer includes Roscoe Road. Includes bilk / Rod. accompaditions Projects within SLATS MPA include WCHD SN 76-01/02, 1221 & 1145 Prairie Hill Road. Bids due 9/20/19. Construction FY20 Former Illinois TIP number 2-10- 002 and State ID 2-13330-000 for PE. Jurisdictional transfer to Winnebago County complete. IMBP funds awarded in 2017 for FY2022 Funding awarded through WisDOT 2018-2022 TAP Cycle September 2018. Construction obligated in 2020. Construction obligated in 2020. Construction occuring in 2021. STBG-U priority following Prairie Avenue in the City of Beloit. 100% local funding for design, construction SFY2023, possibly SFY2022 Funding Obligated in 2018,		-		
31	Winnebago County Winnebago County School District of Beloit Turner/Town of Beloit Town of Beloit	2-19-002 2-19-003 2-19-003	5989-00-76/77/78	County-wide guardrail improvements WCHD Section: 17-00637-00-GR Prairie Hill Road bridge over Rock River replacement Sidewalk on Inman Parkway from US-51 to Co-G Park Avenue from Cranston to Inman reconstruction Turtle Creek Bridge over Turtle Creek	EP	TBG-TA STBG-BR	PE ROW CON TOTAL PE ROW CON TOTAL PE ROW CON TOTAL PE ROW TOTAL	\$899,437 \$899,437 	- \$99,963 - \$99,963	\$999,400 \$999,400 	-		cont		\$4,423,000 \$4,423,000 	-	\$1,105,750 \$1,105,750 	\$5,528,750 \$5,528,750 	\$1,900,497		- - - - - - - - - - - - - - - - - - -	\$3,562,264	Project no longer includes Roscoe Road. Includes bilk / Rod. accompadition. Projects within SLATS MPA include WCHD SN 76-01/02, 1221 & 1145 Prairie Hill Road. Bids due 9/20/19. Construction FY20 Former Illinois TIP number 2-10- 002 and State ID 2-13330-000 for PE. Jurisdictional transfer to Winnebago County complete. IMBP funds awarded in 2017 for FY2022 Funding awarded through WisDOT 2018-2022 TAP Cycle September 2018. Construction obligated in 2020. Construction obligated in 2020. Construction occurring in 2021. STBG-U priority following Prairie Avenue in the City of Beloit. 100% local funding for design, construction SFY2023, possibly SFY2022 Funding Obligated in 2018. Construction occuring in 2019.				
31 32 33	Winnebago County Winnebago County School District of Beloit Turner/Town of Beloit Town of Beloit	2-19-002 2-19-003 291-18-003 291-18-001	5989-00-76/77/78 5989-01-11/12	County-wide guardrall improvements WCHD Section: 17-00637-00-GR Prairie Hill Road bridge over Rock River replacement Sidewalk on Inman Parkway from US-51 to Co-G Park Avenue from Cranston to Inman reconstruction	EP	TBG-TA STBG-BR	PE ROW CON TOTAL PE ROW CON CON TOTAL PE ROW CON	\$899,437 \$899,437 \$899,437 - - - - \$478,362 \$478,362 - - - - - - - - - - - - - - - - - - -	- \$99,963 - \$99,963	\$999,400 \$999,400 					\$4,423,000 \$4,423,000 	-	S1,105,750 S1,105,750 S1,05,750 Cont S1,05,750	\$5,528,750 \$5,528,750 \$- - - - - -	\$1,900,497				Project no longer includes Roscoe Road. Includes bilk / Rod. accempadations Projects within SLATS MPA include WCHD SN 76-01/02, 1221 & 1145 Prairie Hill Road. Bild ue 9/20/19. Construction FY20 former Illinois TIP number 2-10- 002 and State ID 2-13330-000 for PE. Jurisdictional transfer to Winnebago County complete. IMBP funds awarded in 2017 for FY2022 Funding awarded through WisDOT 2018-2022 TAP Cycle September 2018. Construction obligated in 2020. Construction obcuring in 2021. STBG-U priority following Prairie Avenue in the City of Beloit. 100% local funding for design, construction SFY2023, possibly SFY2022 Funding Obligated in 2018, Construction occuring in 2019. On MPA Boundary outside of				
31 32 33	Winnebago County Winnebago County School District of Beloit Turner/Town of Beloit Town of Beloit	2-19-002 2-19-003 291-18-003 291-18-001	5989-00-76/77/78 5989-01-11/12	County-wide guardrail improvements WCHD Section: 17-00637-00-GR Prairie Hill Road bridge over Rock River replacement Sidewalk on Inman Parkway from US-51 to Co-G Park Avenue from Cranston to Inman reconstruction Turtle Creek Bridge over Turtle Creek	EP	TBG-TA STBG-BR	PE ROW CON TOTAL	\$899,437 \$899,437 \$899,437 - - - - \$478,362 \$478,362 - - - - - - - - - - - - - - - - - - -		\$999,400 \$999,400 			cont		\$4,423,000 \$4,423,000 	-	\$1,105,750 \$1,105,750 	\$5,528,750 \$5,528,750 	\$1,900,497		\$1,661,767 \$1,661,767	\$3,562,264	Project no longer includes Roscoe Road. Includes bilk / Rod. accembadition: Projects within SLATS MPA include WCHD SN 76-01/02, 1221 & 1145 Prairie Hill Road. Bids due 9/20/19. Construction FY20 Former Illinois TIP number 2-10- 002 and State ID 2-13330-000 for PE. Jurisdictional transfer to Winnebago County complete. IMBP funds awarded in 2017 for FY2022 Funding awarded through WisDOT 2018-2022 TAP Cycle September 2018. Construction occuring in 2021. STBG-U priority following Prairie Avenue in the City of Beloit. 100% local funding for design, construction SFY2023, possibly SFY2022 Funding Obligated in 2018. Construction occuring in 2019. On MPA Boundary outside of Urbanized Area.				
31 32 33 34	Winnebago County Winnebago County School District of Beloit Turner/Town of Beloit Town of Beloit Town of Turtle	2-19-002 2-19-003 2-19-003 2-118-003 2-118-001 2-118-002	5989-00-76/77/78 5989-01-11/12 3621-00-07/77	reconstruct County-wide guardrail improvements WCHD Section: 17-00637-00-GR Prairie Hill Road bridge over Rock River replacement Sidewalk on Inman Parkway from US-51 to Co-G Park Avenue from Cranston to Inman reconstruction Turtle Creek Bridge over Turtle Creek (Smith Road)	EP	STBG-BR STBG-U STBG-TA STBG-BR	PE ROW CON TOTAL PE ROW	\$899,437 \$899,437 \$899,437 - - - - \$478,362 \$478,362 - - - - - - - - - - - - - - - - - - -	- \$99,963 - \$99,963	\$999,400 \$999,400 					\$4,423,000 \$4,423,000 	-	S1,105,750 S1,105,750 S1,05,750 Cont S1,05,750	\$5,528,750 \$5,528,750 	\$1,900,497			\$3,562,264	Project no longer includes Roscoe Road. Includes bila / Joan Accembed stope. Projects within SLATS MPA include WCHD SN 76-01/02, 1221 & 1145 Prairie Hill Road. Bids due 9/20/19. Construction FY20 Former Illinois TIP number 2-10- 002 and State ID 2-13330-000 for PE. Jurisdictional transfer to Winnebago County complete. IMBP funds awarded in 2017 for FY2022 Funding awarded through WisDOT 2018-2022 TAP Cycle September 2018. Construction obligated in 2020. Construction occuring in 2021. STBG-U priority following Prairie Avenue in the City of Beloit. 100% local funding for design, construction SFY2023, possibly SFY2022 Funding Obligated in 2018, Construction occuring in 2019. On MPA Boundary outside of Urbanized Area. RR Crossing and Safety				
31 32 33	Winnebago County Winnebago County School District of Beloit Turner/Town of Beloit Town of Beloit Town of Turtle Town of	2-19-002 2-19-003 291-18-003 291-18-001	5989-00-76/77/78 5989-01-11/12	reconstruct County-wide guardrail improvements WCHD Section: 17-00637-00-GR Prairie Hill Road bridge over Rock River replacement Sidewalk on Inman Parkway from US-51 to Co-G Park Avenue from Cranston to Inman reconstruction Turtle Creek Bridge over Turtle Creek (Smith Road) Railroad Safety Improvements UPRR	EP	TBG-TA STBG-BR	PE ROW CON TOTAL PE ROW ROW ROW	\$899,437 \$899,437 \$899,437 - - - - \$478,362 \$478,362 - - - - - - - - - - - - - - - - - - -		\$999,400 \$999,400 	-				\$4,423,000 \$4,423,000 	-	S1,105,750 S1,105,750 S1,05,750 Cont S1,05,750	\$5,528,750 \$5,528,750 	\$1,900,497		\$1,661,767 \$1,661,767	\$3,562,264	Project no longer includes Roscoe Road. Includes bilk Anda accompadition. Projects within SLATS MPA include WCHD SN 76-01/02, 1221 & 1145 Prairie Hill Road. Bids due 9/20/19. Construction FY20 Former Illinois TIP number 2-10- 002 and State ID 2-13330-000 for PE. Jurisdictional transfer to Winnebago County complete. IMBP funds awarded in 2017 for FY2022 Funding awarded through WisDOT 2018-2022 TAP Cycle September 2018. Construction obligated in 2020. Construction obligated in 2020. Construction obligated in 2020. Construction occurring in 2021. STBG-U priority following Prairie Avenue in the City of Beloit. 100% local funding for design, construction SFY2023, possibly SFY2022 Funding Obligated in 2018, Construction occurring in 2019. On MPA Boundary outside of Urbanized Area. RC Crossing and Safety Improvements. Construction is				
31 32 33 34	Winnebago County Winnebago County School District of Beloit Turner/Town of Beloit Town of Beloit Town of Turtle	2-19-002 2-19-003 2-19-003 2-118-003 2-118-001 2-118-002	5989-00-76/77/78 5989-01-11/12 3621-00-07/77	reconstruct County-wide guardrail improvements WCHD Section: 17-00637-00-GR Prairie Hill Road bridge over Rock River replacement Sidewalk on Inman Parkway from US-51 to Co-G Park Avenue from Cranston to Inman reconstruction Turtle Creek Bridge over Turtle Creek (Smith Road)	EP	STBG-BR STBG-U STBG-TA STBG-BR	PE ROW CON TOTAL PE ROW	\$899,437 \$899,437 \$899,437 - - - - \$478,362 \$478,362 - - - - - - - - - - - - - - - - - - -	- \$99,963 - \$99,963	\$999,400 \$999,400 					\$4,423,000 \$4,423,000 	-	S1,105,750 S1,105,750 S1,05,750 Cont S1,05,750	\$5,528,750 \$5,528,750 	\$1,900,497		\$1,661,767 \$1,661,767	\$3,562,264	Project no longer includes Roscoe Road. Includes bila / Joan Accembed stope. Projects within SLATS MPA include WCHD SN 76-01/02, 1221 & 1145 Prairie Hill Road. Bids due 9/20/19. Construction FY20 Former Illinois TIP number 2-10- 002 and State ID 2-13330-000 for PE. Jurisdictional transfer to Winnebago County complete. IMBP funds awarded in 2017 for FY2022 Funding awarded through WisDOT 2018-2022 TAP Cycle September 2018. Construction obligated in 2020. Construction occuring in 2021. STBG-U priority following Prairie Avenue in the City of Beloit. 100% local funding for design, construction SFY2023, possibly SFY2022 Funding Obligated in 2018, Construction occuring in 2019. On MPA Boundary outside of Urbanized Area. RR Crossing and Safety				
31 32 33 34	Winnebago County Winnebago County School District of Beloit Turner/Town of Beloit Town of Beloit Town of Turtle Town of Turtle	2-19-002 2-19-003 2-19-003 2-118-003 2-118-001 2-118-002	5989-00-76/77/78 5989-01-11/12 3621-00-07/77	reconstruct County-wide guardrail improvements WCHD Section: 17-00637-00-GR Prairie Hill Road bridge over Rock River replacement Sidewalk on Inman Parkway from US-51 to Co-G Park Avenue from Cranston to Inman reconstruction Turtle Creek Bridge over Turtle Creek (Smith Road) Railroad Safety Improvements UPRR Crossing # 177976M	EP	STBG-BR STBG-U STBG-TA STBG-BR	PE ROW CON TOTAL PE ROW CON	\$899,437 \$899,437 	- \$99,963 - \$99,963	\$999,400 \$999,400 	- - - - - - - - - - - - - - - - - - -				\$4,423,000 \$4,423,000 	-	S1,105,750 S1,105,750 Cont	\$5,528,750 \$5,528,750 	\$1,900,497		\$1,661,767 \$1,661,767	\$3,562,264	Project no longer includes Roscoe Road. Includes bilk Anda accompadition. Projects within SLATS MPA include WCHD SN 76-01/02, 1221 & 1145 Prairie Hill Road. Bids due 9/20/19. Construction FY20 Former Illinois TIP number 2-10- 002 and State ID 2-13330-000 for PE. Jurisdictional transfer to Winnebago County complete. IMBP funds awarded in 2017 for FY2022 Funding awarded through WisDOT 2018-2022 TAP Cycle September 2018. Construction obligated in 2020. Construction obligated in 2020. Construction obligated in 2020. Construction occurring in 2021. STBG-U priority following Prairie Avenue in the City of Beloit. 100% local funding for design, construction SFY2023, possibly SFY2022 Funding Obligated in 2018, Construction occurring in 2019. On MPA Boundary outside of Urbanized Area. RC Crossing and Safety Improvements. Construction is				
31 32 33 34 35	Winnebago County Winnebago County School District of Beloit Turner/Town of Beloit Town of Beloit Town of Turtle Town of Turtle Village of	2-19-002 2-19-003 291-18-003 291-18-001 291-18-002 291-20-005	5989-00-76/77/78 5989-01-11/12 3621-00-07/77 1009-85-21	reconstruct County-wide guardrail improvements WCHD Section: 17-00637-00-GR Prairie Hill Road bridge over Rock River replacement Sidewalk on Inman Parkway from US-51 to Co-G Park Avenue from Cranston to Inman reconstruction Turtle Creek Bridge over Turtle Creek (Smith Road) Railroad Safety Improvements UPRR Crossing # 177976M Rockton Road bike path from Old	BRN BRDG RD B88 RD RD	STBG-BR STBG-U STBG-TA STBG-BR	PE ROW CON TOTAL PE ROW	\$899,437 \$899,437 \$899,437 - - - - \$478,362 \$478,362 \$478,362 - - - - Cont - \$602,400 \$602,400 \$602,400	- \$99,963 - \$99,963	\$999,400 \$999,400 	- - - - - - - - - - - - - - - - - - -			- - - - - - - - - - - - - - - - - - -	\$4,423,000 \$4,423,000 	-	S1,105,750 S1,105,750 S1,05,750 Cont S1,05,750	\$5,528,750 \$5,528,750 	\$1,900,497		\$1,661,767 \$1,661,767	\$3,562,264	Project no longer includes Roscoe Road. Includes bilk Anda accompadition. Projects within SLATS MPA include WCHD SN 76-01/02, 1221 & 1145 Prairie Hill Road. Bids due 9/20/19. Construction FY20 Former Illinois TIP number 2-10- 002 and State ID 2-13330-000 for PE. Jurisdictional transfer to Winnebago County complete. IMBP funds awarded in 2017 for FY2022 Funding awarded through WisDOT 2018-2022 TAP Cycle September 2018. Construction obligated in 2020. Construction obligated in 2020. Construction obligated in 2020. Construction occurring in 2021. STBG-U priority following Prairie Avenue in the City of Beloit. 100% local funding for design, construction SFY2023, possibly SFY2022 Funding Obligated in 2018, Construction occurring in 2019. On MPA Boundary outside of Urbanized Area. RC Crossing and Safety Improvements. Construction is				
31 32 33 34	Winnebago County Winnebago County School District of Beloit Turner/Town of Beloit Town of Beloit Town of Turtle Town of Turtle	2-19-002 2-19-003 2-19-003 2-118-003 2-118-001 2-118-002	5989-00-76/77/78 5989-01-11/12 3621-00-07/77	reconstruct County-wide guardrail improvements WCHD Section: 17-00637-00-GR Prairie Hill Road bridge over Rock River replacement Sidewalk on Inman Parkway from US-51 to Co-G Park Avenue from Cranston to Inman reconstruction Turtle Creek Bridge over Turtle Creek (Smith Road) Railroad Safety Improvements UPRR Crossing # 177976M	BRN BRDG RD B88 RD RD	STBG-BR STBG-U STBG-TA STBG-BR	PE ROW CON TOTAL PE ROW CON CON TOTAL PE ROW CON CON CON TOTAL PE ROW CON	\$899,437 \$899,437 	- \$99,963 - \$99,963	\$999,400 \$999,400 	- - - - - - - - - - - - - - - - - - -				\$4,423,000 \$4,423,000 	-	S1,105,750 S1,105,750 Cont	\$5,528,750 \$5,528,750 	\$1,900,497		\$1,661,767 \$1,661,767	\$3,562,264	Project no longer includes Roscoe Road. Includes bilk Anda accompadition. Projects within SLATS MPA include WCHD SN 76-01/02, 1221 & 1145 Prairie Hill Road. Bids due 9/20/19. Construction FY20 Former Illinois TIP number 2-10- 002 and State ID 2-13330-000 for PE. Jurisdictional transfer to Winnebago County complete. IMBP funds awarded in 2017 for FY2022 Funding awarded through WisDOT 2018-2022 TAP Cycle September 2018. Construction obligated in 2020. Construction obligated in 2020. Construction obligated in 2020. Construction occurring in 2021. STBG-U priority following Prairie Avenue in the City of Beloit. 100% local funding for design, construction SFY2023, possibly SFY2022 Funding Obligated in 2018, Construction occurring in 2019. On MPA Boundary outside of Urbanized Area. RC Crossing and Safety Improvements. Construction is				
31 32 33 34 35	Winnebago County Winnebago County School District of Beloit Turner/Town of Beloit Town of Beloit Town of Turtle Town of Turtle Village of	2-19-002 2-19-003 291-18-003 291-18-001 291-18-002 291-20-005	5989-00-76/77/78 5989-01-11/12 3621-00-07/77 1009-85-21	County-wide guardrail improvements WCHD Section: 17-00637-00-GR Prairie Hill Road bridge over Rock River replacement Sidewalk on Inman Parkway from US-51 to Co-G Park Avenue from Cranston to Inman reconstruction Turtle Creek Bridge over Turtle Creek (Smith Road) Railroad Safety Improvements UPRR Crossing # 177976M Rockton Road bike path from Old Meadow Lane to Stone Bridge Trail at IL-251	BRN BRDG RD B88 RD RD	STBG-BR STBG-U STBG-TA STBG-BR	PE ROW CON TOTAL PE ROW TOTAL PI ROW TOTAL TOTAL PE ROW TOTAL TOTA	\$899,437 \$899,437 	- \$99,963 - \$99,963	\$999,400 \$999,400 	- - - - - - - - - - - - - - - - - - -				\$4,423,000 \$4,423,000 	-	S1,105,750 S1,105,750 Cont	\$5,528,750 \$5,528,750 	\$1,900,497		\$1,661,767 \$1,661,767	\$3,562,264	Project no longer includes Roscoe Road. Includes bilk Anda accompadition. Projects within SLATS MPA include WCHD SN 76-01/02, 1221 & 1145 Prairie Hill Road. Bids due 9/20/19. Construction FY20 Former Illinois TIP number 2-10- 002 and State ID 2-13330-000 for PE. Jurisdictional transfer to Winnebago County complete. IMBP funds awarded in 2017 for FY2022 Funding awarded through WisDOT 2018-2022 TAP Cycle September 2018. Construction obligated in 2020. Construction obligated in 2020. Construction obligated in 2020. Construction occurring in 2021. STBG-U priority following Prairie Avenue in the City of Beloit. 100% local funding for design, construction SFY2023, possibly SFY2022 Funding Obligated in 2018, Construction occurring in 2019. On MPA Boundary outside of Urbanized Area. RC Crossing and Safety Improvements. Construction is				
31 32 33 34 35 36	Winnebago County Winnebago County School District of Beloit Turner/Town of Beloit Town of Beloit Town of Turtle Town of Turtle Village of Rockton	2-19-002 2-19-003 2-19-003 2-118-003 2-118-001 2-118-002 2-118-005 2-14-003	5989-00-76/77/78 5989-01-11/12 3621-00-07/77 1009-85-21 ITEP Application 231012	County-wide guardrail improvements WCHD Section: 17-00637-00-GR Prairie Hill Road bridge over Rock River replacement Sidewalk on Inman Parkway from US-51 to Co-G Park Avenue from Cranston to Inman reconstruction Turtle Creek Bridge over Turtle Creek (Smith Road) Railroad Safety Improvements UPRR Crossing # 177976M Rockton Road bike path from Old Meadow Lane to Stone Bridge Trail at IL-251 City Center Stateline Bicycle Link	BRN BRDG RD B88 RD RD	STBG-BR STBG-U STBG-TA STBG-BR	PE ROW CON TOTAL PE ROW	\$899,437 \$899,437 	- \$99,963 - \$99,963 - \$99,963	\$999,400 \$999,400 	- - - - - - - - - - - - - - - - - - -				\$4,423,000 \$4,423,000 	-	S1,105,750 S1,105,750 Cont	\$5,528,750 \$5,528,750 	\$1,900,497		\$1,661,767 \$1,661,767	\$3,562,264	Project no longer includes Roscoe Road. Includes bilk Anda accompadition. Projects within SLATS MPA include WCHD SN 76-01/02, 1221 & 1145 Prairie Hill Road. Bids due 9/20/19. Construction FY20 Former Illinois TIP number 2-10- 002 and State ID 2-13330-000 for PE. Jurisdictional transfer to Winnebago County complete. IMBP funds awarded in 2017 for FY2022 Funding awarded through WisDOT 2018-2022 TAP Cycle September 2018. Construction obligated in 2020. Construction obligated in 2020. Construction obligated in 2020. Construction occurring in 2021. STBG-U priority following Prairie Avenue in the City of Beloit. 100% local funding for design, construction SFY2023, possibly SFY2022 Funding Obligated in 2018, Construction occurring in 2019. On MPA Boundary outside of Urbanized Area. RC Crossing and Safety Improvements. Construction is				
31 32 33 34 35	Winnebago County Winnebago County School District of Beloit Turner/Town of Beloit Town of Beloit Town of Turtle Town of Turtle Village of Rockton City of South	2-19-002 2-19-003 291-18-003 291-18-001 291-18-002 291-20-005	5989-00-76/77/78 5989-01-11/12 3621-00-07/77 1009-85-21 ITEP Application 231012	County-wide guardrail improvements WCHD Section: 17-00637-00-GR Prairie Hill Road bridge over Rock River replacement Sidewalk on Inman Parkway from US-51 to Co-G Park Avenue from Cranston to Inman reconstruction Turtle Creek Bridge over Turtle Creek (Smith Road) Railroad Safety Improvements UPRR Crossing # 177976M Rockton Road bike path from Old Meadow Lane to Stone Bridge Trail at IL-251 City Center Stateline Bicycle Link (formerly known as Wheeler Bridge	BRN BRDG RD B88 RD RD	STBG-BR STBG-U STBG-TA STBG-BR	PE ROW CON TOTAL PE ROW TOTAL PI ROW TOTAL TOTAL PE ROW TOTAL TOTA	\$899,437 \$899,437 	- \$99,963 - \$99,963	\$999,400 \$999,400 	- - - - - - - - - - - - - - - - - - -				\$4,423,000 \$4,423,000 	-	S1,105,750 S1,105,750 Cont	\$5,528,750 \$5,528,750 	\$1,900,497		\$1,661,767 \$1,661,767 	\$3,562,264	Project no longer includes Roscoe Road. Includes bilk Anda accompadition. Projects within SLATS MPA include WCHD SN 76-01/02, 1221 & 1145 Prairie Hill Road. Bids due 9/20/19. Construction FY20 Former Illinois TIP number 2-10- 002 and State ID 2-13330-000 for PE. Jurisdictional transfer to Winnebago County complete. IMBP funds awarded in 2017 for FY2022 Funding awarded through WisDOT 2018-2022 TAP Cycle September 2018. Construction obligated in 2020. Construction obligated in 2020. Construction obligated in 2020. Construction occurring in 2021. STBG-U priority following Prairie Avenue in the City of Beloit. 100% local funding for design, construction SFY2023, possibly SFY2022 Funding Obligated in 2018, Construction occurring in 2019. On MPA Boundary outside of Urbanized Area. RC Crossing and Safety Improvements. Construction is				
31 32 33 34 35 36	Winnebago County Winnebago County School District of Beloit Turner/Town of Beloit Town of Beloit Town of Turtle Town of Turtle Village of Rockton	2-19-002 2-19-003 2-19-003 2-118-003 2-118-001 2-118-002 2-118-005 2-14-003	5989-00-76/77/78 5989-01-11/12 3621-00-07/77 1009-85-21 ITEP Application 231012	County-wide guardrail improvements WCHD Section: 17-00637-00-GR Prairie Hill Road bridge over Rock River replacement Sidewalk on Inman Parkway from US-51 to Co-G Park Avenue from Cranston to Inman reconstruction Turtle Creek Bridge over Turtle Creek (Smith Road) Railroad Safety Improvements UPRR Crossing # 177976M Rockton Road bike path from Old Meadow Lane to Stone Bridge Trail at IL-251 City Center Stateline Bicycle Link	BRN BRDG RD B88 RD RD	STBG-BR STBG-U STBG-TA STBG-BR	PE ROW CON TOTAL PE ROW	\$899,437 \$899,437 	- \$99,963 - \$99,963	\$999,400 \$999,400 	- - - - - - - - - - - - - - - - - - -				\$4,423,000 \$4,423,000 	-	S1,105,750 S1,105,750 Cont	\$5,528,750 \$5,528,750 	\$1,900,497			\$3,562,264	Project no longer includes Roscoe Road. Includes bilk Anda accompadition. Projects within SLATS MPA include WCHD SN 76-01/02, 1221 & 1145 Prairie Hill Road. Bids due 9/20/19. Construction FY20 Former Illinois TIP number 2-10- 002 and State ID 2-13330-000 for PE. Jurisdictional transfer to Winnebago County complete. IMBP funds awarded in 2017 for FY2022 Funding awarded through WisDOT 2018-2022 TAP Cycle September 2018. Construction obligated in 2020. Construction obligated in 2020. Construction obligated in 2020. Construction occurring in 2021. STBG-U priority following Prairie Avenue in the City of Beloit. 100% local funding for design, construction SFY2023, possibly SFY2022 Funding Obligated in 2018, Construction occurring in 2019. On MPA Boundary outside of Urbanized Area. RC Crossing and Safety Improvements. Construction is				

38	SMTD	2-20-001; 2-21- 001;2-22-001; 2-23-001		Transit operations	A TM	PE OPERATING CAPITAL TOTAL	\$299,094 - \$299,094	\$603,750	\$80,250 - \$80,250	\$983,094 \$983,094	\$305,076 \$305,076	\$615,825 - \$615,825	\$80,250 - \$80,250	\$1,001,151	\$311,177 - \$311,177	\$628,142 \$628,142	\$80,250 - \$80,250	\$1,019,569 \$1,019,569	\$317,401 - \$317,401	\$640,704 \$640,704	\$80,250 - \$80,250	\$1,038,355 - \$1,038,355	Continued operations. Beyond 2020 estimated with a 2.0% increase in revenue	- - -	- - -		-
39	SMTD	2-16-003; 2-17- 003		3 Vehicles, 2 Super Medium Duty and 1 Medium Duty paratransit vehicles with lift and related bus equipment (backup camera, radio, surveillance camera, tablet, license and lettering) to maintain existing service	E	DE OPERATING CAPITAL CAPITAL TOTAL	cont	-	-	-	-	-	-	-	-	-	-	-	-	- - -	-	-	3 buses applied for and programmed in 2017 as part of 2017 CVP Program through IDOT for replacement	-	- - -	-	-
40	SMTD	2-17-004		Capital Equipment, radio and antenna replacement	P MT	PE OPERATING CAPITAL TOTAL	cont	-	-	-	- - -	-	- - -	-	-	- - -	-	-		- - -	-	-	\$18k programmed in 2017 TIP and cont. for 2018. An additonal \$7k programmed in 2019 TIP for a total of \$25K.		- - -	-	-
41	BTS	291-20-050; 291-21-050; 291-22-050; 291-23-050		Transit operations	A TM	PE OPERATING CAPITAL TOTAL	\$716,311 - \$716,311	\$574,515 - \$574,515	\$904,340 - \$904,340	\$2,195,166 - \$2,195,166	\$730,637 - \$730,637	\$586,005 - \$586,005	\$922,427 - \$922,427	-	\$745,250 - \$745,250	\$597,725 - \$597,725	-	\$2,283,851 - \$2,283,851	\$760,155 - \$760,155	\$609,680	\$959,693 - \$959,693	\$2,329,528 - \$2,329,528	Continued operations. Beyond 2020 estimated with a 2.0% increase in revenue		- - -	-	-
42	BTS	291-20-052; 291-21-051	WI-2019-001-00/WI-2019-006-00	Vehicles, full-size transit coaches	P TM	PE OPERATING CAPITAL TOTAL	\$413,310 \$413,310	-	\$103,328 \$103,328	\$516,638 \$516,638	\$329,498 \$329,498	-	- \$82,375 \$82,375	\$411,873 \$411,873	•	- - -	-	-	-	- - -	-	- - -	WisDOT FFY 2017 5339 Formula Capital Awards. 2021 coach may arrive in 2020. New coach received in 2019.		- - -	-	-
43	BTS	291-19-051	WI-2019-006-00	Operation facility new roof	P TM	PE OPERATING CAPITAL TOTAL	\$195,442 \$195,442	-	\$48,860 \$48,860	\$244,302 \$244,302	- - -	-	- - -	- - -	-	- - -	-	-	- - -	- - -	-	-	WisDOT FFY 2019 5339 Formula Capital Awards	-	- - -	-	- - -

TABLE 1A – 2020-2023 TRANSPORTATION IMPROVEMENT PROGRAM UNFUNDED & ILLUSTRATIVE PROJECTS

TABLE 1A	- 2020-202	3 TRANSP	ORTATION IMPROVEME	NT PROGRAM UNFUNDED & ILLU	JSTRA	TIVE P	ROJECTS		2	020			20	021			20)22			20	023+				2	024+	
QUICK REFERENCE NUMBER	SPONSORING AGENCY	TIP NUMBER	STATE ID NUMBER	PROJECT DESCRIPTION	PURPOSE	MODE FUND TYPE	COST TYPE	FED	STATE	LOCAL	TOTAL	FED	STATE	LOCAL	TOTAL	FED	STATE	LOCAL	TOTAL	FED	STATE	LOCAL	TOTAL	COMMENTS	FED	STATE	LOCAL	TOTAL
				Colley Road from Willowbrook to			PE	-	-	-	-		-	-	-	-	-	-	-	-	-	-	-		-	-	-	-
1 i	City of Beloit	ILLUS		Gateway reconstruct and Willowbrook Road from state line to Milwaukee Road	ͳ	8	ROW CON	-	-	-	-	12,160,731	-	\$4,250,000	\$16,410,731	-	-	-	-	-	-	-	-	City seeking BUILD Grant in 2019		-	-	-
				reconstruct	1		TOTAL	-	-	-	-	\$12,160,731	-		\$16,410,731	-	-	-	-	-	-	-	-		-	-	-	-
							PE	-	-	-	-	-	-	\$352,000	\$352,000	-	-	-	-	-	-	-	-	STBG-U priority following Park	-	-	-	-
2i	City of Beloit	ILLUS		Shopiere Road from Prairie to Cranston	ا ۱	DG G-0	ROW CON	-	-	-	-	-	-	-	-	-	-	-	-	-	-	-	-	Avenue in the Town of Beloit/Henry Avenue in City of	- \$1,900,495	-	\$475.124	\$2,375,619
21	City of Beloft	ILLUS		reconstruct	-	STB	TOTAL							\$352,000	\$352,000									Beloit, 100% local funding for	\$1,900,495		\$475,124	
								-	-	-		-	-			-	-	-	_	-	-	-	_	design	\$1,900,495		\$475,124	\$2,375,619
				Miles and Diles Dath from White		_ 4	PE	-	-	-	-	\$130,368	-	\$32,592	\$162,960	-	-	-	-	-	-	-	-	City was a selection discrete and a	-	-	-	-
3i	City of Beloit	ILLUS		Milwaukee Road Bike Path from White Avenue to Leeson Park Road.	ш	B&F	ROW CON	-	-	-	-	\$1,499,232	-	\$374,808	\$1,874,040	-	-	-	-	-	-	-	-	City may seek funding through WisDOT 2020-2024 TAP Cycle.	-	-	+ -	-
						S	TOTAL	-	-	-	-	\$1,629,600	-	\$407,400	\$2,037,000	-	-	-	-	-	-	-	-	,,,,,	-	-	-	-
				GTU D G f			PE	-	-	-	-	-	-	-	-	-	-	-	-	-	-	-	-	County to seek HSIP funds.	-	-	-	-
4i	Rock County	ILLUS		CTH-D Safety Improvements Creedy Road to Eau Claire Road	TSM	R HSIP	UTIL CON	-	-	-	-	\$255,500	-	\$28,400	\$283,900	-	-	-	-	-	-	-	-	Utility costs estimated	-	-	+ -	-
				Road to Lau Claire Road			TOTAL	-	-	-	-	\$255,500	-	\$28,400	\$283,900	-	-	-	-	-	-	-	-	additional \$40,000	-	-	-	-
							PE	-	-	-	-	-	-	-	-	-	-	-	-	-	-	-	-		-	-	-	-
5i	State of Illinois	ILLUS		Illinois 2 from state line south 1,600 feet +/- reconstruct	τ	윤률	ROW CON	\$2,557,500	-	-	\$2,557,50	0 -	-	-	-	-	-	-	-	-	-	-	-		-	-	-	-
	11111013						TOTAL	\$2,557,500	-	-	\$2,557,50		-	-	-	-	-	-	-	-	-	-	-		-			
	Town of			Bartells Drive from Inman to Huebbe			PE ROW	-	-	-	-	-	-	-	-	-	-	-	-	-	-	-	-		-	-	-	-
6i	Beloit	ILLUS		resurface	۵	2	CON	-	-	\$96,000	\$96,000		-			-	-				-				-	-		
				_	╁		TOTAL	-	-	\$96,000	\$96,000	-	-	-	-	-	-	-	-	-	-	-	-		-	-		
	Town of			Huebbe from Bartells to Prairie			PE ROW	-	-	-	-	-	-	-	-	-	-	-	-	-	-	-	-		-	-	+	-
7i	Beloit	ILLUS		resurface	"	~	CON	-	-	\$144,000	\$144,000		-	-	-	-	-	-	-	-	-	-	-		-	-		1 -
					+	<u>0</u>	TOTAL PE	-	-	\$144,000	\$144,000	-	-	+ :	-	-	-	-	-	-	-	-	-		-	-	+	-
						/533	ROW	-	-	-		-	-	-	-	-	-	-	-	-	-	-	-		-	-		-
8i	SMTD	ILLUS		Bus Pad and Shelter Stateline	ш	307, TBG	CON	\$20,000	-	\$5,000	\$25,000		-	-	-	-	-	-	-	-	-	-	-		-	<u> </u>	+	-
					Ш	5	TOTAL	\$20,000	-	\$5,000	\$25,000	-	-	-	-	-	-	-	-	-	-	-	-		-	-		-
							PE OPERATING	-	-	-	-	-	-	-	-	-	-	-	-	-		-	-	2021 - Building envelope (e.g.	-	 :	-	-
Qi	BTS	ILLUS		Transit garage facility maintenance	١٠١	₩39	CAPITAL	-	-	-	-	\$297,600	-	\$74,400	\$372,000	\$280,000	-	\$70,000	\$350,000	\$108,000	-	\$27,000	\$135,000	windows/doors), HVAC, bus wash controls. 2022 - Repave	-	-	-	-
51	ыз	ILLUS		Transit garage facility maintenance	1-1	23	TOTAL	_	_			\$297,600	_	\$74,400	\$372,000	\$280,000		\$70,000	\$350,000	\$108,000	_	\$27,000	\$135,000	parking lot. 2023 - Exterior	_			_
							IOIAL	-	-	_		\$237,000		\$74,400	3372,000	\$280,000		\$70,000	3330,000	\$108,000		327,000	3133,000	lighting and epoxy garage floor	=	_		
						. 6	PE	-	-	-	-	-	-	-	-	-	-	-	-	-	-	-	-		-	-	-	-
10i	BTS	ILLUS		Transit fueling system	읍	M1 533	OPERATING CAPITAL	\$62,400	-	\$15,600	\$78,000	\$80,000	-	\$20,000	\$100,000	-	-	-	-	-	-	-	-	1	-	-	+	+
							TOTAL	\$62,400	-	\$15,600	\$78,000		-	\$20,000		-	-	-	-	-	-	-	-		-	-		<u> </u>
						T 39	PE OPERATING	-	-	-	-	-	-	-	-	-	-	-	-	-	-	-	-	-	-	-	-	-
11i	BTS	ILLUS		3 Replacement coaches	&	₹3	CAPITAL	-	-			-	-	1		\$1,315,442		\$328,862	\$1,644,304						-			<u> </u>
					╀		TOTAL	-	-	-	-	-	-	-	-	\$1,315,442	-	\$328,862	\$1,644,304	-	-	-	-		-	-	+	+
40:	2.70					39	PE OPERATING	-	-	-	-	-	-	-	-	-	-	-	-	-	-	-	-	-	-	-	+ -	-
12i	BTS	ILLUS		New vehicle wash	□ □	23 ≥	CAPITAL	\$80,000	-	\$200,000	\$280,000		-	-	-	-	-	-	-	-	-	-	-	1	-	-	-	_
				+	╁┼	+	TOTAL PE	\$80,000	-	\$200,000	\$280,000		-	+ -	-	-	-	-	-	-	-	-	-		-	+ :	+	+
13i	BTS	ILLUS		Capital Equipment, general parts and	٦	ЛТ 339	OPERATING	-	-	-	-	-	-	-	-	-	-	-	-	-	-	-	-		-	-	<u> </u>	-
131	515	12203		equipment		5.5	CAPITAL TOTAL	\$19,000 \$19,000	-	\$5,000 \$5,000	\$24,000	\$19,000 \$19,000	-	\$5,000 \$5,000	\$24,000	-	-	-	-	-	-	-	-	1	-	 	+-	-
				1	t	+-	PE	-	-	-	-	-	-	-	-	-		-					-					-
14i	BTS	ILLUS		Office Equipment (major) and furniture	ے ا	MT	OPERATING CAPITAL	\$16,000	-	\$4,000	\$20,000	-	-	-	-	-	-	-	-	-	-	-	-	-	-	-		-
						. 5	TOTAL	\$16,000 \$16,000	-	\$4,000 \$4.000	\$20,000 \$20,000		-	+ -	<u> </u>	-	-	-	-	-	-	-	<u> </u>	1	-	 	+ -	+ -

TABLE 2 – CODES AND ACRONYMS FOR USE IN TABLE 1 AND 1A

	FUND TYPE	PROJECT MODES				
5307/5310/5339	Bus & Bus Facilities	B&P	Bike and Pedestrian improvements			
CMAQ	Congestion Mitigation & Air Quality Improvement	BR	Bridge improvements			
D	Special demonstration funds	MT	Projects for mass transportation			
EM	Enhanced Mobility of Seniors & Individuals with Disabilities	RD	Roads & highways for motoring traffic			
EN	Federal Enhancement Funds	RR	Improvements to RR crossings			
ER	Public Transportation Emergency Relief Program		PROJECT PURPOSES			
GRFG	State of Good Repair Formula Grants	E	System or service expansion			
HRT	Human Resources Training	EP	Expansion & preservation.			
HSIP	Highway Safety Improvement Program	Р	System or service preservation			
NHPP	National Highway Performance Program (NHPP)	S	A study or evaluation.			
RAF	Formula Grants for Rural Areas (5311)	TSM	Efficiency, effectiveness, or safety			
RDD Research, Development, Demonstration & Deployment Projects						
RHC	Railway-Highway Crossing Program		COST TYPE			
SF	Significant Freight Provisions	CON	Actual construction work			
SPR	State Planning & Research	O&M	Operate & maintain non-transit facilities			
SA	Safety Funds	PE	Planning and/or engineering aspects			
SS	Safe Routes to School Funding	ROW	Acquisition of land / ROW			
STBG-BR	Surface Transportation Block Grant - Bridge	OPERATIONS	Public transit operations			
STBG-U	Surface Transportation Block Grant - Urban	CAPITAL	Public transit capital equipment or facilities			
STBG-TA	Surface Transportation Block Grant - Transportation Alternatives	UTL	Major ancillary utility work			
STP-FLEX	Surface Transportation Program - Flexible Funding		OTHER			
BRGD	Bridge Funds	cont	Funding is continued from a previous year			
TP	Metro & Statewide & NonMetro Transportation Planning	ILLUS	Unfunded Illustrative Project			
UAF	Urbanized Area Formula Grants	TARP	Truck Access Route Program			
UAF	orbanized Area Formula Grants	TEA	Transportation Economic Assistance			

IMPLEMENTATION STATUS

TABLE 3 reports projects included in the previous TIP and TIP amendments that were completed in 2019. All other ongoing or deferred projects are included in TABLE 1, along with information and comments regarding the project's status including anticipated programmed year.

TABLE 3 – RECENTLY COMPLETED PROJECTS

SPONSORING AGENCY	TIP NUMBER	STATE ID NUMBER	PROJECT DESCRIPTION	STATUS
State of Illinois	IL-19-001	2-97460-1221	Highway Safety Improvement Program Various State Wide	Completed in 2019
State of Illinois	IL-19-003	0-01545-0000	R.R. Safety Improvement Program Various Projects District Wide	Completed in 2019
State of Wisconsin	291-14-04	5350-01-03/73	US-51 from Henry to WI-11 mill and overlay	Completed in 2019
State of Illinois	IL-18-003	0-01514-2003	IL-2 at SOO RR and Olde River Road in Rockton Bridge painting	Completed in 2019
SMTD	02-19-001		Operations	Completed in 2019, continuing in 2020
BTS	291-19-050		Operations	Completed in 2019, continuing in 2020
BTS	291-20-051	WI-2016-022- 00	Transit Coach	1 received in 2019
City of Beloit	291-16-001	5989-00-13/14	Prairie Avenue reconstruct Huebbe to Cranston	Completed in 2019

FINANCIAL PLAN

FISCAL CONSTRAINT ASSURANCE

Funding for transportation improvements is from a wide variety of sources. All projects with funding shown in the four years of this TIP (2020-2023), as detailed in TABLE 1 have been approved as funded projects. The Lead Agency for the project has reasonable assurances that this funding will be available in the amounts stated. Projects have been paired with funding sources(s) which have been identified and committed to that project through the capital improvements programming processes or a similar budgeting process of the particular agency or governmental unit responsible for the project. An inflation factor (currently 1.56%) is used to inflate costs in the out years of the TIP unless otherwise specified or explained. Currently 2.0% is used to inflate revenues.

Projects or project parts listed in the first year of the TIP (2020) have an even greater degree of funding assurance. Funding for these projects or parts has been "authorized or obligated." These projects or parts are either underway, are in the bidding process, or are about to be bid.

For Federally-funded projects, TABLE 4 summarizes the amounts of Federal funding "programmed" in this TIP and the amounts of Federal funding "known or reasonably expected to be available" for projects. The two sides of the table are supposed to be identical, thereby demonstrating that the TIP is "fiscally constrained." Transit funding is subject to further review by the funding providers.

TABLE 4 - FISCAL CONSTRAINT TABLE

TABLE 4 - FISCAL CONSTRAINT TABLE, 2020-2023 SLATS TIP														
AGENCY			REV	ENUES		EXPENDITURES								
	PROGRAM	2020	2021	2022	2023	TOTAL	PROGRAM	2020	2021	2022	2023	TOTAL		
FEDERAL HIGHWAY	STP-FLEX	214,400				214,400	STP-FLEX	214,400				214,400		
	STP/STBG/BR	1,729,864		5,647,516		7,377,380	STP/STBG/BR	1,729,864		5,647,516		7,377,380		
	STBG-U		384,346		1,900,497	2,284,843	STBG-U		384,346		1,900,497	2,284,843		
	STBG-TA	478,362				478,362	STBG-TA	478,362				478,362		
ADMINISTRATION	NHPP	12,080,000		5,600,000	14,120,000	31,800,000	NHPP	12,080,000		5,600,000	14,120,000	31,800,000		
	SA	4,579,000	279,579			4,858,579	SA	4,579,000	279,579			4,858,579		
	HSIP	5,162,437	1,774,000	4,144,000	1,444,000	12,524,437	HSIP	5,162,437	1,774,000	4,144,000	1,444,000	12,524,437		
FEDERAL TRANSIT	5307	1,015,405	1,035,713	1,056,427	1,077,556	4,185,101	5307	1,015,405	1,035,713	1,056,427	1,077,556	4,185,101		
ADMINISTRATION	5310					0	5310					0		
	5339	608,752	329,498			938,250	5339	608,752	329,498			938,250		
TOTAL						64,661,352						64,661,352		

Demonstrating fiscal constraint for Illustrative projects is not needed. Illustrative projects do not have approved funding and are not included in TABLE 4.

OPERATIONS AND MAINTENANCE

MPOs are required to include Operations and Maintenance (O&M) costs in the TIP. Federal regulation 23 CFR 450.326(j) states, "For purposes of transportation operations and maintenance, the financial plan shall contain system-level estimates of costs and revenue sources that are reasonably expected to be available to adequately operate and maintain Federal-aid highways (as defined by 23 U.S.C. 101(a)(6)) and public transportation (as defined by title 49 U.S.C. Chapter 53).

Table 5 below notes system-level estimates for each municipality within SLATS if available. These estimates were provided by each municipality based on local budgets and CIPs. Costs are not automatically inflated from year-to-year. Typically they are budgeted annually but are subject to change. Likewise, the estimates are municipality-wide meaning that 1) all roads including local streets are included and 2) some municipal boundaries extend beyond the SLATS AUA and/or MPA.

SLATS will continue to work with each municipality to determine more closely the O&M revenues and expenses federal-aid highways only in the future. However, SLATS also recognizes that while municipalities may plan for maintenance on a particular street or streets, priorities, needs and even budgets can change. As such, estimates determined at the time of TIP development for O&M on Federal-aid highways may not reflect what municipalities do or are able to do in reality.

Note that system-level public transportation related O&M revenues and expenses are not included in Table 5; rather (federal, state and local) revenues and expenses for each transit system for operations and capital are included in the main TIP table as fiscally constrained projects.

TABLE 5 – ANTICIPATED OPERATIONS AND MAINTENANCE EXPENSES BY LOCAL AGENCY

ANTICIP	ATED OPERAT	TIONS AND M	AINTENANCE	EXPENSES
LOCAL AGENCY	2020	2021	2022	2023
City of Beloit	\$1,500,000	\$1,500,000	\$1,500,000	\$1,500,000
City of South Beloit	\$336,000	\$336,000	\$336,000	\$336,000
Village of Rockton	\$136,000	\$136,000	\$136,000	\$136,000
Town of Beloit	\$90,000	\$100,000	\$100,000	\$100,000
Town of Turtle	\$150,000	\$150,000	\$150,000	\$150,000
TOTAL	\$2,212,000	\$2,222,000	\$2,222,000	\$2,224,023
Estimates prov	rided by municipali	ty and/or based on	local budgets/CIP.	

EXPEDITED PROJECT SELECTION PROCEDURES

The SLATS MPO, WisDOT, IDOT, BTS AND SMTD (public transit operators) hereby agree to the following procedures in advancing projects from the approved TIP for federal funding commitment:

- 1. The first year of the TIP constitutes an agreed-to list of projects for project selection purposes and no further project selection action is required by the MPO for WisDOT, IDOT or the transit operator(s) to proceed with federal funding commitment.
- 2. Projects from the second, third or fourth year of the TIP can be advanced by WisDOT, IDOT or the transit operator(s) for federal fund commitment without further project selection action by the MPO.
- 3. Concerning the federal funding sources identified for individual projects in the TIP, it is agreed that WisDOT and IDOT may unilaterally interchange eligible FHWA funding program sources without necessitating an amendment, subject to the project selection authority federal regulations and state local program procedures reserve for the States and the MPO, and subject to reconciliation under item 5.
- 4. WisDOT and IDOT can unilaterally interchange FTA Section 5309, Section 5339 and Section 5307 capital funds in urbanized areas between 50,000 and 200,000 population without necessitating a TIP amendment. FTA should be notified of any interchange of funds.

5. To maintain accountability and fiscal constraint as changes occur during implementation of the TIP, the MPO, WisDOT, IDOT and the transit operator(s) will monitor projects in the TIP and account for all significant changes in scheduled years and costs in a TIP amendment at the midpoint of the calendar year. (MPOs on a two year TIP update cycle must also commit to truing up the TIP by amendment at the end of the first year along with declaring the second year of the TIP to be the agreed to list of projects for the second year of operation).

ENVIROMENTAL JUSTICE

Effective transportation decision making depends upon understanding and properly addressing the unique needs of different socio-economic groups. To do so requires active public involvement in transportation planning and decision making processes. Moreover, the 1994 Executive Order 12898 that states, "Each federal agency shall make achieving environmental justice part of its mission by identifying and addressing, as appropriate, disproportionately high and adverse human health or environmental effects of its programs, policies, and activities on minority populations and low-income populations." In 1997, the U.S. Department of Transportation issued its DOT Order to Address Environmental Justice in Minority Populations and Low-Income Populations to summarize and expand upon the requirements of Executive Order 12898, followed by the FTA Circular (FTA C 4703.1) released in August of 2012 to provide FTA recipients further guidance in incorporating environmental justice principles into plans, projects and activities that receive funding from FTA.

As such, this TIP recognizes the following goals as part of its transportation project selection process:

- A. Minority and low-income populations should not be burdened with a disproportionate share of the adverse impacts originating from the transportation projects in this TIP.
- B. Minority and low-income populations should be allocated a fair share of transportation expenditures and services programmed in this TIP.
- C. In the process of developing this TIP, a concerted effort should be made to determine what populations are going to be affected by the projects in this TIP.
- D. SLATS should make a concerted effort to ensure the full and fair participation by all minority and low-income groups and affected communities in the transportation decision-making process.

MINORITY POPULATIONS

Demographic information for the SLATS MPA is detailed in TABLE 6 on the next page. Note in the table that overall throughout the MPA, Black or African American individuals comprise the largest minority race at just over 9%. That percentage jumps to nearly 15% in the City of Beloit, slightly higher than the overall U.S. non-Hispanic Black or African American population of about 12%. The next highest single minority race in the MPA is Asian, at 1.1% (slightly higher in South Beloit at 1.6%);

however individuals that are more than one race make up 2.4% of the population (slightly higher in Beloit at 3%). The majority of these individuals are White and African American.

Hispanic individuals of all races make up a significant portion of the population at 8,296 individuals or 12% of the MPA population overall, and just over 17% of the population of the City of Beloit, or 6,332 persons. The next highest population of Hispanic individuals resides in South Beloit at 608. Interestingly, the second and third highest percentages of Hispanic persons by population within the SLATS MPA behind the City of Beloit are Rockton Township at just over 10% and the Town of Rock at more than 8%. For comparison, Rockton Township (including incorporated areas) has an overall Hispanic population of about 6.8% and the Town of Rock has an overall Hispanic population of about 4.9%. Just over 90% Hispanic persons residing in The Town of Rock are within the SLATS MPA. Note that the Town of Rock makes up less than 3% of the SLATS population and is no longer a voting or non-voting member of SLATS. This may be an issue for the Policy Committee to consider in the future, particularly since providing meaningful access to programs and activities by LEP persons is paramount in the Language Assistance Plan, which is part of the SLATS Title VI Plan (available for review at the SLATS office and website). Local representation may be a key factor in achieving meaningful access.

TABLE 6 - SLATS MPA DEMOGRAPHIC PROFILE

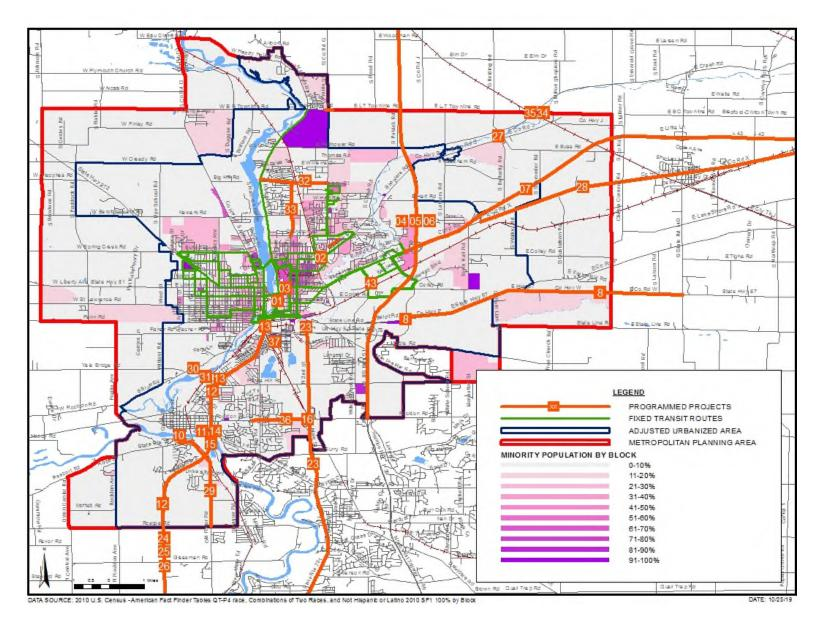
TABLE 6 - SLATS MPA DEMOGRAPHIC PROFILE																				
PLACE	TOTAL		TOTAL		HISPANIC POPULATION (FROM THE TOTAL - ALL							-HISPAI	NIC POPU	JLATIO	N BY RACE					
POPULATION BY PLACE	% BY PLACE	MINORITY POPULATION BY PLACE (INCLUDES HISPANIC POPULATION)	% BY PLACE	(FROM THE TOTAL - ALL		% BY PLACE	WHITE	PLACE	BLACK OR AFRICAN AMERICAN		AMERICAN INDIAN OR ALASKAN NATIVE		-		NATIVE HAWAIIAN OR PACIFIC ISLANDER	% BY PLACE	SOME OTHER RACE	-	TWO OR MORE RACES	% BY PLACE
CITY OF BELOIT	36,966	53.6%	13,481	36.5%	6,332	17.1%	23,485	63.5%	5,440	14.7%	114	0.3%	409	1.1%	9	0.0%	53	0.1%	1,124	3.0%
TOWN OF BELOIT	7,662	11.1%	1,174	15.3%	511	6.7%	6,488	84.7%	415	5.4%	20	0.3%	66	0.9%	2	0.0%	13	0.2%	147	1.9%
TOWN OF TURTLE	2,388	3.5%	161	6.7%	53	2.2%	2,227	93.3%	63	2.6%	3	0.1%	14	0.6%	0	0.0%	2	0.1%	26	1.1%
TOWN OF ROCK	1,712	2.5%	222	13.0%	143	8.4%	1,490	87.0%	49	2.9%	3	0.2%	7	0.4%	0	0.0%	3	0.2%	17	1.0%
CITY OF SOUTH BELOIT	7,785	11.3%	1,249	16.0%	608	7.8%	6,536	84.0%	310	4.0%	16	0.2%	128	1.6%	3	0.0%	4	0.1%	180	2.3%
VILLAGE OF ROCKTON	7,685	11.2%	584	7.6%	278	3.6%	7,101	92.4%	101	1.3%	9	0.1%	84	1.1%	1	0.0%	5	0.1%	106	1.4%
ROCKTON TOWNSHIP	3,181	4.6%	425	13.4%	321	10.1%	2,756	86.6%	70	2.2%	0	0.0%	7	0.2%	0	0.0%	0	0.0%	27	0.8%
VILLAGE OF ROSCOE	6	0.0%	0	0.0%	0	0.0%	6	100.0%	0	0.0%	0	0.0%	0	0.0%	0	0.0%	0	0.0%	0	0.0%
ROSCOE TOWNSHIP	1,522	2.2%	85	5.6%	50	3.3%	1,437	94.4%	5	0.3%	1	0.1%	16	1.1%	0	0.0%	0	0.0%	13	0.9%
TOTAL	68,907		17,381.00		8,296		51,526		6,453		166		731		15		80		1,640	
PERCENT OF TOTAL	100.0%	100.0%	25.2%		12.0%		74.8%		9.4%		0.2%		1.1%		0.0%		0.1%		2.4%	

Lastly, note that the overall minority population in the MPA (including Hispanic persons) is just over 25% or 1 in 4 individuals. Individually however, with the exception of the City of Beloit, the various municipalities are less than 25% with South Beloit being the second highest at 16%. The City of Beloit seems to mirror the national numbers with a Hispanic population of about 17% (versus 16% nationally) and an overall minority population including Hispanic persons at just over 36% (the same nationally). With more than 1 in 3 individuals in the City of Beloit being a minority (and 1 in 4 in the MPA), SLATS will continuously strive to consider and address the mobility needs of minorities, and

strive to ascertain, avoid or mitigate any disparate impacts of the transportation decisions made on minorities, and work to include minorities in those decision-making processes to further these goals.

MAP 2 on the next page shows the percent minority population by block within the SLATS MPA and AUA. For the purposes of this analysis, minority includes all individuals who identified themselves as a race other than white and/or Hispanic or Latino (of any race) (Data Source: U.S. Census - American Fact Finder Tables QT-P4 Race, Combinations of Two Races, and Not Hispanic or Latino:2010 SF1 100% by Block). The map also shows fixed route transit (BTS and BJE) as well as all programmed and illustrative projects by quick reference number in the TIP. Again, the Beloit Transit System (BTS) provides fixed route bus service throughout the core parts of the SLATS MPA north of the state line, readily serving and providing convenient access to minority populations.

MAP 2 - SLATS DEMOGRAPHICS AND 2020-2023 PROGRAMMED PROJECTS



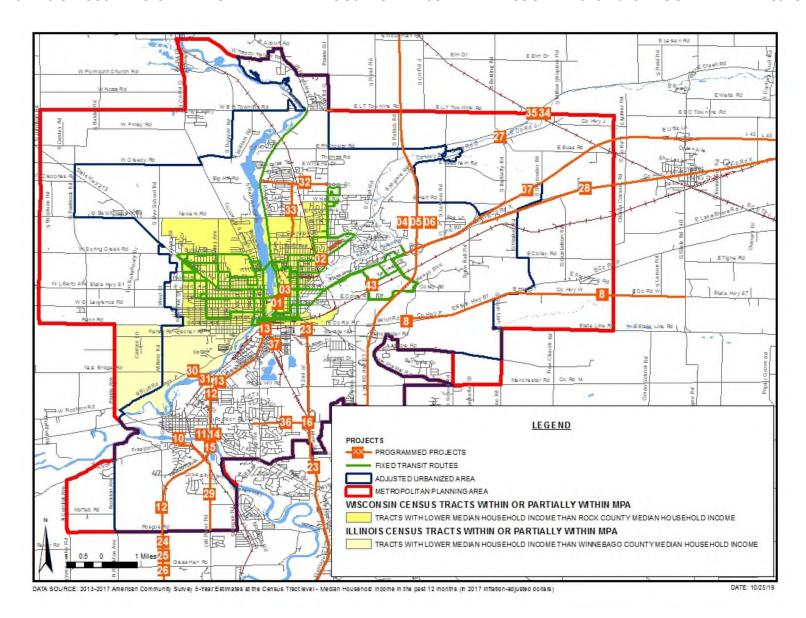
LOW INCOME HOUSEHOLDS

Data estimating the number of low-income households was obtained from the 2012-2016 American Community Survey 5-Year Estimates at the Census Tract level. Because Census Tract boundaries do not coincide with the MPA boundaries, we chose to examine Tracts that entirely contain or touch a portion of the MPA. Also, at the Census Tract level, we can make only generally observations regarding the location of households that are low-income. For our purposes, we determined the Median Household Income in the past 12 months (in 2017 inflation-adjusted dollars) from the ACS for Winnebago County in Illinois and Rock County in Wisconsin. Those income levels are \$51,110 +/-\$701 for Winnebago County and \$53,410 +/- \$1,255 for Rock County. We compared those levels to Median Household Income by Census Tract (within each County) and determined that the following Census Tracts have a median household income less than the County.

- Census Tract 40.03 in Winnebago County
- Census Tracts 15, 16, 17, 18, 20, 21, 23 and 25 in Rock County

Not surprisingly the Census tracts that encompass older, denser portions of the urban core in Beloit and west of the Rock River in South Beloit tend to be lower income when compared to the entire County (Rock on the Wisconsin side and Winnebago on the Illinois side). However, in a difference from recent SLATS TIPs, median household income for 2 additional Rock County Census tracts within the MPA on the east and northeast side of Beloit now have higher median household incomes compared to the median household income for the County. No additional tracts within the MPA have lower median household incomes. MAP 3 shows those Census Tracts in and around the SLATS MPA where the median household income is less than the county median household income.

MAP 3 – SLATS CENSUS TRACTS WITH LOWER MEDIAN HOUSEHOLD INCOME THAN COUNTY 2020-2023 PROGRAMMED PROJECTS



EFFORTS TOWARD PROJECT FAIRNESS

To minimize the negative impacts of transportation projects, planners and engineers should consider potential impacts throughout project planning and development, and involve the public early in the planning process to help identify potential negative impacts and alternatives or mitigation strategies. The goal is not just to move traffic efficiently and safely, but to do so without causing adverse effects. This is especially important in EJ neighborhoods. It is the common practice of SLATS to evaluate all projects programmed in the TIP from the standpoint of discrimination and to identify any disparate impacts on minority or low income (EJ) populations. SLATS will continue this approach and continually seek ways to improve this process and analysis. If projects result in a disparate impact on EJ populations, alternatives will be explored.

As a small MPO with limited resources, most state and federally funded projects have community significance as opposed to benefiting or negatively impacting one neighborhood or area over another. Federally funded road improvements throughout the MPO are generally major collector or arterial in function, or include other modes of transportation such as transit or bicycle and pedestrian facilities, and so the benefit and impacts are generally not localized, rather they are community-wide or regional. Residents and businesses along a particular project such as a road reconstruction project may have short-term inconvenience that requires active and appropriate mitigation and coordination, but the long term benefits typically outweigh the short-term inconvenience with improved safety, access, pavement conditions, traffic management, and potentially additional access modes (sidewalks, bicycle improvements, transit routes and stops), parking and additional amenities. Also, transportation improvements often bring new commerce and private investment to a neighborhood, and can provide better access that will benefit the neighborhood. As such, sometimes the long term benefits to an EJ population outweigh the short term costs, adding challenging dimension to performing an EJ analysis. Again, coordinating with the adjacent and directly affected residents and businesses ahead of construction in an effort to address and mitigate any concerns is vital, particularly if additional right-of-way is needed.

When transportation improvements are less regional and more localized, it is important that low income and minority neighborhoods are provided a fair proportion of beneficial transportation improvements as opposed to concentrating transportation improvements in non-EJ neighborhoods. A balanced transportation plan and improvement program strives to increase opportunities for safe and efficient travel in all parts of the community, regardless of race, ethnicity, or income levels, particularly with regard to alternative forms of transportation. If EJ populations lack access to an automobile, there is a greater need for public transit, sidewalks, bikeways and of course safe, pedestrian friendly streets and intersections.

To avoid undue adverse impacts on EJ populations the following factors are considered important:

A. It is a fair assumption that any project with an element of expansion is likely to have a greater effect on nearby residents or businesses than projects that are simple maintenance, pavement resurfacing, or even reconstruction. Extra care should be taken regarding environmental justice when planning, designing and constructing projects that involve roadway expansion and the taking of additional right-of-way (ROW).

- B. When planning and locating new roadways, planners and design engineers should consider the effect of bisecting minority or low-income neighborhoods. If a neighborhood is split by a new roadway, the cohesiveness and social support structure of the neighborhood may be degraded, especially for persons with low incomes, language difficulties, and special needs for family or community support.
- C. The effects of traffic noise, congestion and pollution should be considered for all projects.
- D. The effects of increased vehicular traffic or increase vehicle speed should be considered, especially where large numbers of children or elderly persons are present. For pedestrians, especially the young and old, widened roadways and larger curb radii can be more dangerous to cross. It is important for roadways to be and remain bicycle and pedestrian-friendly, especially in areas with higher numbers of pedestrians and populations less reliant on automobile use to meet their everyday transportation needs.
- E. In areas with transit-dependent populations, new roadways or improvements should be transit-friendly along existing or potential transit routes. For example, bus turnouts on heavily traveled roads should be added to improve safety for both the motoring and transit public. Sufficient ROW for bus stop shelters is also important, especially during inclement weather.
- F. Consider the effects on EJ populations and neighborhoods of connecting two previously unconnected roadways (e.g. cut-thru traffic, higher traffic volume and speed and congestion).
- G. Sometimes adverse impacts cannot be avoided and projects must proceed for the overall benefit of the greater community. In these cases, every effort should be made to identify, minimize and mitigate the impacts, including if circumstances preclude the affected person from finding suitable, affordable and comparable housing.

TRANSPORTATION NEEDS OF EJ POPULATIONS

The communities within SLATS provide a relatively high level of public transit service throughout the MPA as well as links to the Janesville area to the north, and the Machesney Park and the Rockford area to the south. On the Wisconsin side, the Beloit Transit System (BTS) provides fixed route bus service throughout the core parts of the SLATS MPA north of the state line, readily serving and providing convenient access to minority populations. BTS also subcontracts with Rock County Specialized Transportation (RCST) to provide paratransit services for eligible persons with special mobility limitations who are unable to use the fixed route services. RCST will transport clients anywhere throughout Rock County, WI. BTS also cooperates with the Janesville Mass Transit System to provide a valuable link between the two communities. The Beloit/Janesville Express buses provide daily trips between Janesville and Beloit with stops along key points in between.

On the Illinois side, Stateline Mass Transit District (SMTD) provides demand-response, curb-to-curb public transit service to all persons residing within the municipalities of Rockton, Roscoe, South

Beloit, Rockton Township and Roscoe Township. SMTD does not provide fixed-route bus services at this time. SMTD service is not limited to medical trips but qualifying medical trips can be made to and from medical facilities outside the normal SMTD service area. Although SMTD will accommodate any trip purpose or traveler within the Service Area, in most years the vast majority of all trips were to seniors and persons with disabilities. SMTD interconnects with the services offered by the Beloit Transit System and the Janesville Transit System (through the Beloit Janesville Express Bus) to the north and with the services offered by the Rockford Mass Transit District to the south. The above mass transit services have been an integral participant in the SLATS planning process for years.

SLATS also plans for the mobility needs of all residents, with potentially greater impact for minority and low-income populations, through the emphasis placed on bicycle and pedestrian systems. The SLATS Long-Range Transportation Plan has contained an extensive bike and pedestrian element for more than a decade, and was created with input gathered at numerous public meetings from potential users of the bicycle and pedestrian systems. Although there is a sizable contingent of bicycle users from middle and upper income groups, and although investing in bicycling has a number of community-wide benefits, bicycle users that lack access to an automobile, may rely more heavily on bicycle and pedestrian facilities to meet their daily transportation needs (trips to work, school, health care shopping and such). This TIP contains significant bicycle and/or pedestrian facility improvements.

EFFORTS TO EVALUATE THE IMPACTS OF PROJECTS

Regarding funding for projects contained in the TIP, it is worth noting that small MPOs with limited and/or State directed funds rely on the State(s) to help ensure non-discrimination and evaluate the impacts of projects on EJ populations, at least with major roadway projects where little Federal or State funding is determined locally. To illustrate:

- 54.2% of new Federal funds for all projects in SLATS are designated for roadway and bridge projects, with an additional 34.7% for safety projects (district wide). The vast majority of these projects are determined more at a State level as opposed to the MPO or local level, and although they are regionally significant and important, make up the vast majority of all the federally funded projects. Note that these percentages are based on federal funding programmed in the 2020-2023 TIP and does not include federal funding programmed prior to 2020 for projects that may still be continued in the current TIP.
- New (2020 and later) State and Federal bike and pedestrian facility funding in SLATS is about 1.0% percent (not including facilities that may be associated with a roadway project or previously awarded), a transportation mode that can greatly benefit those that lack access to an automobile as well as provide many more benefits to communities (improve health, safety, quality of life, minimize automobile trips, reduce infrastructure costs, reduce congestion, combat sprawl, reduce emissions and so on). Furthermore, the benefit(s) to those who rely on bicycle or pedestrian facilities as a primary means of transportation to school, work, shopping or health care for instance (particularly if auto or other means is not readily available), also extends to the entire community. Again this percentage is based on

federal funding programmed in the 2020-2023 TIP and does not include federal funding programmed prior to 2020 for projects that may still be continued in the current TIP. That said, federal bicycle and pedestrian funding in SLATS is minimal, particularly compared to roadways.

Transit funding in SLATS makes up about 10.2% of the total Federal funding. Like bicycle and pedestrian facilities, transit is a transportation mode that can greatly benefit those that lack access to an automobile as well as provide many more benefits to communities. Similarly to bicycle and pedestrian facilities, the benefit(s) to those who rely on public transit as a primary means of transportation to school, work, shopping or health care for instance (particularly if auto or other means is not readily available), also extends to the entire community. Transit spending is higher than bicycle and pedestrian facility spending, but still a relatively low percentage of the total State and Federal funding programmed for SLATS. Maintaining current service levels with available funding is difficult, but even so, Beloit Transit and SMTD continually look for ways to expand and improve service. For instance, additional routes (including establishing fixed or deviated fixed-route service for SMTD, which is currently demand response), additional stops, additional hours of service, weekend hours and evening hours are being explored to serve more people and further meet existing and new customers' needs. However, if State or Federal funding for transit is cut or even remains level, local funding would need to increase to maintain current levels of service. The likelihood of the City of Beloit or SMTD being able to do so is low, and service would likely suffer as a result. Again, although it is a small percentage of total transportation funding, transit planning and funding is greatly tied to EJ populations and Title VI, perhaps more than roadway projects. This is why (as mentioned above) the mobility needs of minority populations are focused largely on transit planning and service (as well as bicycle and pedestrian) which are critical to populations lacking access to an automobile.

CONCLUSIONS

Overall there is no evidence of discrimination or disparate impacts on EJ populations in the SLATS MPA. Roadway projects programmed are dispersed and generally serve the entire community including EJ populations. This dispersion of projects indicates that no single area or population group is receiving the benefits of or the adverse effects of roadway improvements. An exception is the work related to the Interstate 39/90 expansion. These projects (particularly the Interstate expansion) are of regional significance that cannot be compared to the others and must be evaluated by the State of Wisconsin..

Fixed-route transit services are somewhat concentrated in the denser urban areas of Beloit and effectively serve minority and low-income areas. Census Tracts with the highest number of low-income households also have excellent public transit service. Additionally, paratransit or demand-response services are available in the MPA.

Lastly, while there are certainly areas within the MPA that have larger EJ populations, it is worth noting a significant degree of racial and ethnic integration existing in the MPA. While many minorities are located in the older, more densely populated parts of the MPA, a large number of non-minority persons also reside in these areas. This does not preclude the potential of having a

disparate impact on EJ populations and need for an EJ analysis, only that such impact would likely affect a significant number of non-EJ populations as well, reinforcing the idea that such impacts are not intended or discriminatory.

CERTIFICATION

In accordance with 23 CFR 450.334(a) SLATS hereby certifies that the metropolitan transportation planning process is addressing major issues facing the metropolitan planning area and is being conducted in accordance with all applicable requirements of:

§ 450.336 Self-certifications and Federal certifications.

- (a) For all MPAs, concurrent with the submittal of the entire proposed TIP to the FHWA and the FTA as part of the STIP approval, the State and the MPO shall certify at least every 4 years that the metropolitan transportation planning process is being carried out in accordance with all applicable requirements including:
 - (1) 23 U.S.C. 134, 49 U.S.C. 5303, and this subpart;
 - (2) In nonattainment and maintenance areas, sections 174 and 176(c) and (d) of the Clean Air Act, as amended (42 U.S.C. 7504, 7506(c) and (d)) and 40 CFR part 93;
 - (3) Title VI of the Civil Rights Act of 1964, as amended (42 U.S.C. 2000d-1) and 49 CFR part 21;
 - (4) <u>49 U.S.C. 5332</u>, prohibiting discrimination on the basis of race, color, creed, national origin, sex, or age in employment or business opportunity;
 - (5) Section 1101(b) of the FAST Act (<u>Pub. L. 114-357</u>) and <u>49 CFR part 26</u> regarding the involvement of disadvantaged business enterprises in DOT funded projects;
 - (6) <u>23 CFR part 230</u>, regarding the implementation of an equal employment opportunity program on Federal and Federal-aid highway construction contracts;
 - (7) The provisions of the Americans with Disabilities Act of 1990 (42 U.S.C. 12101 et seq.) and 49 CFR parts 27, 37, and 38;
 - (8) The Older Americans Act, as amended (42 U.S.C. 6101), prohibiting discrimination on the basis of age in programs or activities receiving Federal financial assistance;
 - (9) Section 324 of title 23 U.S.C. regarding the prohibition of discrimination based on gender; and
 - (10) Section 504 of the Rehabilitation Act of 1973 (29 U.S.C. 794) and 49 CFR part 27 regarding discrimination against individuals with disabilities.

Furthermore, the MPO certifies the TIP contains only projects consistent with the Long-Range Transportation Plan for the urbanized area(s).